CERTIFIED COPY BRAZORIA COUNTY COMMISSIONERS' COURT

ORDER NO. V.A.10.e.

RE: SUBMISSION OF PROJECTS TO THE HGAC TIP CALL FOR PROJECTS

Approve the submission of the following six projects to HGAC for funding in the Transportation Improvement Plan (TIP). The projects are as follows:

- CR 101 Widening From FM 1128 to CR 90
- SH 288 Overpass @ FM 518
- CR 58 Widening From CR 48 to Savannah Development
- CR 59 Widening From Kirby to CR 48
- SH 288 Truck Weigh Station
- CR 288 Improvements From Angleton CL to Lake Jackson CL

Further, authorize the County Judge to sign the application and any related documents for their submission to the TIP.

Further, that a certified copy of this order be furnished to the County Engineer for distribution to all parties involved.

Motion to Approve by Commissioner Payne, seconded by Commissioner Sebesta that the above action be taken by the Court.

Passed: 5-0

Aye: Judge King, Commissioner Payne, Commissioner Sebesta, Commissioner Adams, Commissioner Stanley

Nay: (None)

STATE OF TEXAS §

COUNTY OF BRAZORIA §

I, Joyce Hudman, Clerk County Court and Ex-Officio Clerk of the Commissioners' Court of Brazoria County, Texas, do hereby certify that the foregoing is a true and correct copy of that certain:

ORDER NO. V.A.10.e.

RE: SUBMISSION OF PROJECTS TO THE HGAC TIP CALL FOR PROJECTS

as passed by the Commissioners' Court on the 23rd day of DECEMBER, A.D., 2014, SPECIAL Term of Commissioners' Court and as the same appear(s) in the Commissioners' Court Records of Brazoria County, Texas.

GIVEN UNDER MY HAND AND SEAL OF OFFICE, this the 23rd DAY OF DECEMBER, A. D., 2014.

JOYCE HUDMAN, Clerk County Court and Ex-Officio Member of the Commissioners Court of Brazoria County, Texas

By:

I. Briones, Deputy

RESOLUTION NO. R2014-154

A Resolution of the City Council of the City of Pearland, Texas, supporting Brazoria County's applications to the Houston-Galveston Area Council for inclusion in the 2015-2018 Transportation Improvement Plan.

BE IT RESOLVED BY THE CITY COUNCIL OF THE CITY OF PEARLAND, TEXAS:

<u>Section 1</u>. That the City Council hereby supports Brazoria County's applications to the Houston-Galveston Area Council for inclusion in the 2015-2018 Transportation Improvement Plan.

PASSED, APPROVED and ADOPTED this the 8th day of December, A.D., 2014.

TOM REID MAYOR

To the state of th

ATTEST:

CITY SECRETARY

APPROVED AS TO FORM:

DARRIN M. COKER CITY ATTORNEY

AGENDA REQUEST BUSINESS OF THE CITY COUNCIL CITY OF PEARLAND, TEXAS

AGENDA OF: Dec. 15, 2014	ITEM NO.:
AGENDA OF. Dec. 15, 2014	I EW NO
DATE SUBMITTED: Nov. 19, 2014	DEPT. OF ORIGIN: Projects
PREPARED BY: S Jones	PRESENTOR: Trent Epperson
REVIEWED BY: Trent Epperson	REVIEW DATE: December 2, 2014
SUBJECT: Resolution No. R2014-154 - A Resolution of the City Council of the City of Pearland, Texas, supporting Brazoria County's applications to the Houston-Galveston Area Council for inclusion in the 2015-2018 Transportation Improvement Plan.	
EXHIBITS: R2014-154; Exhibit A – Project Maps	
FUNDING: Grant Bonds To Be Sold Bonds-	□Developer/Other □Cash Sold □L/P – Sold □L/P – To Be Sold
EXPENDITURE REQUIRED: N/A AMOUNT AVAILABLE: ACCOUNT NO.: ADDITIONAL APPROPRIATION REQUIR ACCOUNT NO.: N/A PROJECT NO.: N/A	AMOUNT BUDGETED: N/A PROJECT NO.: N/A RED:
To be completed by Department: Finance X Legal	Ordinance X Resolution

RECOMMENDED ACTION

Consideration and approval of a resolution providing for the City Council's support for Brazoria County's application for TIP funding of certain projects as identified below.

EXECUTIVE SUMMARY

BACKGROUND

Brazoria County Staff is preparing submittals to the Houston-Galveston Area Council (H-GAC) for the 2015-2018 Transportation Improvement Program (TIP) "Call for Projects". The TIP process will select transportation projects that will receive up to 80% federal or state funding. The application process places a premium on inter-agency cooperation and support for projects seeking federal and state funding.

Brazoria County is planning to submit TIP applications and providing the matching funds for the following projects:

- 1. Reconstruction of the **SH288/FM518 Overpass** (20% matching funds to be provided by TxDOT)
- 2. Expansion of **Bailey Road** from FM1128 to CR90
- 3. Expansion of CR 59 from Kirby to CR48
- 4. Expansion of **CR 58** from CR 48 to Savanah Parkway

All of these County sponsored projects directly or indirectly benefit the citizens of Pearland and residents in the City's ETJ. For that reason, Staff requests that Council consider a Resolution supporting this list of projects for the County for use in their TIP application.

A forthcoming Agenda Request will address the projects that the City will sponsor in the TIP "Call for Projects".

SCHEDULE

The submittal date in the 2105-2019 TIP Call for Projects has been delayed until January 12, 2015. The Transportation Policy Council approval of projects has also been delayed to May 2015.

POLICY/GOAL CONSIDERATION

Leveraging local funds with state and federal funds to fund needed capital improvements.

RESOLUTION NO. R2014-154

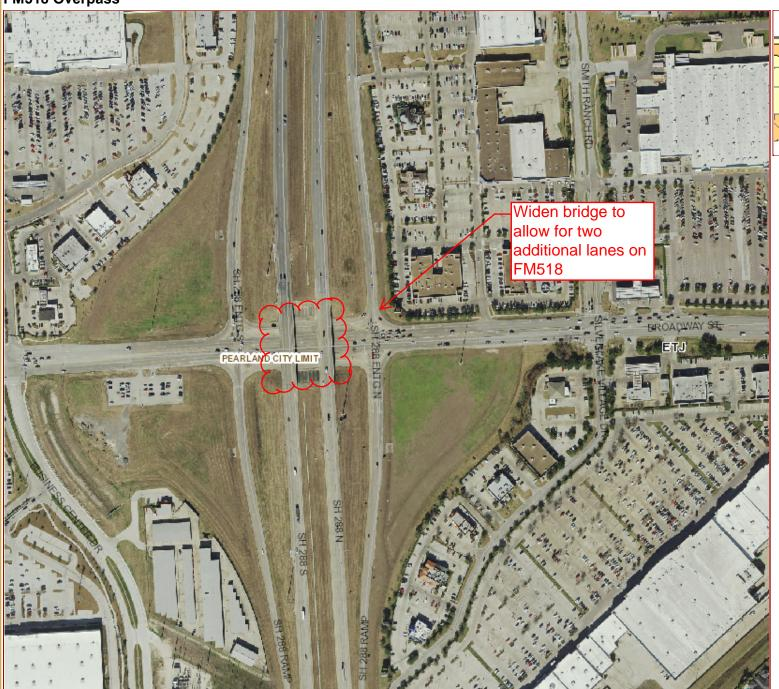
A Resolution of the City Council of the City of Pearland, Texas, supporting Brazoria County's applications to the Houston-Galveston Area Council for inclusion in the 2015-2018 Transportation Improvement Plan.

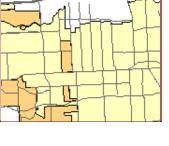
BE IT RESOLVED BY THE CITY COUNCIL OF THE CITY OF PEARLAND, TEXAS:

Section 1. That the City Council hereby supports Brazoria County's applications to
he Houston-Galveston Area Council for inclusion in the 2015-2018 Transportation
mprovement Plan.
PASSED, APPROVED and ADOPTED this the day of,
A.D., 2014.
TOM REID MAYOR
ATTEST:
YOUNG LORFING, TRMC CITY SECRETARY
APPROVED AS TO FORM:
DARRIN M. COKER CITY ATTORNEY

EXHIBIT A

FM518 Overpass





FM518 Overpass

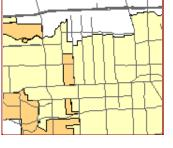


This product is for informational purposes and may not have been prepared for or be suitable for legal, engineering, or surveying purposes. It does not represent an on-the-ground survey and represents only the approximate relative location of property boundaries.

Scale 1:4,015 1 in = 335 ft November 20, 2014



CR58: CR48 to Savanah Terminates at divided cross section D CITY LIMIT CROIX RD Begins at Taper PALM DESERT DR



CR58: CR48 to Savanah



This product is for informational purposes and may not have been prepared for or be suitable for legal, engineering, or surveying purposes. It does not represent an on-the-ground survey and represents only the approximate relative location of property boundaries.

Scale 1:7,735 1 in = 645 ft November 20, 2014



