City of Pearland Documents of Public Support

- 1. City of Pearland Resolution
- 2. Brazoria County Resolution
- 3. Baytran
- 4. Greater 288 Partnership



City of Pearland

3519 Liberty Drive Pearland, Texas 77581 Tel: 281.652.1600 pearlandtx.gov

January 12, 2015

Mr. Alan Clark MPO Director Houston-Galveston Area Council P.O. Box 22777 3555 Timmons Houston, Texas 77227-2777

RE: 2015-2018 Transportation Improvement Program Call for Projects

Dear Mr. Clark,

I am delighted to formally announce my support for the City of Pearland's submissions for the 2015-2018 Call for Projects conducted by H-GAC's Transportation Improvement Program. City staff has carefully evaluated and assessed the City's transportation needs and have developed submittals consisting of the most significant thoroughfare projects to be completed in the upcoming years.

At this time, the City of Pearland is pleased to submit for HGAC's consideration, the following 2015-2018 TIP candidate projects:

- Mykawa Road Expansion
- CR 403Expansion
- SH 288 Frontage Road
- Safe Routes to School
- Clear Creek Trail

If you have any questions or comments regarding the City's submissions, please contact Trent Epperson, Assistant City Manager at tepperson@pearlandtx.gov or 281-652-1657.

Sincerely,

Mayor Tom Reid

RESOLUTION NO. R2014-153

A Resolution of the City Council of the City of Pearland, Texas, authorizing the City Manager or his designee to submit five project applications to the Houston-Galveston Area Council for inclusion in the 2015-2018 Transportation Improvement Plan, and allocating matching funds for the construction of each project.

BE IT RESOLVED BY THE CITY COUNCIL OF THE CITY OF PEARLAND, TEXAS:

<u>Section 1</u>. That the City Manager or his designee is hereby authorized to submit five project applications, described in Exhibit "A" attached hereto, to the Houston-Galveston Area Council for inclusion in the 2015-2018 Transportation Improvement Plan.

Section 2. That the City's proposed share of the local match for each project is described in Exhibit "A".

PASSED, APPROVED and ADOPTED this the 15th day of December, A.D.,

2014.

TOM REIL MAYOR

E Sammuniti

ATTEST:

ØUNG LORFING, TRM

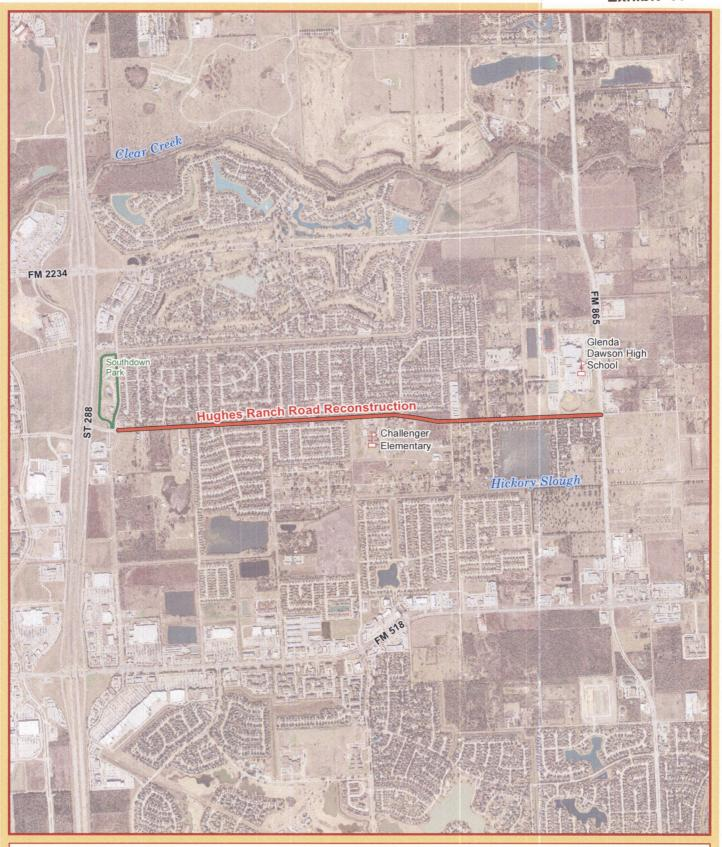
FINY SECRETARY

APPROVED AS TO FORM:

DARRIN M. COKER CITY ATTORNEY

Exhibit A

Project Name	Limits	Funding Year	Total Project Cost	City Contribution	TxDOT Contribution
CR 403 Expansion	CR94 to Cullen	2016	\$25,329,387	\$5,065,877	\$20,263,510
Mykawa Road	Clear Creek to Broadway	2017	\$31,695,370	\$6,339,074	\$25,356,296
Safe Routes to	Jr. High South	2016	\$581,007	\$116,201	\$464,806
School	Cockrell Elementary		\$ 500,004	\$100,001	\$ 400,003
	Carleston Elementary		\$ <u>1,298,411</u>	\$ <u>259,682</u>	\$ <u>1,038,729</u>
	Totals		\$2,379,422	\$ 475,884	\$1,903,538
Clear Creek Trail	North of Riverstone to U of H Campus	2017	\$6,246,888	\$1,249,378	\$4,997,510
SH288 NB Feeder	FM518 to CR59	2017	\$10,922,101	\$2,184,420	\$8,737,681
Total			\$76,573,168	\$15,314,634	\$61,258,534

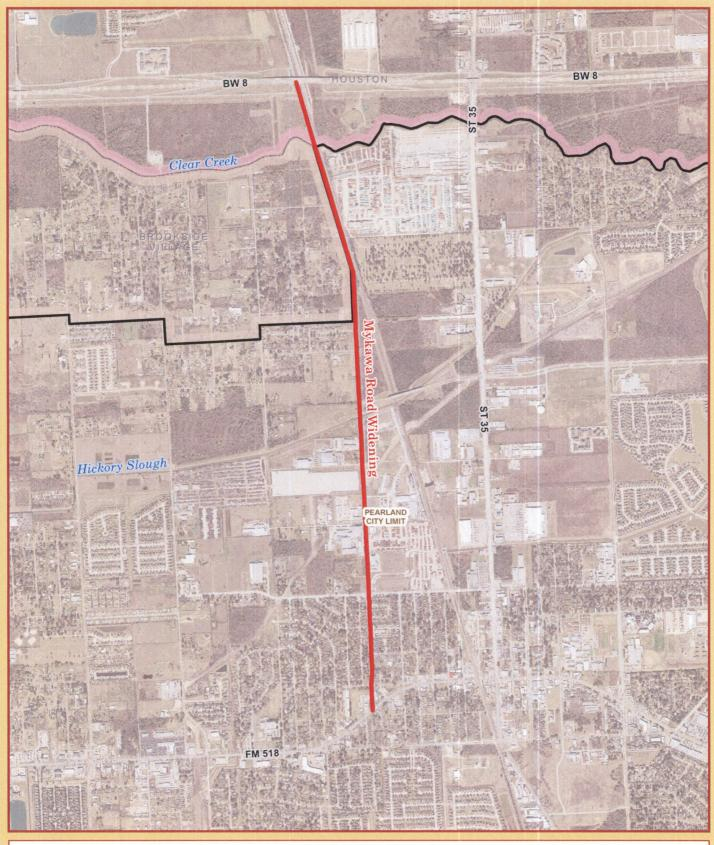


PEARLAND TIP SUBMITTAL Hughes Ranch Road (Formerly CR 403)



1 inch = 2,000 feet

OCT 2014 GIS DEPARTMENT This product is for informational purposes and may not have been prepared for or be suitable for legal, engineering, or surveying purposes. It does not represent an on-theground survey and represents only the approximate relative location of property boundaries.



PEARLAND TIP SUBMITTAL Mykawa Road Widening



1 inch = 2,000 feet

OCT 2014 GIS DEPARTMENT This product is for informational purposes and may not have been prepared for or be suitable for legal, engineering, or surveying purposes. It does not represent an on-the-ground survey and represents only the approximate relative location of property boundaries.



PEARLAND TIP SUBMITTAL SH 288 Northbound Frontage Road



1 inch = 1,000 feet

OCT 2014 GIS DEPARTMENT This product is for informational purposes and may not have been prepared for or be suitable for legal, engineering, or surveying purposes. It does not represent an on-theground survey and represents only the approximate relative location of property boundaries.

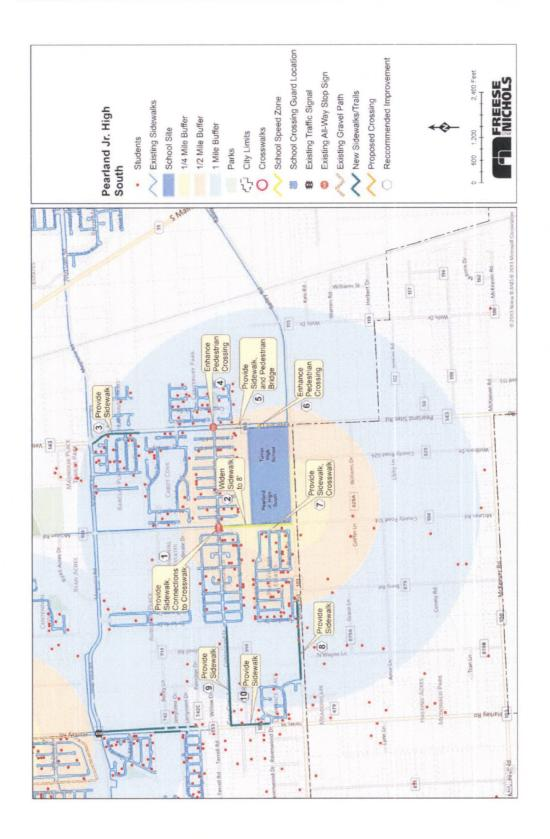


Figure 8B. Pearland JH South Proposed SRTS Enhancements

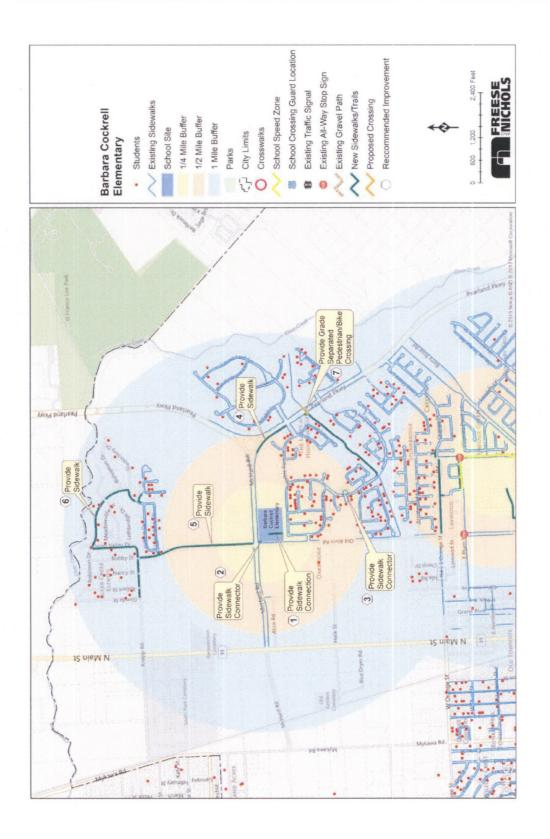


Figure 4B. Cockrell Elementary Proposed SRTS Enhancements

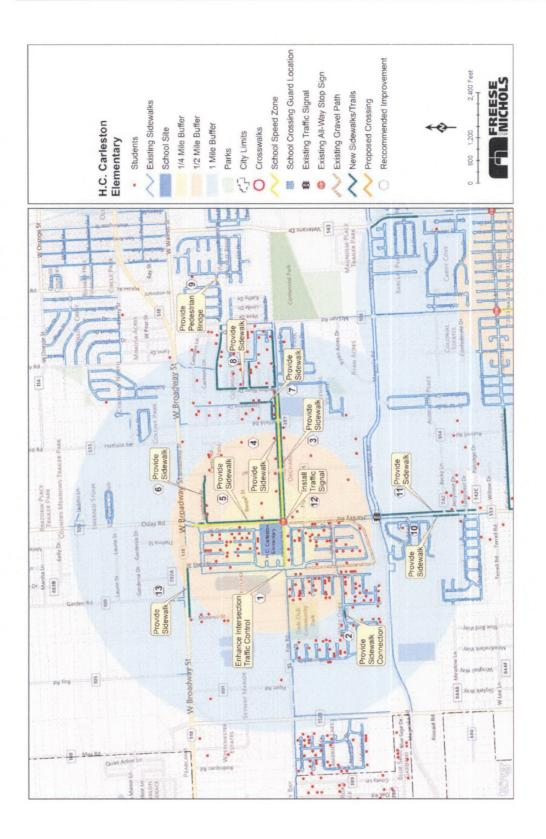


Figure 2B. Carleson Elementary Proposed SRTS Enhancements

SAFE ROUTES TO SCHOOL SELECTION PROCESS

- 1. Freese and Nichols Engineering submitted a Safe Routes to School (SRTS) Plan report, identifying seven (7) schools within the Pearland and Alvin school districts that it recommended for the SRTS program.
- 2. City of Pearland Projects staff made site visits and created aerial maps in GIS of all identified locations.
- 3. Areas of pavement to be installed or replaced were measured, and the location of bridges and ADA ramps to be installed was determined based on GIS data.
- 4. The number of trees and driveways to be removed and replaced were counted based on GIS data.
- 5. The number of traffic signals, flashers, signs, crosswalks, and traffic warrant studies was identified based on the recommendations.
- 6. Unit costs were applied to all items using City of Pearland standard specifications and details; an average of TxDOT's 12-month average costs, Public Works' paving contract, BNI Costbook, and Capital Projects engineer's estimates; information from the Assistant Director of Projects, ROW Manager, City Engineer, and Traffic Manager.
- 7. Based on the units of work identified, a raw cost was assigned to each improvement. An additional 45% was added for easement acquisition and drainage construction (if either condition existed), 5% of raw cost plus easement and drainage cost for CMT, and 15% of the total for design.
- 8. The top five (5) improvements for each school recommended in Freese and Nichols' report were then selected for further prioritization.
- 9. The number of single-family households within a two-mile radius of each school was identified in GIS, with the number of units in multi-family complexes identified by direct phone contact with the complex management.
- 10. Crash data for the past three (3) years was obtained from the City of Pearland Police Dept. Dispatch OSSI.
- 11. Street categorization and speed limit was obtained from the City of Pearland Thoroughfare Plan. For improvements within school zones, the school zone speed limit was used.
- 12. The traffic count per street segment was obtained from a 2010 Daily Model Volumes study by CDM Smith for the Engineering Dept.
- 13. All data was compiled in a spreadsheet matrix and ratings of 1-5 were assigned to each category. The ratings were weighted so that safety factors (street category, traffic level, speed limit, crash data) comprised 50% and were inversely proportional to cost factors (cost per household, drainage, ROW/easement acquisition) which comprised the other 50%.
- 14. Average Cost Per Household By School and Average Weighted Score By School were calculated, and the three (3) schools with the highest average weighted scores were selected.
- 15. Challenger was not selected because the majority of improvements will be done as part of another project.

												S	RT	SP	rio	ritiz	SRTS Prioritization	uo																			
														Jul	June 2014	201	4																				
				Carleston	ston				Chal	Challenger	3r			Co	Cockrell				На	Harris				Lav	Lawhon			-	earla	Pearland JHS	HS			٨	York		
	Weighting	Carleston 1	Carleston 2	Carleston 3	Carleston 4		Carleston 5	Challenger 1	Challenger 2	Challenger 3	Challenger 4	Challenger 5	Cockrell 1	Cockrell 2	Cockrell 3*	Cockrell 4	Cockrell 5	t einsH	S sinsH	£ sineH	4 sinsH	d sins 5	t nodwed	Z nońwa.	Lawhon 3	p nortwe√	g nodwed	PJHS 1	PJHS 2	F SHL9	p SHL9	PJHS 5	York 1	York 2	York 3	York 4**	York 5**
Safety Factors																																					
Street Level (Thoroughfare Plan)	0.25	5 3.00	00 1.00	3.00	3.00	00 4.00		4.00 4	4.00 4	4.00 4	4.00 4	4.00	1.00 5	5.00 0	0.00	5.00 3	3.00 2	2.00 1.	1.00 2.	2.00 2.	2.00 1.	1.00 3	3.00 0	0.00	3.00 1	1.00 1.	1.00	2.00 3	3.00 4	4.00 4	4.00 4	4.00	5.00 €	5.00 1	1.00	0.00	0.00
Traffic Level (Engineering Study Data)	0.25	5 4.00	00 1.00	3.00	00 2.00	2.00		4.00 4	4.00 4.	4.00 4	4.00 4	4.00	1.00	4.00 0	00.00	5.00 3	3.00	.00	1.00 1.	.00	.00	1.00 2	2.00 2	2.00 1.	1.00.1	1.00 1.	00.	1.00	2.00 4	4.00 4	4.00	3.00	2.00 2	2.00 1	00.1	0.00	0.00
Speed Limit	0.25	5 3.00	00 2.00	3.00	3.00	3.00		1.00 1.	.00	1 00.	1 00.	00.	1.00 1	0 00.	00.00	5.00 3	3.00 1	.00	1.00 3.	3.00 3.	3.00 1.	1,00 4	4.00 2	2.00 4.	4.00 1	1.00 1.	1.00 2	2.00 1	1.00 4	4.00 4	4.00	00.1	2.00 2	2.00 1	1.00	0.00	00.00
Crash Data (Reported for 3-Yr. Period)	0.25	5 2.00	1.00	00 2:00	00 2.00	00 4.00	-	.00	.00	1 00.	1 00.	00.	1.00	000.	0.00	2.00 2	2.00 1	1.00 2.	2.00 5.	5.00 1.	1.00 1.	1.00 1.	1 00.	1.00 1.	1 00.	1.00 1.	1.00 1	.00	4.00 4	4.00 2	2.00	00.1	3.00	3.00 1	1.00	0.00	00.00
	Subtotals	3.00	1.25	3.50	3.25	25 3.25		2.50 2.	20	2.50 2	2.50 2.	20	1.00 2	2.75 0	0.00	4.25 2	2.75 1.	1.25 1.	1.25 2.	2.75 1.	1.75 1.	1.00 2.	90	1.25 2.	2.25	1.00 1.	1.00 1	.50 2	2.50 4	4.00	3.50 2	2.25	3.00	3.00	1.00	0.00	00.00
Cost Factors																																					
Drainage Construction	0.33	3 5.00	00 2.00	00 2.00	-	.00 5.0	5.00 5.	5.00 5.	5.00 5.	5.00 5	5.00 5.	00	5.00 5	5.00 0	0.00	4.00 1	1.00 5	5.00 1.	1.00 4.	4.00 5.	5.00 5.	5.00 5.	5.00 4	4.00 5.	5.00 5	5.00 5.	5.00 4	4.00 5	5.00 5	5.00 5	5.00 5	5.00 6	5.00 5	5.00 5	5.00 0	00.00	0.00
ROW/Easement Acquisition	0.33	3 5.00	00 2.00	00 2:00	-	00.5 00.		5.00 5.	5.00 5.	5.00 5	5.00 5.	00	5.00 5	5.00 0	00.00	5.00 5	5.00 5	5.00 5.	5.00 5.	5.00 5.	5.00 5.	5.00 1.	.000	5.00 1,	1,00 1	1.00 5.	5.00 5	5.00 5	5.00 1	1.00 5	5.00 1	1.00	5.00 8	5.00 5	5.00 0	0.00	0.00
Cost Per Household	0.33	3 5.00	1.00	0 2.00	00 2.00	_	1.00 5.	5.00 4.	4.00 3.	3.00 3	3.00 5	5.00 4	4.00 5	5.00 0	00.00	3.00	3.00	3.00 1.	1.00 1.	.00 5.	5.00 2.	2.00 1.	1.00 1	1.00 3.	3.00 4	4.00 5.	5.00 4	4.00 4	4.00 2	2.00 5	5.00	3.00	2.00 4	4.00 4	4.00 0	0.00	0.00
	Subtotals	5.00	3.67	17 4.00	-	33 3.67		5.00 4.	4.67 4.	4.33 4	4.33 5	5.00 4	4.67 5	5.00 0	00.00	4.00 3	3.00 4	4.33 2.	2.33 3.	3.33 5.	5.00 4.	4.00 2.	33	3.33 3.	3.00 3	3.33 5.	5.00 4	4.33 4	4.67 2	2.67 5	5.00	3.00 4	4.00 4	4.67	4.67	0.00	0.00
Total Weighted Score		00.8	26.4	03.7	86.4		26.9	08.7	Tr.T	88.9	£8.8	03.7	79.3	ar.r	00.0	8.25	9L'9	88.8	83.5	80.8	87.9	00.8	£8.4	88.4	52.5	4.33	00.9	58.8	Tr.T	79.9	03.8	6.25	00.7	79.T	79.8	00.0	00.0
Households Served		844	31	148	513		67	pipi	624	9/1	745	249	308	158	0	94	909	585	68	68	236	16	09	01	872	221	135	903	\$19	167	929	162	16	592	187	0	0
Total Cost		\$ 9,720.00	00:074'8 \$	\$ 218,110.00	00.155,713		\$ 131,265.00	00'607'07 \$	\$ 44,362.00	\$ 50,820.00	\$ 155,412.00	00.985.1 \$	00.966,81 \$	00'968 \$	- \$	\$ 27,545.00	\$ 346,927.00	00.797,191 \$	00.889,731 \$	00.858,736 \$	00.278,8 \$	\$ 65,622,00	00.728,881 \$	\$ 221,741.00	\$ 166,920.00	00.808,71 \$	00.288,7 \$	00.791,74 \$	\$ 124,749.00	\$ 172,026.00	\$ 12,498.00	00.687,101 \$	\$ 80,124.00	00.965,88 \$	\$ 42,922.00	- \$	- \$
Cost Per Household		07.12	98.788,1	27.874,1	76.803.11		4,526.38	88.82	60.17	27.88 <u>S</u>	78.744	85.8	84.18	79.8	-	72.78E	£8.888	87.003	21.877,1	4,020.65	42.25	S1.12T	3,777,54	01.471,2	£4.008	79.67	68.88	17.881	07.S4S	17.360,1	64.81	62.829	84.088	212.21	229.63		
		\$	\$	\$	\$		\$	\$	\$	\$	\$	\$	\$	\$	\$	\$	\$	\$	s	\$	\$	\$	\$		\$	\$	\$	\$	\$	\$	\$	\$	\$	\$	\$	\$	\$
Average Cost Per Household By School		9				876.04	.04				104	104.05	45			376	376.30 \$				882.00	\$ 00.9				868.55	3.55				252	06	s			33(330.17
Average Weighted Score By School		49				6.	6.38					7.17	45				5.48 \$				5	5.40 \$				43	5.00 \$					89.9	45				4.07

· ·	*Unable to locate.												** Completed.	
	Street Category Rank	Rank	Traffic Count	Rank	Rank Speed Limit Rank	Rank	3-Yr. Crash Data	Rank	Drainage Rank	Rank	ROW/ Easement	Rank	Cost per Household	Rank
	Major Thoroughfare	5	10,000+	5	45+	2	8+	2	None	5	No	5	\$0-\$60	2
	Secondary Thoroughfare	4	7,500-9,999	4	40	4	. 2-9	4	Simple	4			\$61-\$250	4
	Major Collector	3	5,000-7,499	8	35	9	4-5	3	Medium	3			\$251-\$700	6
	Minor Collector	2	2,500-4,999	2	30	2	2-3	2					\$701-\$1,500	2
	Neighborhood	-	0-2,499	-	<30	1	0-1	-	Complex	1	Yes	-	>\$1,500	-



PEARLAND TIP SUBMITTAL Clear Creek Trail



1 inch = 2,000 feet

OCT 2014 GIS DEPARTMENT

This product is for informational purposes and may not have been prepared for or be suitable for legal, engineering, or surveying purposes. It does not represent an on-the-ground survey and represents only the approximate relative location of property boundaries.

RESOLUTION

IN SUPPORT OF THE CITY OF PEARLAND'S APPLICATIONS TO HOUSTON-GALVESTON AREA COUNCIL

BE IT RESOLVED BY THE BRAZORIA COUNTY COMMISSIONERS'COURT:

That the Brazoria County Commissioners' Court hereby supports the City of Pearland's applications to the Houston-Galveston Area Council for inclusion in the 2015-2018 Transportation Improvement Plan.

Approved this 23rd day of December, 2014.

County Judge E.J. King

Commissioner, Precinct 1 Donald "Dude" Payne

Commissioner, Precinct 3

Stacy L. Adams

Commissioner, Precinct 2 L.M. "Matt" Sebesta, Jr.

Commissioner Precinct 4

Larry Stanley

CERTIFIED COPY BRAZORIA COUNTY COMMISSIONERS' COURT

ORDER NO. V.A.10.c.

RE: RESOLUTION IN SUPPORT OF THE CITY OF PEARLAND'S APPLICATION TO HOUSTON-GALVESTON AREA COUNCIL FOR PROJECTS

The City of Pearland is preparing applications for the projects listed below to be included in the 2015-2018 Transportation Improvement Plan.

Project Name

Limits

CR 403 Expansion

CR94 to Cullen

Mykawa Road

Clear Creek to Broadway

Safe Routes to School

Jr. High South

Cockrell Elementary

Carleston Elementary

Clear Creek Trail

North of Riverstone to U of H Campus

SH288 NB Feeder

FM518 to CR59

Approve the attached Resolution in support of these applications.

Further, that a certified copy of this order and the signed Resolution be furnished to the County Engineer for distribution to all parties involved.

Motion to Approve by Commissioner Payne, seconded by Commissioner Sebesta that the above action be taken by the Court.

Passed: 5-0

Aye: Judge King, Commissioner Payne, Commissioner Sebesta, Commissioner Adams,

Commissioner Stanley

Nay: (None)

STATE OF TEXAS

§

COUNTY OF BRAZORIA §

I, Joyce Hudman, Clerk County Court and Ex-Officio Clerk of the Commissioners' Court of Brazoria County, Texas, do hereby certify that the foregoing is a true and correct copy of that certain:

ORDER NO. V.A.10.c.

RE: RESOLUTION IN SUPPORT OF THE CITY OF PEARLAND'S APPLICATION TO HOUSTON-GALVESTON AREA COUNCIL FOR PROJECTS

as passed by the Commissioners' Court on the 23rd day of DECEMBER, A.D., 2014, SPECIAL Term of Commissioners' Court and as the same appear(s) in the Commissioners' Court Records of Brazoria County, Texas.

GIVEN UNDER MY HAND AND SEAL OF OFFICE, this the 23rd DAY OF DECEMBER, A. D., 2014.

JOYCE HUDMAN, Clerk County Court and Ex-Officio Member of the Commissioners' Court of Brazoria County, Texas

By:

I. Briones, Deputy



January 7, 2015

Mr. Alan Clark
Manager of Transportation Planning
Houston-Galveston Area Council
P.O. Box 22777
Houston, Texas 77227-2777

RE: 2015 Transportation Improvement Program Call for Projects – Clear Creek Trail Project

Dear Mr. Clark:

On behalf of the Board of Directors of the Bay Area Houston Transportation Partnership (BayTran), I am pleased to offer this letter of support for the City of Pearland's application for Transportation Improvement Program (TIP) funds for the Clear Creek Trail Project. BayTran fully endorses this trails project, which will extend the trail system and provide an alternative mode of transportation to area points of interest. The project will link with existing trails to connect to El Franco Park, University of Houston Clear Lake Pearland Campus, Tom Reid Library, City Hall, Independence Park, and Centennial Park along the Clear Creek Corridor.

BayTran is the regional Transportation Management Organization (TMO) for the Houston Bay Area, and was established to address transportation, mobility, and air quality issues in the region. As the Bay Area's TMO, BayTran promotes all modes of transportation in the Houston Bay Area and recognizes the transportation benefit the extension of the Clear Creek Trail project will provide to the residents of Pearland and the surrounding communities. With the completion of the Clear Creek Trail, the trail system will promote greater connectivity and mobility and offer additional transportation alternatives in Pearland and the Bay Area region.

Please accept this letter as BayTran's full support for funding the City of Pearland's Clear Creek Trail project in the 2015 TIP Call for Projects. Thank you for your consideration of this important mobility improvement.

Sincerely,

Barbara G. Koslov

Barbara J Loslov

President, Bay Area Houston Transportation Partnership



RESOLUTION NO. R2014-153

A Resolution of the City Council of the City of Pearland, Texas, authorizing the City Manager or his designee to submit five project applications to the Houston-Galveston Area Council for inclusion in the 2015-2018 Transportation Improvement Plan, and allocating matching funds for the construction of each project.

WHEREAS, The Greater 288 Partnership an advocacy for regional transportation solutions, believes authorizing the City Manager or his designee to submit five project applications to the Houston-Galveston Area Council for inclusion in the 2015-2018 Transportation Improvement Plan, and allocating matching funds for the construction of each project will provide for better future thoroughfare planning through that part of Pearland, and have a positive impact on the economic growth potential for this area

NOW, THEREFORE, BE IT ORDAINED BY THE GREATER 288 PARTNERSHIP: That the Board of Directors of the Greater 288 Partnership hereby expresses it full support for City of Pearland, Texas, Resolution No. R2104-153, and encourages the passage of same.

January 10, 2015

Kevin Cole, Chairman of The Board