#### **HOUSTON-GALVESTON AREA COUNCIL**



# Temporary Pedestrian/Bicycle Counters Data Summary

Deployment Summary				
Sponsoring Agency	City of Houston: Parks and Recreation Department			
Deployment Period	Saturday, September 19, 2015 – Tuesday, October 6, 2015			
Number of Counters Deployed	7			
Locations Deployed				
Counter #1	Brays Bayou at Gus Wortham Golf Course			
Counter #2	Harrisburg Trail at Drennan Street			
Counter #3	Harrisburg Trail at Lockwood Drive			
Counter #4	Columbia Tap Trail at Live Oak Street			
Counter #5	Columbia Tap Trail at Webster Street			
Counter #6	Columbia Tap Trail at Alabama Street			
Counter #7	Columbia Tap Trail at North MacGregor Way			

#### **About the Temporary Pedestrian/Bicycle Counters**

The Houston-Galveston Area Council (H-GAC) has temporary counters (TRAFx Infrared Trail Counters: Generation III) that can be borrowed by local governments and transportation agencies to count the number of people using off-street pedestrian and bicycle facilities. Infrared technology is used to count the number of people passing the counter. The counters do not differentiate between pedestrians and bicyclists, but count the total number of users.

Brays Bayou at Gus Wortham Golf Course

Location Information				
Location Name	Brays Bayou at Gus Wortham Golf Course			
Location Description	Brays Bayou adjacent to Gus Worham Golf Course on a bridge crossing a tributary of Brays Bayou.			
Jurisdiction	City of Ho	ouston		
Agency Deployed	City of Ho	ouston: Parks and Recreation Department		
GPS Coordinates	29°43'49	.33"N, 95°18'10.71"W		
Surrounding Land Uses	North	Gus Wortham Golf Course		
	South	Brays Bayou, Cemetery, Single-Family Residential		
	East	Single-Family Residential, Briscoe Elementary School		
	West	Gus Wortham Golf Course		
What object was device secured to?	Bridge Ra	ailing (Near Eastern End of Bridge)		
Sidewalk Width	14'	14'		
Buffer Width	N/A (Off-Road Shared-Use Path)			
Street Width	N/A (Off-Road Shared-Use Path)			
Parallel Parking	N/A (Off-Road Shared-Use Path)			
Landscaping or Trees	Mostly Open			
Sidewalk Pavement Type	Concrete			
ADA Ramps	Yes			
Sidewalk Condition	Excellent			
Speed Limit	N/A (Off-Road Shared-Use Path)			
Street Lighting	None			
Street Traffic Volume	N/A (Off-Road Shared-Use Path)			
Transit	None			
Shade	None			
Have counts been collected by H-GAC at this location before?	Yes March 31, 2015 – April 22, 2015			

- There tends to be higher usage on weekends than during weekdays.
- On weekdays, usage is highest in the evenings (6:00 p.m. 8:00 p.m.).
- On weekends, usage is highest in the morning (8:00 a.m. 12:00 p.m.). High usage on weekend mornings could be more pronounced due to the *Park to Port Bike Ride*, an event organized by the Hermann Park Conservancy and held the morning of Saturday, October 3, 2015.
- Average daily usage at this location increased approximately 16% from Spring 2015 (104) to Fall 2015 (121).

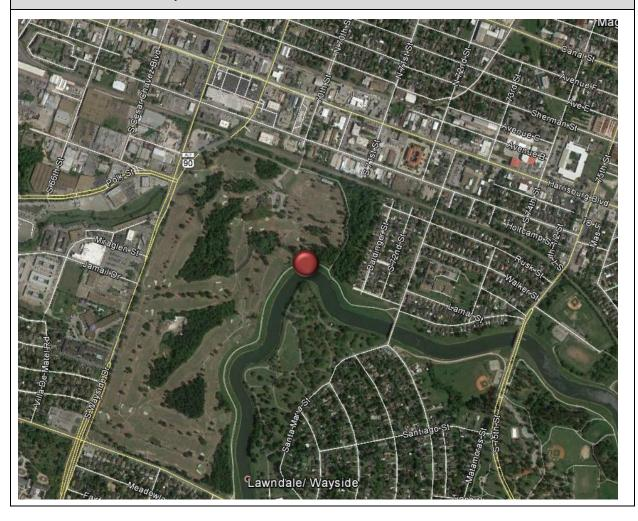




Image 1: Trail along Brays Bayou Facing West



Image 2: Trail along Brays Bayou Facing East

Daily Usage				
		Select Weather Data*		
Date	Users	High Temperature (°F)	Low Temperature (°F)	Precipitation (inches)
Saturday, September 19, 2015	90	91	68	0
Sunday, September 20, 2015	71	92	70	0
Monday, September 21, 2015	59	92	73	Т
Tuesday, September 22, 2015	69	92	72	0
Wednesday, September 23, 2015	81	93	68	0
Thursday, September 24, 2015	35	90	67	0
Friday, September 25, 2015	38	93	71	0
Saturday, September 26, 2015	37	94	68	0
Sunday, September 27, 2015	83	78	69	0.08
Monday, September 28, 2015	50	76	70	0.12
Tuesday, September 29, 2015	57	90	69	Т
Wednesday, September 30, 2015	74	92	70	0
Thursday, October 1, 2015	46	90	68	0
Friday, October 2, 2015	76	84	60	0
Saturday, October 3, 2015	941	84	55	0
Sunday, October 4, 2015	167	84	56	0
Monday, October 5, 2015	100	86	57	0
Tuesday, October 6, 2015	100	89	65	0
Total	2,174			
Average Daily Usage	121			

<sup>\*</sup>Weather conditions recorded at KHOU (Houston, TX).

Average Daily Usage (Weekday)

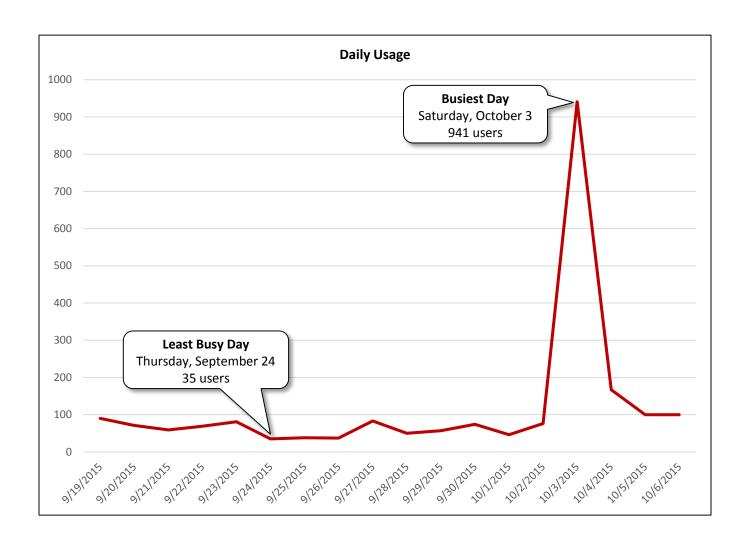
**Average Daily Usage (Weekend)** 

#### Notes

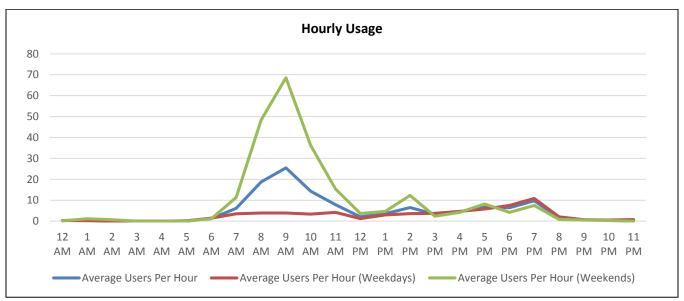
The Hermann Park Conservancy hosted its annual Park to Port Bike Ride on Saturday, October 3, 2015.
 Participants left Hermann Park between 7:00 a.m. and 9:00 a.m. and traveled east along Brays Bayou to Brady's Landing. Participants passed this counter, contributing to higher-than-average counts that day.

65

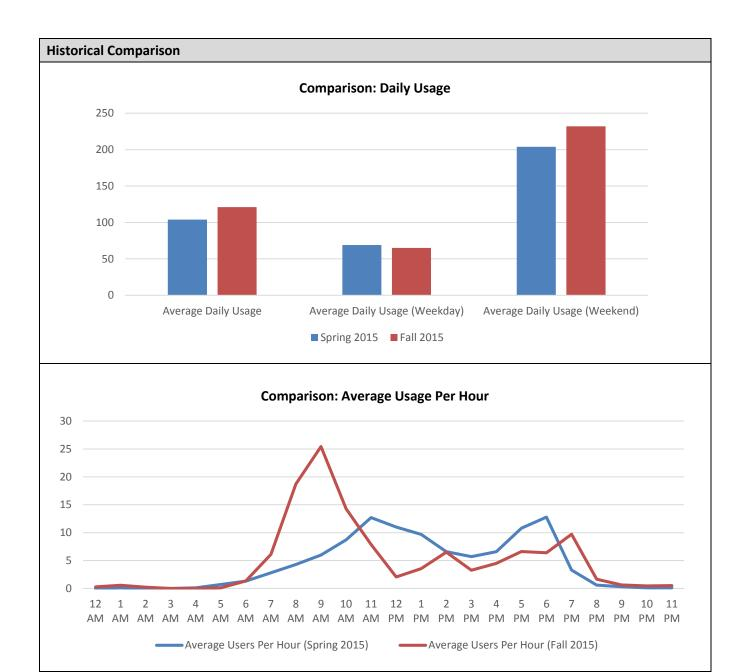
232



Hourly Usage				
Time of Day	Average Users Per Hour	Average Users Per Hour (Weekdays)	Average Users Per Hour (Weekends)	
12:00 a.m.	0.3	0.3	0.2	
1:00 a.m.	0.6	0.3	1.2	
2:00 a.m.	0.2	0.0	0.7	
3:00 a.m.	0.0	0.0	0.0	
4:00 a.m.	0.0	0.0	0.0	
5:00 a.m.	0.1	0.2	0.0	
6:00 a.m.	1.3	1.4	1.2	
7:00 a.m.	6.1	3.5	11.3	
8:00 a.m.	18.7	3.9	48.3	
9:00 a.m.	25.4	3.9	68.5	
10:00 a.m.	14.3	3.3	36.2	
11:00 a.m.	7.9	4.2	15.3	
12:00 p.m.	2.1	1.3	3.7	
1:00 p.m.	3.6	3.0	4.7	
2:00 p.m.	6.5	3.6	12.3	
3:00 p.m.	3.3	3.8	2.3	
4:00 p.m.	4.5	4.7	4.2	
5:00 p.m.	6.6	5.8	8.2	
6:00 p.m.	6.4	7.5	4.2	
7:00 p.m.	9.7	10.8	7.5	
8:00 p.m.	1.7	2.1	0.8	
9:00 p.m.	0.6	0.7	0.5	
10:00 p.m.	0.4	0.5	0.3	
11:00 p.m.	0.5	0.8	0.0	



6



Harrisburg Trail at Drennan Street

Location Information			
Location Name	Harrisburg Trail at Drennan Street		
Location Description	Harrisburg Trail at Drennan Street		
Jurisdiction	City of Ho	uston	
Agency Deployed	City of Ho	uston: Parks and Recreation Department	
GPS Coordinates	29°44'56.8	82"N, 95°20'3.33"W	
Surrounding Land Uses	North	Industrial, Single-Family Residential	
	South	Institutional (Church), Single-Family Residential	
	East	Institutional (Church), Single-Family Residential	
	West	Industrial, Single-Family Residential	
What object was device secured to?	Sign Post	(Stop/Bicycle Crossing/Keep Houston Safe Signs)	
Sidewalk Width	10'		
Buffer Width	N/A (Off-Road Shared-Use Path)		
Street Width	N/A (Off-Road Shared-Use Path)		
Parallel Parking	N/A (Off-Road Shared-Use Path)		
Landscaping or Trees	Yes (Trees Planted at Regular Intervals)		
Sidewalk Pavement Type	Concrete		
ADA Ramps	Yes		
Sidewalk Condition	Excellent		
Speed Limit	N/A (Off-F	Road Shared-Use Path)	
Street Lighting	Yes		
Street Traffic Volume	N/A (Off-F	Road Shared-Use Path)	
Transit	Nearby (Bus Stop about 600' Northeast at Canal St./Hunt St. Intersection)		
Shade	Yes		
Have counts been collected by H-GAC at this location before?	No		

- There tends to be slightly higher usage on weekends than during weekdays.
- On weekdays, usage is highest in the morning (8:00 a.m. 11:00 a.m.) and the evening (7:00 p.m. 8:00 p.m.).
- On weekends, usage peaks in the morning (8:00 a.m. 11:00 a.m.).

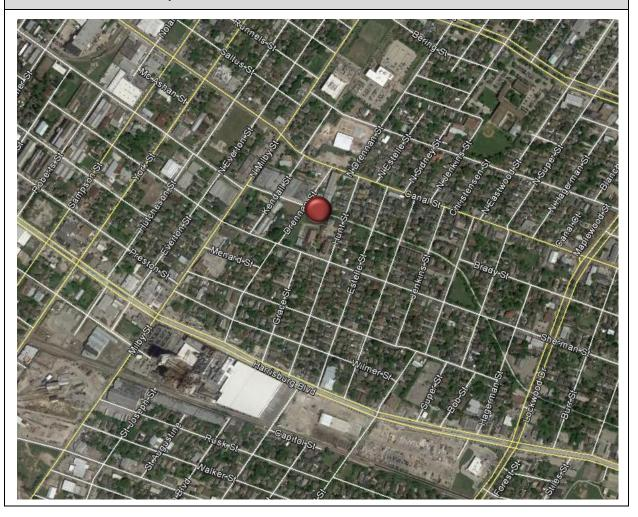




Image 3: Harrisburg Trail Facing East from Drennan Street

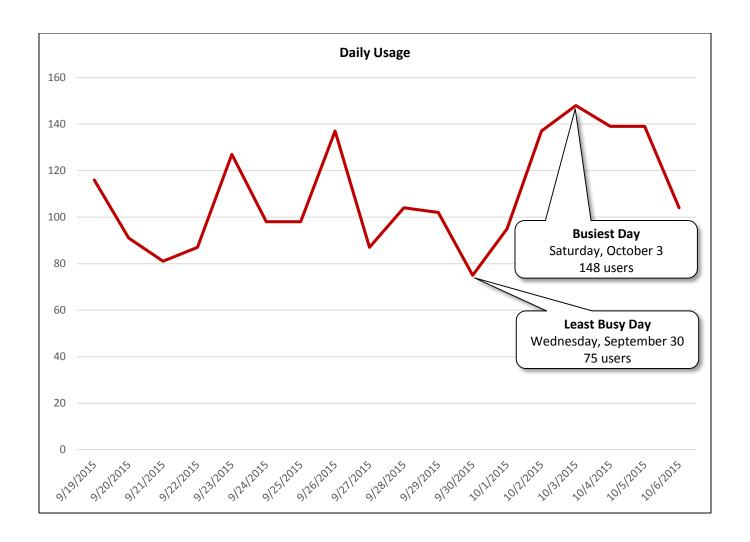


Image 4: Harrisburg Trail Facing West to Terminus at Drennan Street

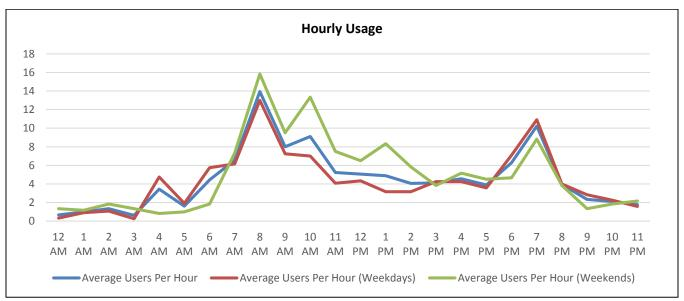
Daily Usage				
		Select Weather Data*		
Date	Users	High Temperature (°F)	Low Temperature (°F)	Precipitation (inches)
Saturday, September 19, 2015	116	91	68	0
Sunday, September 20, 2015	91	92	70	0
Monday, September 21, 2015	81	92	73	Т
Tuesday, September 22, 2015	87	92	72	0
Wednesday, September 23, 2015	127	93	68	0
Thursday, September 24, 2015	98	90	67	0
Friday, September 25, 2015	98	93	71	0
Saturday, September 26, 2015	137	94	68	0
Sunday, September 27, 2015	87	78	69	0.08
Monday, September 28, 2015	104	76	70	0.12
Tuesday, September 29, 2015	102	90	69	Т
Wednesday, September 30, 2015	75	92	70	0
Thursday, October 1, 2015	95	90	68	0
Friday, October 2, 2015	137	84	60	0
Saturday, October 3, 2015	148	84	55	0
Sunday, October 4, 2015	139	84	56	0
Monday, October 5, 2015	139	86	57	0
Tuesday, October 6, 2015	104	89	65	0

Total	1,965
Average Daily Usage	109
Average Daily Usage (Weekday)	104
Average Daily Usage (Weekend)	120

<sup>\*</sup>Weather conditions recorded at KHOU (Houston, TX).



Hourly Usage				
Time of Day	Average Users Per Hour	Average Users Per Hour (Weekdays)	Average Users Per Hour (Weekends)	
12:00 a.m.	0.7	0.3	1.3	
1:00 a.m.	1.0	0.9	1.2	
2:00 a.m.	1.3	1.1	1.8	
3:00 a.m.	0.6	0.3	1.3	
4:00 a.m.	3.4	4.8	0.8	
5:00 a.m.	1.6	1.9	1.0	
6:00 a.m.	4.4	5.8	1.8	
7:00 a.m.	6.6	6.2	7.3	
8:00 a.m.	13.9	13.0	15.8	
9:00 a.m.	8.0	7.3	9.5	
10:00 a.m.	9.1	7.0	13.3	
11:00 a.m.	5.2	4.1	7.5	
12:00 p.m.	5.1	4.3	6.5	
1:00 p.m.	4.9	3.2	8.3	
2:00 p.m.	4.1	3.2	5.8	
3:00 p.m.	4.1	4.3	3.8	
4:00 p.m.	4.6	4.3	5.2	
5:00 p.m.	3.9	3.6	4.5	
6:00 p.m.	6.3	7.1	4.7	
7:00 p.m.	10.2	10.9	8.8	
8:00 p.m.	3.9	4.0	3.8	
9:00 p.m.	2.3	2.8	1.3	
10:00 p.m.	2.1	2.3	1.8	
11:00 p.m.	1.8	1.6	2.2	



Harrisburg Trail at Lockwood Drive

Location Information			
Location Name	Harrisburg Trail at Lockwood Drive		
Location Description	Harrisburg Trail at Lockwood Drive (East of Roadway)		
Jurisdiction	City of Ho	uston	
Agency Deployed	City of Ho	uston: Parks & Recreation Department	
GPS Coordinates	29°44'41"	N, 95°19'41"W	
Surrounding Land Uses	North	Commercial, Single-Family Residential	
	South	Commercial, Single-Family Residential	
	East	Single-Family Residential	
	West	Commercial, Single-Family Residential	
What object was device secured to?	Sign Post (	(Bike Route/Directional Signs)	
Sidewalk Width	10'		
Buffer Width	N/A (Off-Road Shared-Use Path)		
Street Width	N/A (Off-Road Shared-Use Path)		
Parallel Parking	N/A (Off-Road Shared-Use Path)		
Landscaping or Trees	Yes		
Sidewalk Pavement Type	Concrete		
ADA Ramps	Yes		
Sidewalk Condition	Excellent		
Speed Limit	N/A (Off-F	Road Shared-Use Path)	
Street Lighting	Yes		
Street Traffic Volume	N/A (Off-F	Road Shared-Use Path)	
Transit	Nearby (Bus Stops 400' South at Harrisburg/Lockwood and 500' North at Sherman/Lockwood)		
Shade	Yes		
Have counts been collected by H-GAC at this location before?	No		

- There tends to be slightly higher usage on weekdays than during weekends.
- On weekdays, usage peaks in the evening (5:00 p.m. 8:00 p.m.). There is a less pronounced increase in usage in the morning (7:00 a.m. 10:00 a.m.).
- On weekends, usage peaks in the evening (5:00 p.m. 9:00 p.m.).

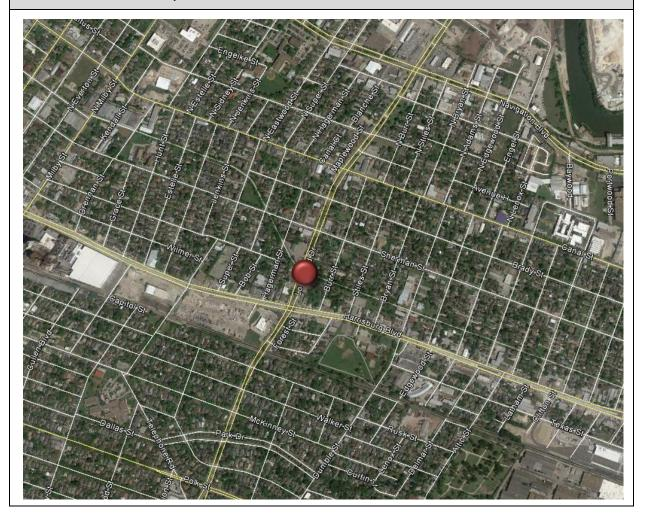




Image 5: Harrisburg Trail Facing East from Lockwood Drive



Image 6: Harrisburg Trail Facing West towards Lockwood Drive

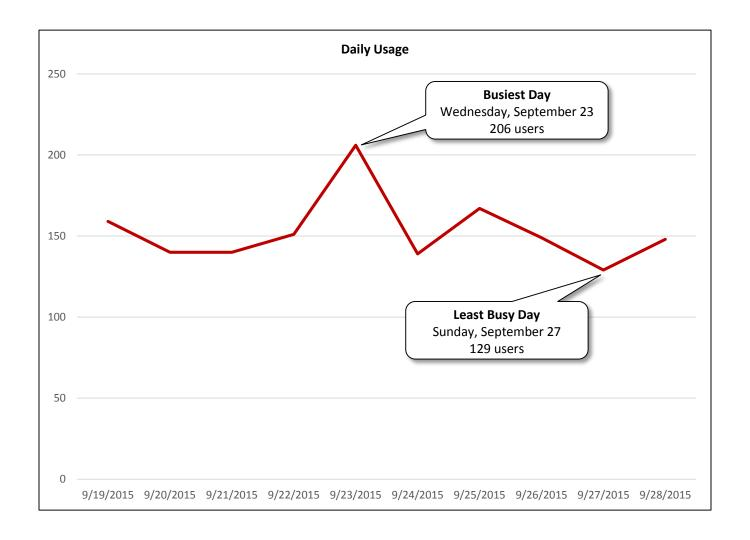
Daily Usage				
		Select Weather Data*		
Date	Users	High Temperature (°F)	Low Temperature (°F)	Precipitation (inches)
Saturday, September 19, 2015	159	91	68	0
Sunday, September 20, 2015	140	92	70	0
Monday, September 21, 2015	140	92	73	Т
Tuesday, September 22, 2015	151	92	72	0
Wednesday, September 23, 2015	206	93	68	0
Thursday, September 24, 2015	139	90	67	0
Friday, September 25, 2015	167	93	71	0
Saturday, September 26, 2015	149	94	68	0
Sunday, September 27, 2015	129	78	69	0.08
Monday, September 28, 2015	148	76	70	0.12
Total	1,528			

Total	1,528
Average Daily Usage	153
Average Daily Usage (Weekday)	159
Average Daily Usage (Weekend)	144

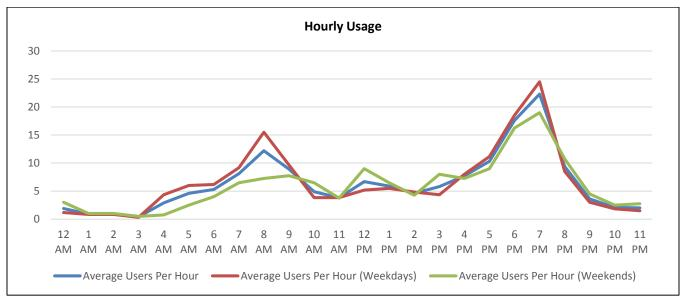
<sup>\*</sup>Weather conditions recorded at KHOU (Houston, TX).

#### Notes

• Harris County Constable Precinct #6 reported that this counter was vandalized on Friday, October 2. Based upon analysis of the data retrieved, it seems that the vandalism occurred the night of Monday, September 28. This counter only collected data from September 19, 2015 through September 28, 2015.



Hourly Usage				
Time of Day	Average Users Per Hour	Average Users Per Hour (Weekdays)	Average Users Per Hour (Weekends)	
12:00 a.m.	1.9	1.2	3.0	
1:00 a.m.	0.9	0.8	1.0	
2:00 a.m.	0.9	0.8	1.0	
3:00 a.m.	0.4	0.3	0.5	
4:00 a.m.	2.9	4.3	0.8	
5:00 a.m.	4.6	6.0	2.5	
6:00 a.m.	5.3	6.2	4.0	
7:00 a.m.	8.1	9.2	6.5	
8:00 a.m.	12.2	15.5	7.3	
9:00 a.m.	8.9	9.7	7.8	
10:00 a.m.	4.9	3.8	6.5	
11:00 a.m.	3.8	3.8	3.8	
12:00 p.m.	6.7	5.2	9.0	
1:00 p.m.	5.9	5.5	6.5	
2:00 p.m.	4.6	4.8	4.3	
3:00 p.m.	5.8	4.3	8.0	
4:00 p.m.	7.7	8.0	7.3	
5:00 p.m.	10.3	11.2	9.0	
6:00 p.m.	17.6	18.5	16.3	
7:00 p.m.	22.3	24.5	19.0	
8:00 p.m.	9.4	8.5	10.8	
9:00 p.m.	3.6	3.0	4.5	
10:00 p.m.	2.1	1.8	2.5	
11:00 p.m.	2.0	1.5	2.8	



Columbia Tap Trail at Live Oak Street

Location Information			
Location Name	Columbia Tap Trail at Live Oak Street		
Location Description	Columbia Tap Trail at Live Oak Street (East of Roadway)		
Jurisdiction	City of Ho	uston	
Agency Deployed	City of Ho	uston: Parks & Recreation Department	
GPS Coordinates	29°44'58.2	24"N, 95°21'2.90"W	
Surrounding Land Uses	North	Industrial, Multi-Family Residential	
	South	Industrial	
	East	Industrial	
	West	Industrial, BBVA Compass Stadium	
What object was device secured to?	Sign Post (	Stop/Street Signs)	
Sidewalk Width	10'		
Buffer Width	N/A (Off-Road Shared-Use Path)		
Street Width	N/A (Off-Road Shared-Use Path)		
Parallel Parking	N/A (Off-Road Shared-Use Path)		
Landscaping or Trees	Yes (Trees Planted at Regular Intervals)		
Sidewalk Pavement Type	Concrete		
ADA Ramps	Yes		
Sidewalk Condition	Good		
Speed Limit	N/A (Off-R	Road Shared-Use Path)	
Street Lighting	No		
Street Traffic Volume	N/A (Off-Road Shared-Use Path)		
Transit	Nearby (Bus Stop 350' South at McKinney/Live Oak)		
Shade	No (Small Trees)		
Have counts been collected by H-GAC at this location before?	No		

- There tends to be slightly higher usage on weekdays than during weekends.
- On weekdays, usage is highest in the evening (5:00 p.m. 8:00 p.m.).
- On weekends, usage peaks in the morning (8:00 a.m. 12:00 p.m.). There is a less pronounced increase in usage in the evening (6:00 p.m. 8:00 p.m.).

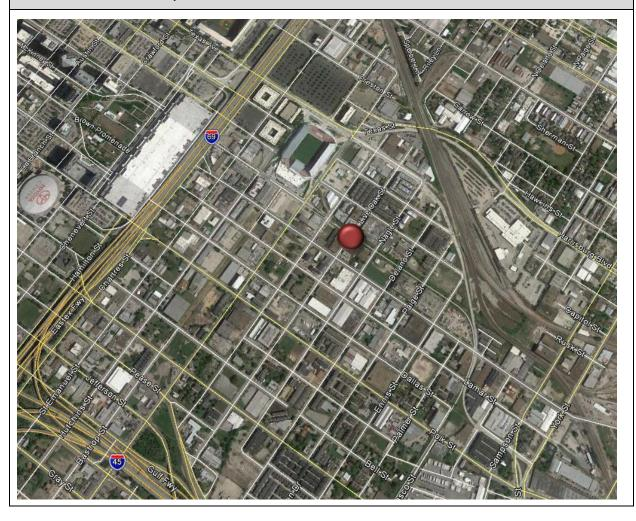




Image 7: Columbia Tap Trail Facing East from Live Oak Street

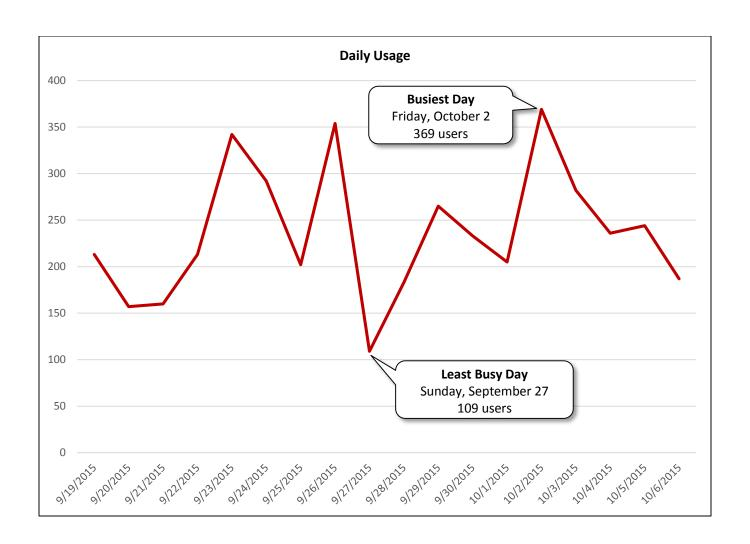


Image 8: Columbia Tap Trail Facing West
Towards Live Oak Street

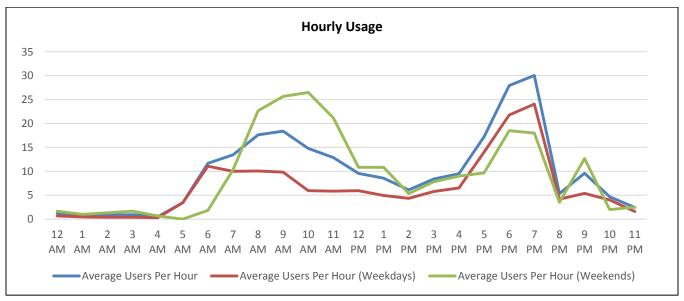
Daily Usage				
		Select Weather Data*		
Date	Users	High Temperature (°F)	Low Temperature (°F)	Precipitation (inches)
Saturday, September 19, 2015	213	91	68	0
Sunday, September 20, 2015	157	92	70	0
Monday, September 21, 2015	160	92	73	Т
Tuesday, September 22, 2015	213	92	72	0
Wednesday, September 23, 2015	342	93	68	0
Thursday, September 24, 2015	292	90	67	0
Friday, September 25, 2015	202	93	71	0
Saturday, September 26, 2015	354	94	68	0
Sunday, September 27, 2015	109	78	69	0.08
Monday, September 28, 2015	183	76	70	0.12
Tuesday, September 29, 2015	265	90	69	Т
Wednesday, September 30, 2015	233	92	70	0
Thursday, October 1, 2015	205	90	68	0
Friday, October 2, 2015	369	84	60	0
Saturday, October 3, 2015	282	84	55	0
Sunday, October 4, 2015	236	84	56	0
Monday, October 5, 2015	244	86	57	0
Tuesday, October 6, 2015	187	89	65	0

Total	4,246
Average Daily Usage	236
Average Daily Usage (Weekday)	241
Average Daily Usage (Weekend)	225

<sup>\*</sup>Weather conditions recorded at KHOU (Houston, TX).



Hourly Usage				
Time of Day	Average Users Per Hour	Average Users Per Hour (Weekdays)	Average Users Per Hour (Weekends)	
12:00 a.m.	1.2	0.7	1.7	
1:00 a.m.	0.8	0.4	1.0	
2:00 a.m.	0.8	0.4	1.3	
3:00 a.m.	0.9	0.4	1.7	
4:00 a.m.	0.5	0.3	0.7	
5:00 a.m.	3.4	3.4	0.0	
6:00 a.m.	11.7	11.1	1.8	
7:00 a.m.	13.4	10.0	10.3	
8:00 a.m.	17.6	10.1	22.7	
9:00 a.m.	18.4	9.8	25.7	
10:00 a.m.	14.8	5.9	26.5	
11:00 a.m.	12.9	5.8	21.2	
12:00 p.m.	9.6	5.9	10.8	
1:00 p.m.	8.6	4.9	10.8	
2:00 p.m.	6.1	4.3	5.3	
3:00 p.m.	8.4	5.8	7.8	
4:00 p.m.	9.5	6.5	9.0	
5:00 p.m.	17.2	14.0	9.7	
6:00 p.m.	27.9	21.8	18.5	
7:00 p.m.	30.1	24.1	18.0	
8:00 p.m.	5.3	4.2	3.5	
9:00 p.m.	9.6	5.4	12.7	
10:00 p.m.	4.7	4.0	2.0	
11:00 p.m.	2.4	1.6	2.5	



Columbia Tap Trail at Webster Street

Location Information				
Location Name	Columbia Tap Trail at Webster Street			
Location Description	Columbia	Columbia Tap Trail at Webster Street (North of Roadway)		
Jurisdiction	City of Ho	uston		
Agency Deployed	City of Ho	uston: Parks & Recreation Department		
GPS Coordinates	29°44'14.7	72"N, 95°21'9.36"W		
Surrounding Land Uses	North	Multi-Family Residential, Interstate 45		
	South	Single-Family Residential, Institutional (Church), Vacant Land		
	East	Institutional (Church), Vacant Land		
	West	Multi-Family Residential, Single-Family Residential		
What object was device secured to?	Sign Post (	No Motor Vehicles Sign)		
Sidewalk Width	10'			
Buffer Width	N/A (Off-Road Shared-Use Path)			
Street Width	N/A (Off-Road Shared-Use Path)			
Parallel Parking	N/A (Off-Road Shared-Use Path)			
Landscaping or Trees	None			
Sidewalk Pavement Type	Concrete			
ADA Ramps	Yes			
Sidewalk Condition	Good			
Speed Limit	N/A (Off-F	Road Shared-Use Path)		
Street Lighting	None			
Street Traffic Volume	N/A (Off-F	Road Shared-Use Path)		
Transit	Nearby (Bus Stop 300' Northeast at Interstate 45 Frontage Road/Tierwester)			
Shade	No			
Have counts been collected by H-GAC at this location before?	No			

- There tends to be higher usage on weekends than during weekdays.
- On weekdays, usage is highest in the morning (8:00 a.m. 11:00 a.m.) and generally decreases as the day progresses.
- On weekends, usage is highest in the morning (8:00 a.m. 12:00 p.m.) and generally decreases as the day progresses.

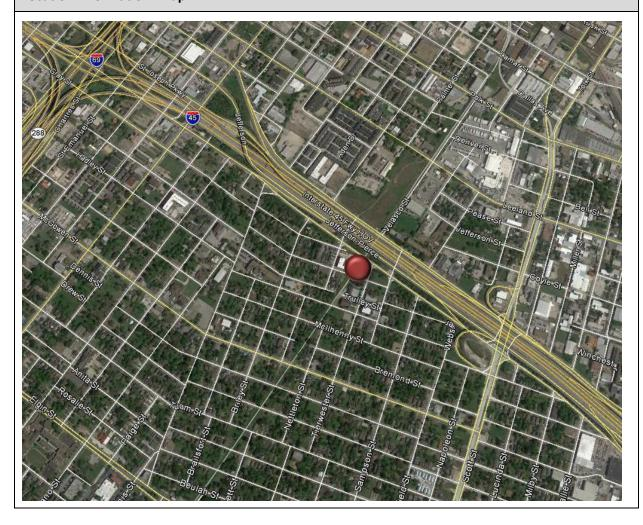




Image 9: Columbia Tap Trail Facing Northeast from Webster Street

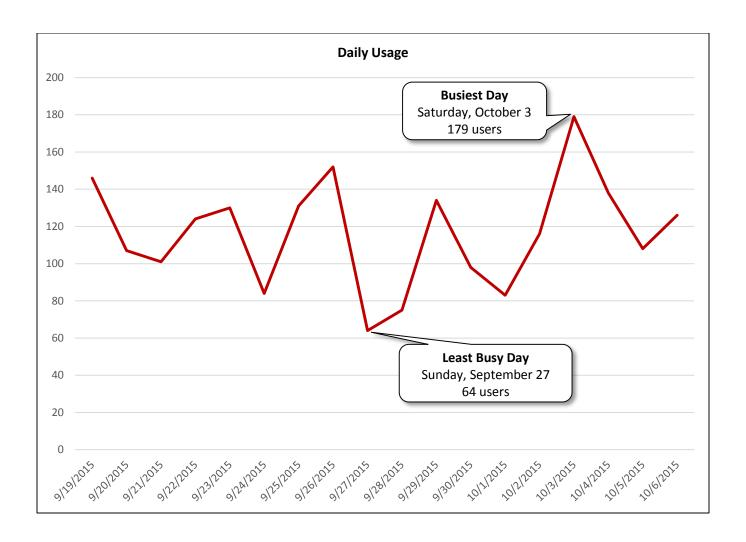


Image 10: Columbia Tap Trail Facing Southwest toward Webster Street

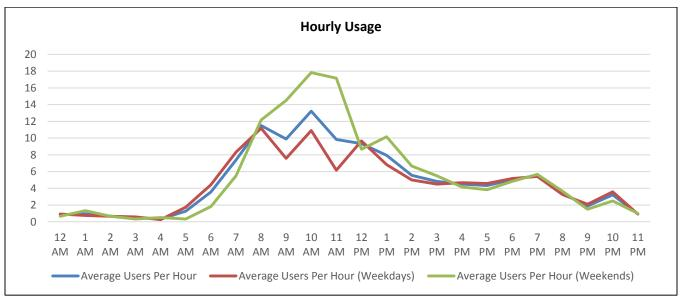
Daily Usage				
		Select Weather Data*		
Date	Users	High Temperature (°F)	Low Temperature (°F)	Precipitation (inches)
Saturday, September 19, 2015	146	91	68	0
Sunday, September 20, 2015	107	92	70	0
Monday, September 21, 2015	101	92	73	Т
Tuesday, September 22, 2015	124	92	72	0
Wednesday, September 23, 2015	130	93	68	0
Thursday, September 24, 2015	84	90	67	0
Friday, September 25, 2015	131	93	71	0
Saturday, September 26, 2015	152	94	68	0
Sunday, September 27, 2015	64	78	69	0.08
Monday, September 28, 2015	75	76	70	0.12
Tuesday, September 29, 2015	134	90	69	Т
Wednesday, September 30, 2015	98	92	70	0
Thursday, October 1, 2015	83	90	68	0
Friday, October 2, 2015	116	84	60	0
Saturday, October 3, 2015	179	84	55	0
Sunday, October 4, 2015	138	84	56	0
Monday, October 5, 2015	108	86	57	0
Tuesday, October 6, 2015	126	89	65	0

Total	2,096
Average Daily Usage	116
Average Daily Usage (Weekday)	109
Average Daily Usage (Weekend)	131

<sup>\*</sup>Weather conditions recorded at KHOU (Houston, TX).



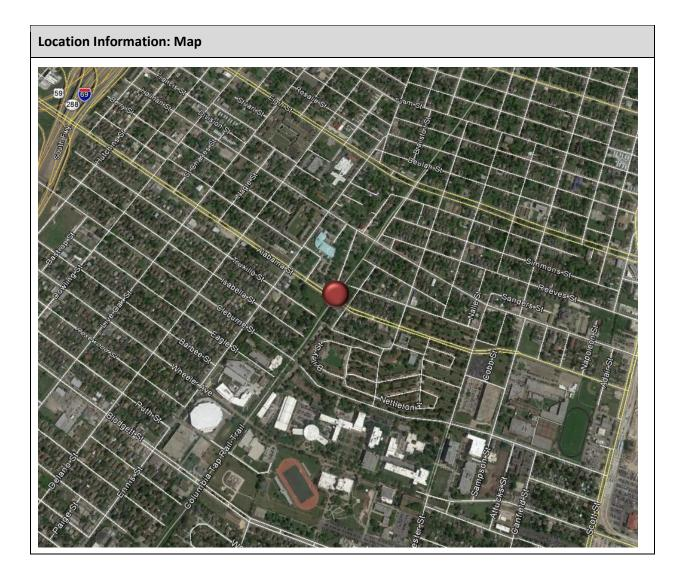
Hourly Usage				
Time of Day	Average Users Per Hour	Average Users Per Hour (Weekdays)	Average Users Per Hour (Weekends)	
12:00 a.m.	0.8	0.9	0.7	
1:00 a.m.	0.9	0.8	1.3	
2:00 a.m.	0.7	0.7	0.7	
3:00 a.m.	0.5	0.6	0.3	
4:00 a.m.	0.3	0.3	0.5	
5:00 a.m.	1.3	1.8	0.3	
6:00 a.m.	3.6	4.4	1.8	
7:00 a.m.	7.4	8.3	5.5	
8:00 a.m.	11.5	11.2	12.2	
9:00 a.m.	9.9	7.6	14.5	
10:00 a.m.	13.2	10.9	17.8	
11:00 a.m.	9.8	6.2	17.2	
12:00 p.m.	9.3	9.7	8.7	
1:00 p.m.	7.9	6.8	10.2	
2:00 p.m.	5.6	5.0	6.7	
3:00 p.m.	4.8	4.5	5.5	
4:00 p.m.	4.5	4.7	4.2	
5:00 p.m.	4.3	4.6	3.8	
6:00 p.m.	5.1	5.2	4.8	
7:00 p.m.	5.5	5.4	5.7	
8:00 p.m.	3.4	3.3	3.7	
9:00 p.m.	1.9	2.1	1.5	
10:00 p.m.	3.2	3.6	2.5	
11:00 p.m.	0.9	0.9	1.0	



Columbia Tap Trail at Alabama Street

Location Information			
Location Name	Columbia Tap Trail at Alabama Street		
Location Description	Columb	Columbia Tap Trail at Alabama Street (North of Roadway)	
Jurisdiction	City of H	Houston	
Agency Deployed	City of H	Houston: Parks & Recreation Department	
GPS Coordinates	29°43′3	6.19"N, 95°21′39.80"W	
Surrounding Land Uses	North	Single-Family Residential	
	South	Single-Family Residential, Multi-Family Residential, Commercial, Texas Southern University	
	East	Single-Family Residential, Multi-Family Residential, Commercial	
	West	Single-Family Residential, Institutional (Church), Government Offices	
What object was device secured to?	Sign Pos	st (Columbia Tap Rail to Trail Sign)	
Sidewalk Width	10'	10'	
Buffer Width	N/A (Of	N/A (Off-Road Shared-Use Path)	
Street Width	N/A (Off-Road Shared-Use Path)		
Parallel Parking	N/A (Off-Road Shared-Use Path)		
Landscaping or Trees	None		
Sidewalk Pavement Type	Concret	Concrete	
ADA Ramps	Yes		
Sidewalk Condition	Good		
Speed Limit	N/A (Of	f-Road Shared-Use Path)	
Street Lighting	No		
Street Traffic Volume	N/A (Off-Road Shared-Use Path)		
Transit	Nearby (Bus Stop 650' West at Ennis/Alabama)		
Shade	No		
Have counts been collected by H-GAC at this location before?	No		

- There tends to be higher usage on weekdays than during weekends.
- On weekdays, usage remains relatively steady between sunrise and sunset. Usage peaks in the late afternoon (3:00 p.m. 4:00 p.m.).
- On weekends, usage remains relatively steady between sunrise and sunset. Usage peaks midday (12:00 p.m. 1:00 p.m.).






Image 11: Columbia Tap Trail Facing Northeast from Alabama Street

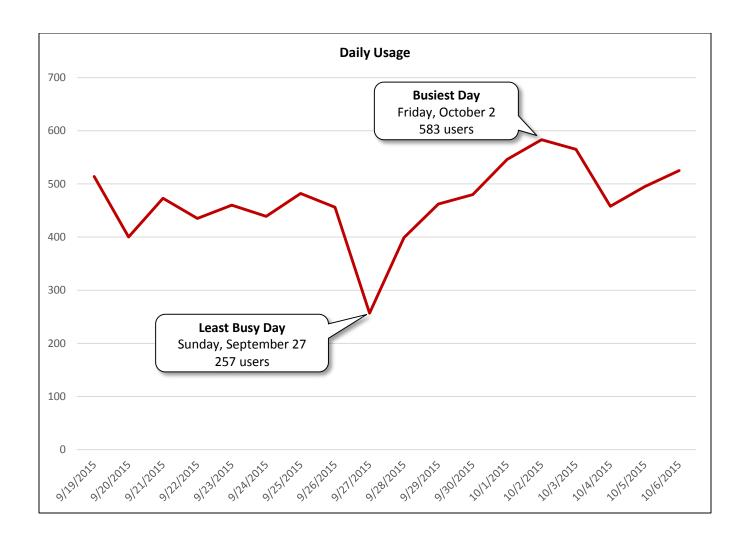


Image 12: Columbia Tap Trail Facing Southwest towards Alabama Street

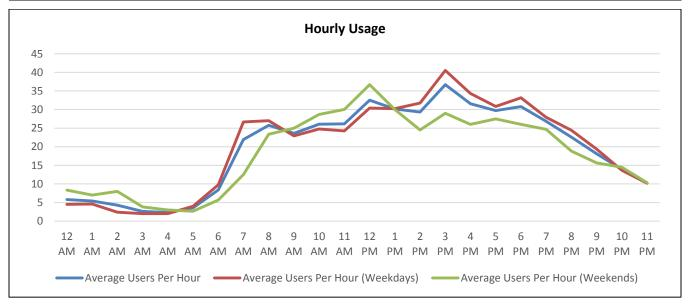
Daily Usage				
		Select Weather Data*		
Date	Users	High Temperature (°F)	Low Temperature (°F)	Precipitation (inches)
Saturday, September 19, 2015	514	91	68	0
Sunday, September 20, 2015	400	92	70	0
Monday, September 21, 2015	473	92	73	Т
Tuesday, September 22, 2015	435	92	72	0
Wednesday, September 23, 2015	460	93	68	0
Thursday, September 24, 2015	439	90	67	0
Friday, September 25, 2015	482	93	71	0
Saturday, September 26, 2015	456	94	68	0
Sunday, September 27, 2015	257	78	69	0.08
Monday, September 28, 2015	399	76	70	0.12
Tuesday, September 29, 2015	462	90	69	Т
Wednesday, September 30, 2015	480	92	70	0
Thursday, October 1, 2015	546	90	68	0
Friday, October 2, 2015	583	84	60	0
Saturday, October 3, 2015	565	84	55	0
Sunday, October 4, 2015	458	84	56	0
Monday, October 5, 2015	495	86	57	0
Tuesday, October 6, 2015	525	89	65	0

Total	8,429
Average Daily Usage	468
Average Daily Usage (Weekday)	482
Average Daily Usage (Weekend)	442

<sup>\*</sup>Weather conditions recorded at KHOU (Houston, TX).



Hourly Usage				
Time of Day	Average Users Per Hour	Average Users Per Hour (Weekdays)	Average Users Per Hour (Weekends)	
12:00 a.m.	5.8	4.5	8.3	
1:00 a.m.	5.4	4.6	7.0	
2:00 a.m.	4.3	2.4	8.0	
3:00 a.m.	2.6	2.0	3.8	
4:00 a.m.	2.3	2.0	3.0	
5:00 a.m.	3.6	4.0	2.7	
6:00 a.m.	8.4	9.8	5.7	
7:00 a.m.	21.9	26.7	12.5	
8:00 a.m.	25.8	27.0	23.3	
9:00 a.m.	23.6	22.9	25.0	
10:00 a.m.	26.1	24.8	28.7	
11:00 a.m.	26.2	24.3	30.0	
12:00 p.m.	32.5	30.4	36.7	
1:00 p.m.	30.2	30.3	30.0	
2:00 p.m.	29.3	31.8	24.5	
3:00 p.m.	36.7	40.5	29.0	
4:00 p.m.	31.6	34.3	26.0	
5:00 p.m.	29.7	30.8	27.5	
6:00 p.m.	30.8	33.2	26.0	
7:00 p.m.	26.8	27.9	24.7	
8:00 p.m.	22.6	24.4	18.8	
9:00 p.m.	18.1	19.3	15.7	
10:00 p.m.	13.9	13.7	14.5	
11:00 p.m.	10.2	10.2	10.3	



Columbia Tap Trail at North MacGregor Way

Location Information			
Location Name	Columbia Tap Trail at North MacGregor Way		
Location Description	Columbia Tap Trail at North MacGregor Way (North of Roadway)		
Jurisdiction	City of Houston		
Agency Deployed	City of Houston: Parks & Recreation Department		
GPS Coordinates	29°42'50.60"N, 95°22'15.95"W		
Surrounding Land Uses	North	Single-Family Residential, Multi-Family Residential	
	South	Brays Bayou, Single-Family Residential, Multi-Family Residential	
	East	Vacant Land, Multi-Family Residential, Single-Family Residential	
	West	Institutional (Church), Single-Family Residential	
What object was device secured to?	Sign Post (No Motor Vehicles Sign)		
Sidewalk Width	10'		
Buffer Width	N/A (Off-Road Shared-Use Path)		
Street Width	N/A (Off-Road Shared-Use Path)		
Parallel Parking	N/A (Off-Road Shared-Use Path)		
Landscaping or Trees	None		
Sidewalk Pavement Type	Concrete		
ADA Ramps	Yes		
Sidewalk Condition	Good		
Speed Limit	N/A (Off-Road Shared-Use Path)		
Street Lighting	No		
Street Traffic Volume	N/A (Off-Road Shared-Use Path)		
Transit	Nearby (Bus Stops 100' East on N. MacGregor and 200' West at Ennis/N. MacGregor)		
Shade	No		
Have counts been collected by H-GAC at this location before?	No		

- There tends to be higher usage on weekends than during weekdays.
- On weekdays, usage is highest in the morning (7:00 a.m. 9:00 a.m.). There is a less pronounced increase in usage in the evening (6:00 p.m. 8:00 p.m.).
- On weekends, usage is highest in the morning (8:00 a.m. 12:00 p.m.) and generally decreases as the day progresses.

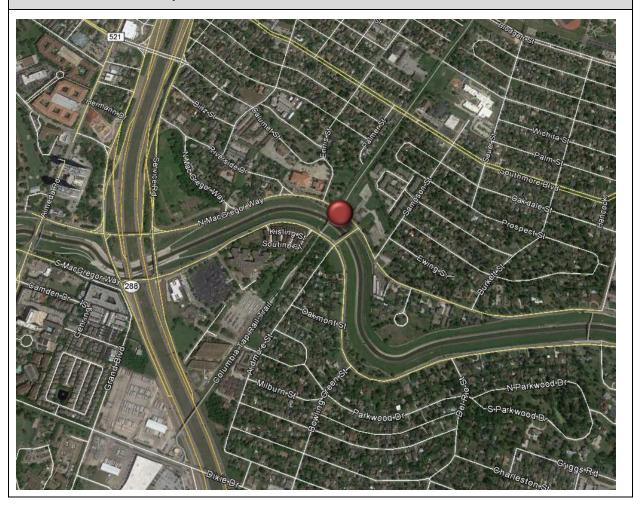




Image 13: Columbia Tap Trail Facing Northeast from N. MacGregor Way

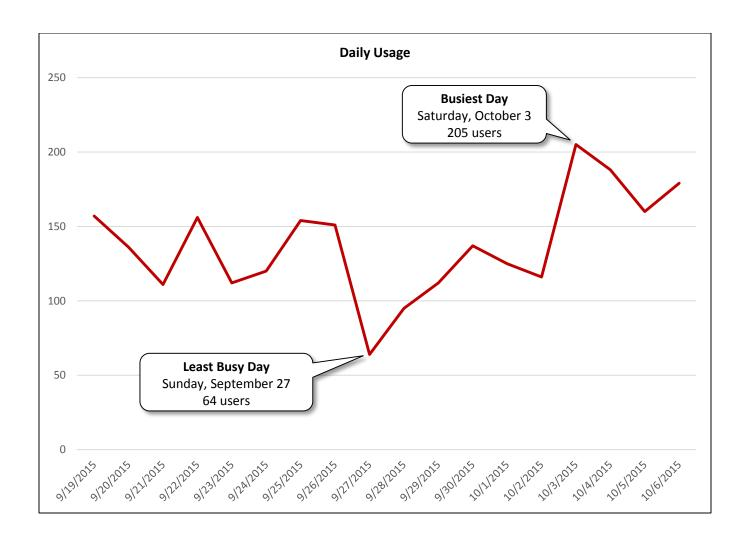


Image 14: Columbia Tap Trail Facing Southwest toward N. MacGregor Way

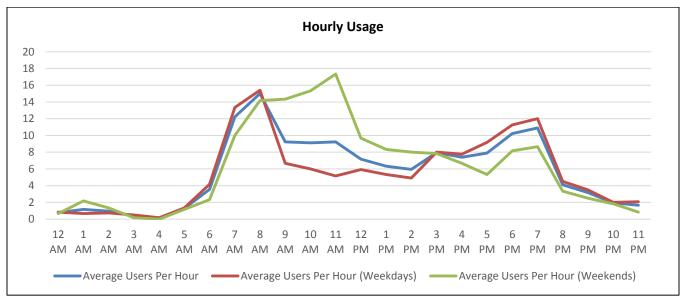
Daily Usage						
		Select Weather Data*				
Date	Users	High Temperature (°F)	Low Temperature (°F)	Precipitation (inches)		
Saturday, September 19, 2015	157	91	68	0		
Sunday, September 20, 2015	136	92	70	0		
Monday, September 21, 2015	111	92	73	Т		
Tuesday, September 22, 2015	156	92	72	0		
Wednesday, September 23, 2015	112	93	68	0		
Thursday, September 24, 2015	120	90	67	0		
Friday, September 25, 2015	154	93	71	0		
Saturday, September 26, 2015	151	94	68	0		
Sunday, September 27, 2015	64	78	69	0.08		
Monday, September 28, 2015	95	76	70	0.12		
Tuesday, September 29, 2015	112	90	69	Т		
Wednesday, September 30, 2015	137	92	70	0		
Thursday, October 1, 2015	125	90	68	0		
Friday, October 2, 2015	116	84	60	0		
Saturday, October 3, 2015	205	84	55	0		
Sunday, October 4, 2015	188	84	56	0		
Monday, October 5, 2015	160	86	57	0		
Tuesday, October 6, 2015	179	89	65	0		

Total	2,478
Average Daily Usage	138
Average Daily Usage (Weekday)	131
Average Daily Usage (Weekend)	150

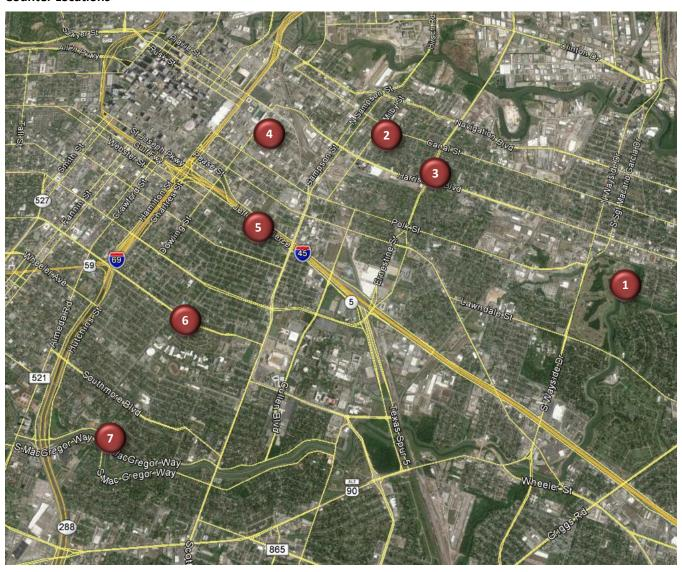
<sup>\*</sup>Weather conditions recorded at KHOU (Houston, TX).



Hourly Usage					
Time of Day	Average Users Per Hour	Average Users Per Hour (Weekdays)	Average Users Per Hour (Weekends)		
12:00 a.m.	0.8	0.8	0.7		
1:00 a.m.	1.2	0.7	2.2		
2:00 a.m.	0.9	0.8	1.3		
3:00 a.m.	0.4	0.5	0.2		
4:00 a.m.	0.1	0.2	0.0		
5:00 a.m.	1.3	1.3	1.2		
6:00 a.m.	3.6	4.2	2.3		
7:00 a.m.	12.2	13.3	10.0		
8:00 a.m.	15.0	15.4	14.2		
9:00 a.m.	9.2	6.7	14.3		
10:00 a.m.	9.1	6.0	15.3		
11:00 a.m.	9.2	5.2	17.3		
12:00 p.m.	7.2	5.9	9.7		
1:00 p.m.	6.3	5.3	8.3		
2:00 p.m.	5.9	4.9	8.0		
3:00 p.m.	7.9	8.0	7.8		
4:00 p.m.	7.4	7.8	6.7		
5:00 p.m.	7.9	9.2	5.3		
6:00 p.m.	10.2	11.3	8.2		
7:00 p.m.	10.9	12.0	8.7		
8:00 p.m.	4.1	4.5	3.3		
9:00 p.m.	3.2	3.5	2.5		
10:00 p.m.	1.9	2.0	1.8		
11:00 p.m.	1.7	2.1	0.8		



#### **Counter Locations**



Counter	Location	Total Users	Average Daily Usage
1	Brays Bayou at Gus Wortham Golf Course	2,174	121
2	Harrisburg Trail at Drennan Street	1,965	109
3	Harrisburg Trail at Lockwood Drive	1,528	153
4	Columbia Tap Trail at Live Oak Street	4,246	236
5	Columbia Tap Trail at Webster Street	2,096	116
6	Columbia Tap Trail at Alabama Street	8,429	468
7	Columbia Tap Trail at North MacGregor Way	2,478	138

Note: Counter #3 was only deployed September 19, 2015 through September 28, 2015. The other counters were deployed from September 19, 2015 through October 6, 2015.

#### **Participants**

Houston-Galveston Area Council: Pedestrian-Bicyclist Planning www.h-gac.com/go/pedbike

City of Houston: Parks and Recreation Department http://www.houstontx.gov/parks/HPARD-Home-Page

City of Houston: Public Works and Engineering Department

http://www.publicworks.houstontx.gov/home

Texas Transportation Institute http://tti.tamu.edu/