Regional Transit Coordination Subcommittee

October 14, 2021 9:30 AM



1. Introductions, Roll Call, and Certification of Quorum

2021 Regional Transit Coordination Subcommittee

Nominated Position	Primary-Name	Organization	Alternate-Name	Organization		
Local Government	Monique Johnson	City of Sugar Land	Krystal LaStrape	City of Sugar Land		
Local Government	Melissa Lanier	Cleveland Chamber	David Douglas	Liberty County		
Local Government	Sharon Moses-Burnside	City of Houston-Planning	Katrina Bayer	City of Houston		
Business Interests	Elizabeth Whitton, AICP	Energy Corridor	Tandelyn Weaver	Lift Fund/TIRZ 9 South Post Oak		
Citizens Interests	Alan Watkins	Houston Housing Collaborative	Angela Cox	Houston Habitat for Humanity		
Social Services/HHS	Deborah Moore	City Of Houston Health Dept.	Paula Johnson	City of Houston Health Dept. (Aging)		
Social Services/HHS	Jason Jones	Houston Center for Independent Living	Chamane Barrow	Houston Center for Independent Living		
Social Services/HHS	Cornelius Blackshear	United Way of Greater Houston	Halley Goldstein	United Way of Greater Houston		
Social Services/HHS	Dave Lewis	Harris County Veteran Services	Jason Williams	Harris County Veteran Services		
Transit Agency	Sarah Coulter	The Woodlands Township	Ruthanne Haut	The Woodlands Township		
Transit Agency De'Andre Guin		City of Conroe	Shawn Johnson, MPA	City of Conroe		
Transit Agency Perri D'Armond		Fort Bend County	Yvette Maldonado	Fort Bend County		
Transit Agency Vernon Chambers		Harris County	Ken Fickes	Harris County		
Transit Agency	Shain Eversly	METRO	Rachael Die	METRO		
Transit Agency	Taslima Khandaker	Brazos Transit District	Sarah Santoy	Brazos Transit District		
Transit Agency	Claudia Wicks	Colorado Valley Transit	Antonio Salazar	Colorado Valley Transit		
Transit Agency	Sean Middleton	Gulf Coast Transit District	Ted Ross	Gulf Coast Transit District		
Transit Agency	James Oliver	Island Transit	Vacant			

TOTAL: 18

Ex-Officio	Travis Madison	TxDOT- HOU	Brenda Bustillos	TxDOT-HOU	
Ex-Officio	Arnold Vowles	TxDOT- BMT	Rawetts Baaheth	TxDOT-BMT	



Meeting Agenda

- 1. Introductions, Roll Call, and Certification of Quorum (9) Perri D'Armond, Fort Bend County Transit, Chair
- 2. Public Comments
- 3. Action Items:
 - 3.1 Approval of RTC Subcommittee Meeting Minutes of July 8, 2021
- 4. Information Items:
 - 4.1 Regionally Coordinated Transportation Plan Workgroup Update Sandy Klanfer, H-GAC
 - 4.2 Regional Transit Connectivity (Workgroup Update Thomas Gray, H-GAC
 - 4.3 Survey of Effects of Coronavirus Pandemic on Regional Transit Providers Thomas Gray, H-GAC
 - 4.4 ConnectSmart Update Brenda Bustillos, TxDOT
 - 4.5 Transportation Improvement Program (TIP) Update Adam Beckom, H-GAC
 - 4.6 Commuter and Transit Pilot Update Alan Rodenstein, H-GAC
 - 4.7 Pearland Transit Study Alan Rodenstein, H-GAC
 - 4.8 Liberty County Mobility Study Update Thomas Gray, H-GAC
 - 4.9 Southeast Harris Regional Study Update Thomas Gray, H-GAC
- 5. Agency Reports (5 minutes or less each)
- 6. Adjourn

The Regional Transit Connectivity Workgroup will meet immediately following this meeting.



2. Public Comments

Please click the small "hand" icon at the bottom of your screen to raise your hand in order to be recognized to speak.



3.1. Action Item - Approval of RTC Subcommittee Meeting Minutes of July 8, 2021

(The July 8, 2021 meeting minutes are contained in the subcommittee packet posted in the chat box)



4.1. RCTP Workgroup Update

Sandy Klanfer, H-GAC Staff





REGIONALLY COORDINATED TRANSPORTATON PLAN WORKGROUP UPDATE



Contents

- Project Overview
- Project Updates
 - Provider Inventory
 - Needs Assessment
 - Gaps Analysis
 - Outreach
- Future Project Phases



Project Overview

- RCTP required to be updated every five years
- Covers 8-county MPO region plus five additional rural counties
- Emphasis on transit and coordination gaps





Provider Inventory

- Draft Provider Inventory is now complete
- Provider survey response rate was very low
 - Made repeated efforts to reach providers
 - · Many providers have temporarily or permanently ceased operations
- Public transit agencies are happy with the current level of coordination, while for-profit providers are not, and nonprofit providers have mixed opinions

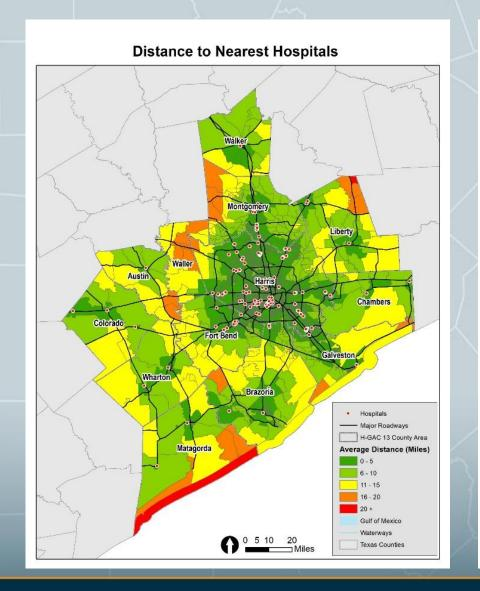


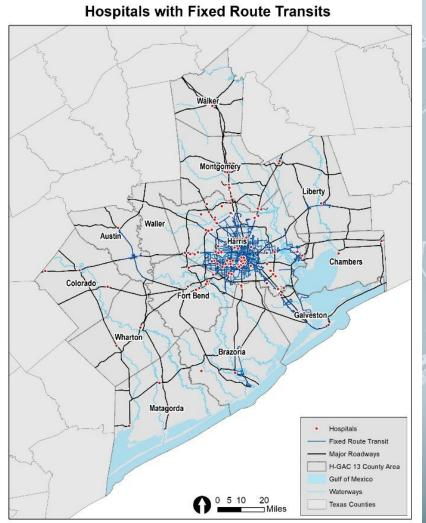
Needs Assessment

- Needs Assessment is nearing completion, undergoing internal review
- Performed a variety of different analyses to understand the region's transportation need:
 - Demographic
 - Current Transit Availability
 - Access to Jobs and Healthcare
 - (pre-COVID) Travel Flows
 - Projected Future Growth
 - Feedback from Public Outreach



Needs Assessment







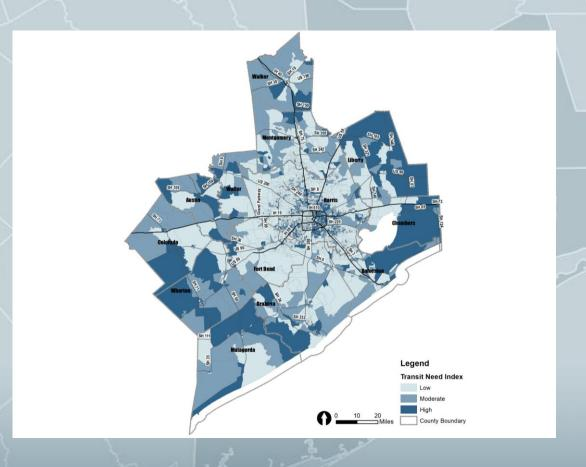
Gaps Analysis

- Gaps Analysis is nearing completion
- Builds on work done in the Needs Assessment
 - Where is need not being met?
 - Spatial Gaps
 - Temporal Gaps
 - Information Gaps
- Also incorporates feedback from public outreach process



Transit Need and Access

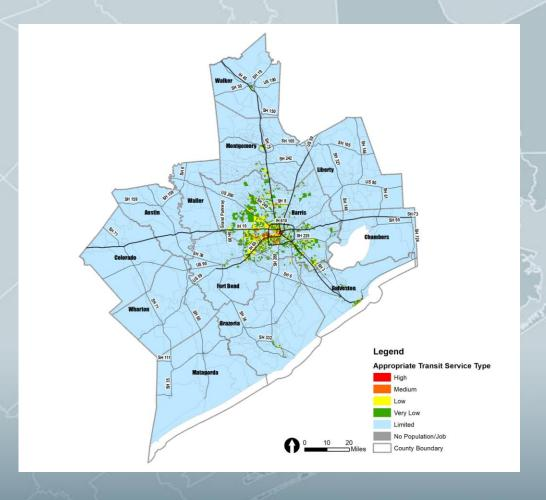
- Transit Need Index
- Based on several factors:
 - Population Density
 - Poverty
 - Zero-car Households
 - Seniors
 - Persons with Disabilities
 - Students
- Each factor weighted differently for urban and rural areas





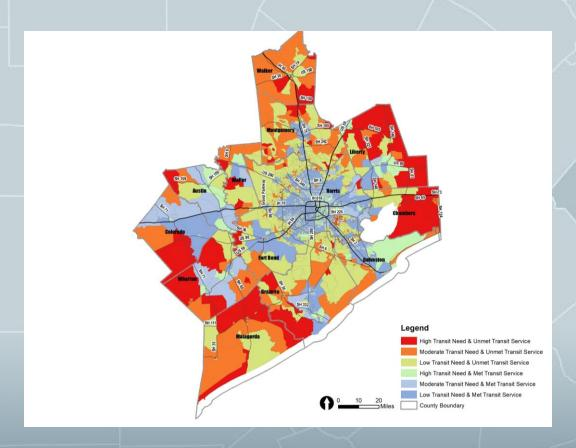
Transit Need and Access

- Categorized required level of service based on H-GAC Regional Transit Framework Study
 - Level of service based on population and employment density
 - Denser areas require higher capacity and higher frequency services





Transit Need and Access



- Areas of high unmet transit need in both urban and rural parts of the region
- Transit need in region's core more likely to be met than transit need in outlying areas
- Solutions are not one-size-fits-all



Public Outreach

- Public Outreach Phase I is complete
 - Virtual Interactive Events
 - Survey
 - Mapping Activity
- Public Outreach Phase II starts next week
 - Focus Groups
- Public Outreach Phase III will take place in early 2022
 - Present draft recommendations at public meetings



Phase I Outreach Takeaways

- Even people who don't use transit, care about transit:
 - Nearly half of survey respondents reported never using public transit
- People in the region want high-quality public transit, but don't believe they currently have it
- "Information Gaps" are region-wide barriers to transit use
- Other notable barriers to transit use:
 - Nonexistent/inconvenient service
 - Infrequent service
 - Unreliable service
 - Lack of transit amenities (e.g. shelters)



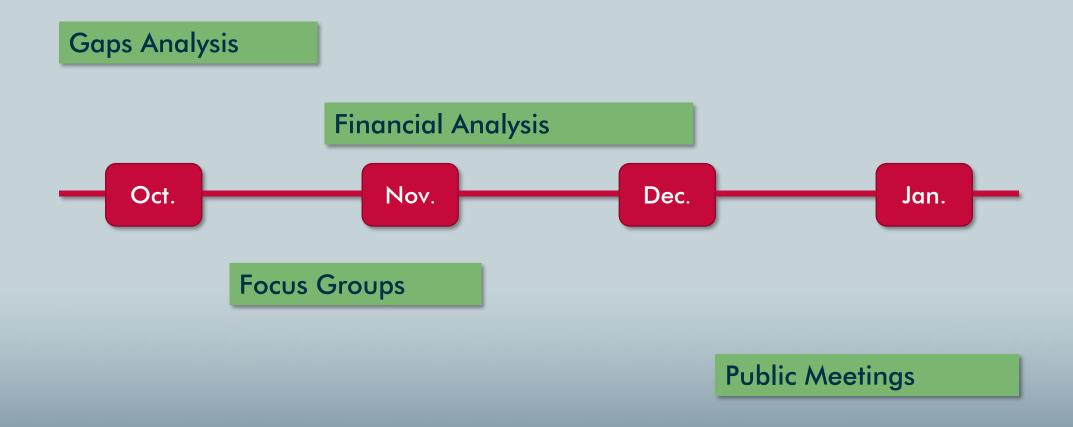
Focus Groups

- October 18-27
- Deepen insights from first round of outreach
- Recruiting with help from internal/external partners
- Moderated by trained H-GAC staff

- Persons with disabilities
- Seniors (65+)
- Low income
- LEP
- Students
- Veterans
- Workforce
- General Public



What's Next?





Questions?

Sandy Klanfer Sanford.Klanfer@h-gac.com



4.2. Regional Transit Connectivity Workgroup Update

Thomas Gray, H-GAC Staff



4.3. Survey of Effects of Coronavirus on Regional Transit Providers Update

Thomas Gray, H-GAC Staff



August 2021 Fixed Route Ridership

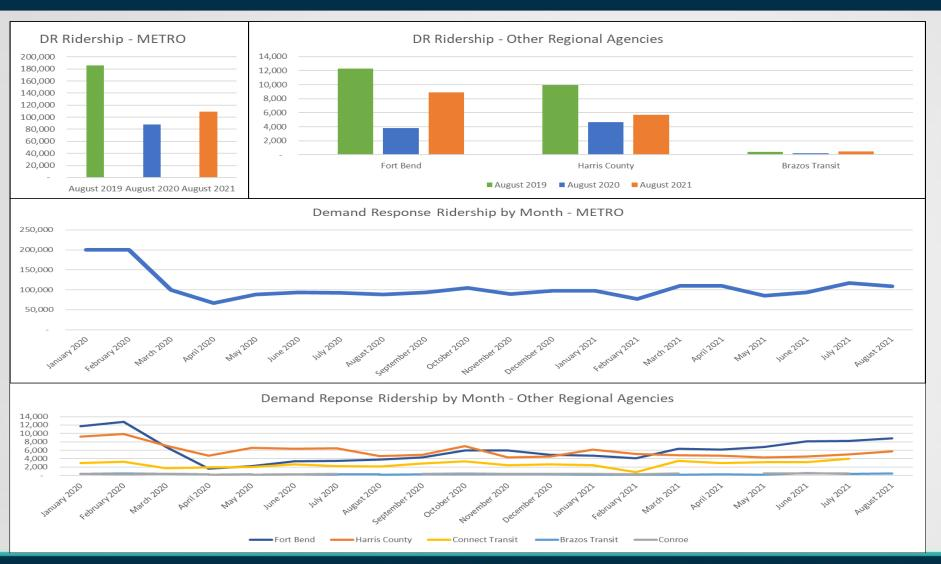


54% of Aug 2019 ridership

117% of Aug 2020 ridership



May 2021 Demand Response Ridership



(Includes ADA Paratransit)

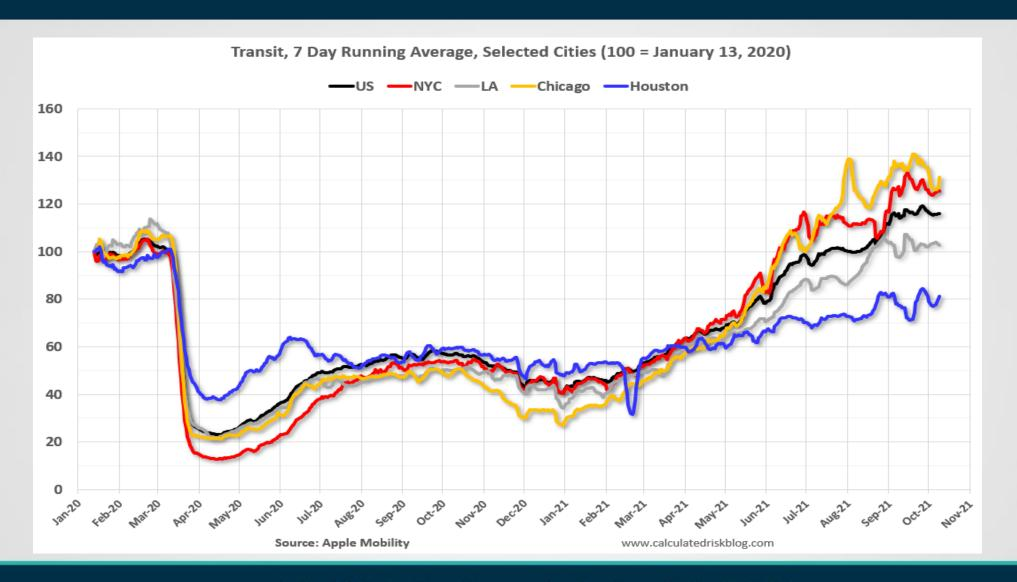
- 59% of Aug 2019 ridership
- 125.5% of Aug 2020 ridership



May 2021 Mitigation Measures

N	Mitigation Measures Taken to Reduce Spread of Coronavirus								
		METRO	Fort Bend	Harris County	The Woodlands	Connect Transit	Brazos Transit	Island Transit	Conroe
	What specific measures has your agency taken to reduce the spread of Coronavirus? Check all that apply:								
	Temporarily suspended fare collection						YES		
	Required bus boarding by rear doors only								
	Taped off seats on buses to ensure social distancing for passengers					YES			YES
	Enforced lower capacity restrictions (e.g. "half-full") on buses and vans					YES			
	Trained employees on proper hygiene and social distancing techniques	YES	YES	YES		YES		YES	YES
	Required operators to wear Personal Protective Equipment, such as masks and gloves	YES	YES	YES	YES	YES	YES	YES	YES
	Provided information about proper hygiene and social distancing techniques to patrons (e.g. signs or flyers on buses)	YES	YES		YES	YES	YES		YES
	Enhanced and/or more frequent cleaning/disinfection of buses and vans	YES	YES		YES	YES	YES	YES	YES
	Required passengers to wear masks or face coverings while riding	YES	YES	YES	YES	YES	YES	YES	YES
	Enhanced and/or more frequent cleaning/disinfection of passenger facilities (bus stops, park and rides, light rail stations, etc.)	YES				YES		YES	
	Installed plastic shields to separate operators from riders	YES					YES	YES	YES
	Modified air filtration in vehicle HVAC systems (e.g. installation of HEPA air filters)				YES				
	Other (please specify) ¹					YES			
me	In August 2021, did your agency make any changes to its Coronavirus reduction measures (e.g. resume fare collection, add or eliminate barriers between drivers and passengers, change vehicle capacity limits, etc.)? If so, please briefly explain: ²								

Apple Mobility Trends - Transit





4.4. ConnectSmart Update

Brenda Bustillos, TxDOT

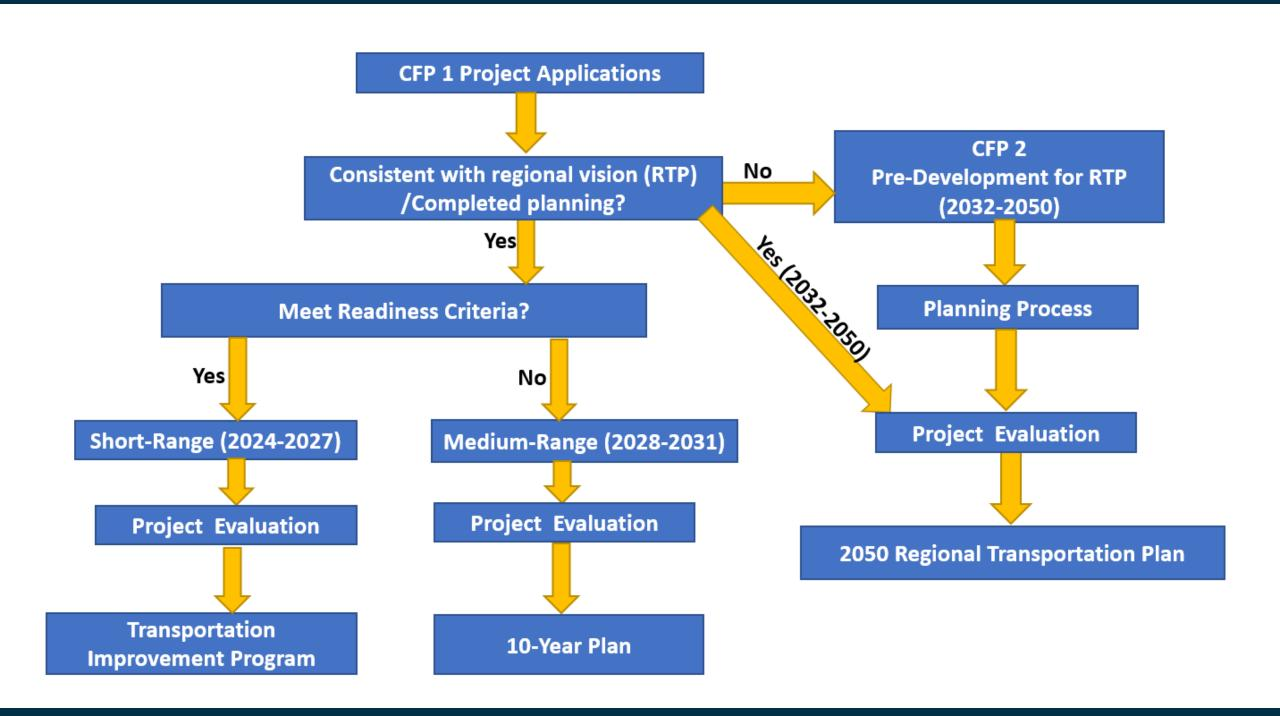


4.5 TIP Update

Adam Beckom, H-GAC Staff







Call for Projects - Process

- Call for projects for
 - Short-range: Begin construction within 5 years (2024-2027)
 - Medium-range: Begin construction within 6-8 years (2028-2031)
 - Predevelopment for RTP (long-range projects)
- Application process in two phases
 - Phase 1 (Pre-application)
 - Phase 2 (Application)
- Phase 1 (Pre-application) (30 days submission period)
 - Screening criteria for consistency with regional vision (RTP)
 - Project readiness (project development) Criteria



Call for Projects – Consistency with Regional Vision

- Screening criteria for consistency with regional vision (RTP)
 - Is the proposed project listed in the 2045RTP?
 - Was the project listed in any other regional or local plans?
 - Did the project go through any public review?
 - Does the project have jurisdictional support?

- Project readiness criteria for short-range (begin construction within the next 5 years) (federal funding requests for construction phase only)
 - Environmental clearance complete (for EA or EIS required projects), or underway to be completed at least 24 months prior to anticipated letting
 - For Categorical Exclusion (CE) projects at least 12 months prior to anticipated letting



Call for Projects – Readiness Criteria

- ROW acquisition complete, or underway to be completed at least 24 months prior to anticipated letting
- Utility coordination and agreements complete, or underway to be completed at least 12 months prior to anticipated letting
- Utility relocation may continue after project is let
- If required must have Army Corps of Engineers permits approved
- If required must have executed railroad agreements
- If proposed projects cannot meet any of the project readiness criteria will be considered medium range projects.



Call for Projects - Process

- Projects consistent with regional vision and project development phases are complete or soon to be completed will compete with other to short range projects (2024-2027)
- Projects consistent with regional vision and have not begun project development phase will compete with other medium range projects (2028 -2031)
- Sponsors may request federal funds for all project phases. Projects that are scheduled to begin construction in medium range may request project development phases to be scheduled in short range.
- Long range projects (2032-2050) that did not complete pre-planning will advance to project predevelopment planning



Call for Projects - Process

- Phase 2 (Application) (45 days submission period)
 - Benefits calculation templates
 - Safety, Delay, Emissions
 - Planning factors
 - Major Investments, Expand, Manage, Maintain, and Active Transportation



Call for Projects Schedule

Task	Short and medium range (2024- 2027 or 2028-2031)	Pre-development planning program for 2050RTP (2032-2050)	
Pending Selection Criteria Questions	October 2021		
Funding Discussion	November 2021		
Readiness Program	December 2021		
TAC/TPC Information	February 2022		
TAC/TPC Action	March 2022	April - September 2022	
Release Call Phase 1 (pre-application) (30day)	End of April 2022		
Phase 1 Evaluation	May 2022		
Start Call Phase 2	June 2022		
Submission deadline (45 days)	July 2022		
Phase 2 Evaluation	August/September 2022		
TAC/TPC Information	November 2022	January 2023	
TAC/TPC Action	December2022	February 2023	
RTP Deadline		April 2023	

4.6. Commuter and Transit Pilot Project Update

Alan Rodenstein, H-GAC Staff





CMAQ Update

- Congestion Mitigation Air Quality (CMAQ) Program in place for over 20 years
- Instrumental in starting park and rides throughout region
- Has slowed its growth in recent years
- Most recent Call for Partners (2018) has not resulted in an executed contract



2018 Call for Partners

- Most flexible of calls in program's history
- Did not require consultant analysis
- Allowed full 80% compensation for all three years or five years of project
- Simplified greatly emissions analysis and process
- Encouraged innovative projects that were non-commuter or suburb to suburb



Ongoing Developments

- Initial interest was promising five applications, three accepted
- Only two decided to enter into contract; both were delayed (COVID and other factors)
- Strong interest from numerous other potential sponsors, however this has not led to any additional applications



Why?

- Sharp decline in commuter ridership and vehicles used as a result of COVID
- Inability to receive funding after three years of CMAQ
- Lack of capital funds for vehicles currently available
- Development needs for innovative service and speed of CMAQ funding
- Technical ability to complete CMAQ application



CMAQ Future

- Current Request for Applications Closes August 31, 2022
- Opportunity to reevaluate the guidelines for the CMAQ
 Commuter and Transit Pilot Project
- Suggestions and input will be welcomed
- Application Training is tentatively scheduled for January 2022 for those interested in applying



4.7. Pearland Transit Study Update

Alan Rodenstein, H-GAC Staff

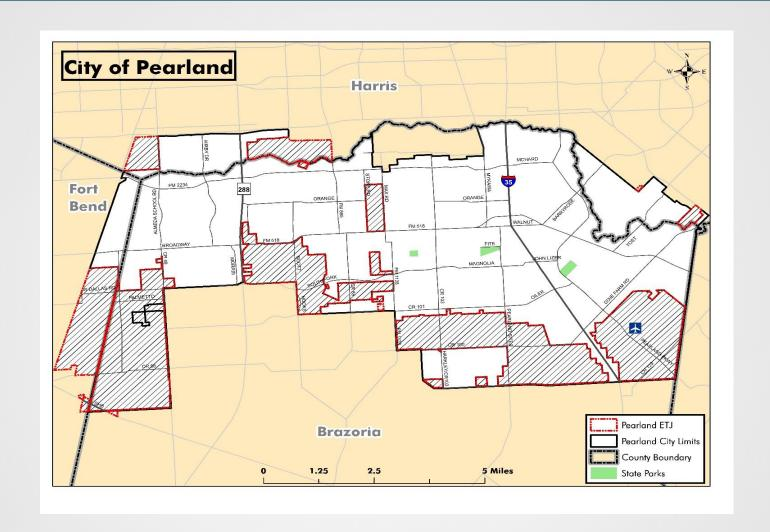




Pearland Background

- Rapidly growing suburban city of immediately south of Houston
- Challenged to provide commuter bus service, especially in SH 288 and SH 35 corridors
- Very limited community service
- Pearland Prosperity Committee wants to develop Pearland transit mobility services
- H-GAC and City of Pearland met to develop scope and Memorandum of Understanding (MOU) to start project in June 2021

Pearland and ETJ





The Transit Needs Assessment Approach

- Study will be entirely conducted by H-GAC
- Start with strong technical study
- Robust public outreach (similar to other current studies)
- Surveys, outreach through our online engagement platform
- Develop alternatives and preferred approach (recommendations)
- Prepare final report by end of 2022



Kickoff Meeting - Steering Group

- High level of engagement and interest
- Discussed more emphasis on highlighting the benefits of transit services
- Overview of scope and goals and objectives with some changes
- Strong regional transit presence



Scheduled Next Steps

2021

- Fall Existing Conditions Review
- Late Fall—Interactive Internet Site Functional
- Late Fall Development of Community Survey

2022

- January First Technical Memoranda
- February First Round of Public Meetings
- Completion of Project by end of 2022



4.8. Liberty County Mobility Study Update

Thomas Gray, H-GAC Staff



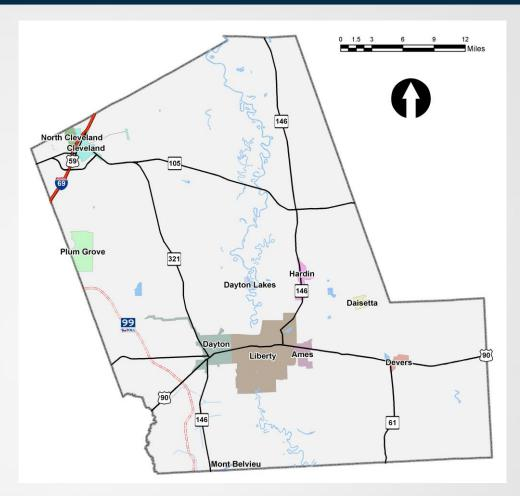


Project Overview – Purpose and Study Area



Conduct a study and develop a Comprehensive Mobility Plan for Liberty County:

- Analyze existing transportation network
- Consider existing and future land use and growth scenarios
- Recommend improvements for transportation for residents, businesses and visitors
- Individual assessments for Cities of Cleveland, Dayton, and Liberty





Steering Committee



Liberty County Engineer's Office	David Douglas	County Engineer	
City of Cleveland	Robert Pennington	City Manager	
City of Dayton	Kimberly Judge	Assistant City Manager / Director of Development Services	
Dayton EDC	Ann Miller	EDC Director	
City of Liberty	Tom Warner	City Manager	
	Chris Jarmon	Assistant City Manager	
TxDOT	Lisa Collins	TxDOT Beaumont District	
TxDOT	Jeffrey English	TxDOT Houston District	



Thoroughfare Recommendations

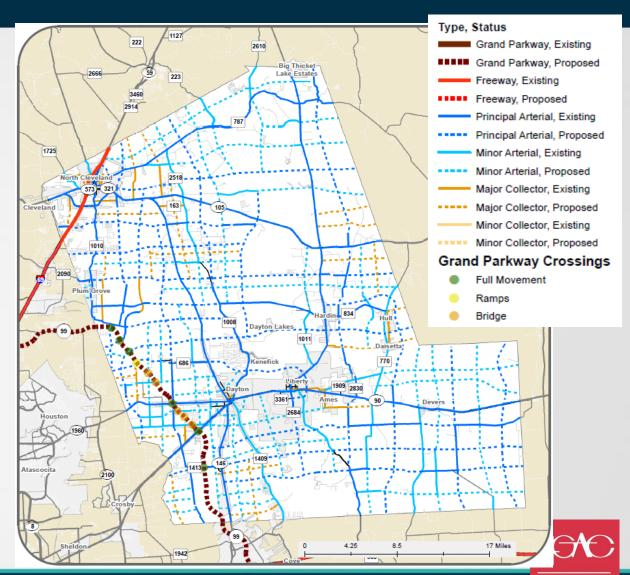
Ultimate recommendation: Update Thoroughfare Plan through legal process

Inputs

- Existing Liberty County Thoroughfare Plan
- Barriers and limitations
- Existing adjacent Thoroughfare Plans

Focus Areas

- Locations without connectivity
- Grand Parkway access



Dayton Bypass Alternatives



	1	2	3
Length	4.62 mi	4.58 mi	6.18 mi
Bridge	.34 mi	.24 mi	.44 mi
Cost	\$34 M	\$32 M	\$41.6 M
Residences	4	7	4
Commercial	6	10	0



Policy / Practice Recommendations

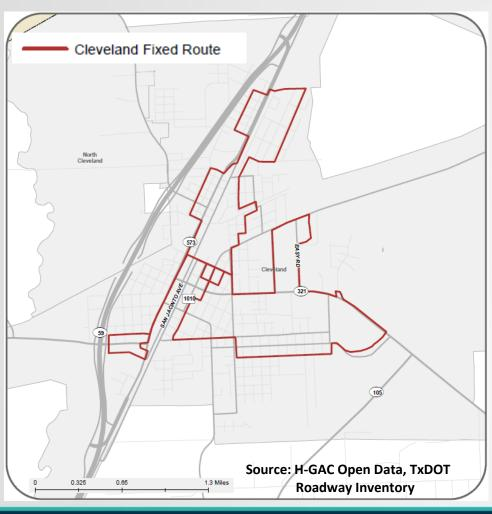
- Submittal requirements
 - Require a plat for all subdivisions
 - General Plan submittal for all contiguously-owned property
 - Digital submission process
 - Revise the plat submittal checklist
- General subdivision requirements
 - Common platting regulations / general street requirements
 - o Points of access, block length, curve requirements, ROW widths, etc.
 - Consistent provisions for requiring ROW dedication for properties along MTP
 - Adopt Dayton's current sidewalk requirements
- Create roadway and utility Design and Construction standards
- Adopt Liberty County regulations and standards; can apply more restrictive requirements if desired



Transit Summary



City of Cleveland



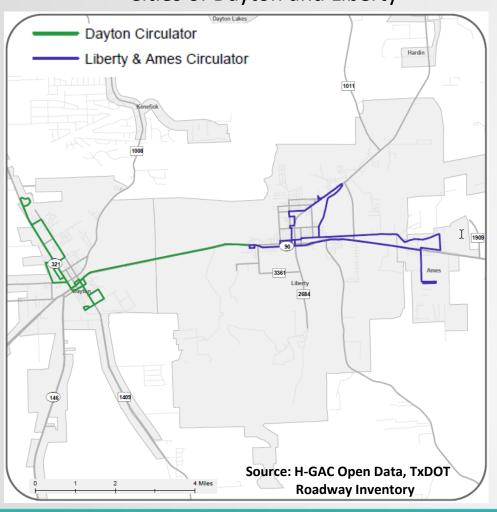
- Cleveland one fixed route; headways are one hour
- Dayton / Liberty one fixed route circulates between cities four times per day
- BOTH no established bus stops (flagged rider system)
- BTD considering more on-demand services



Transit Summary



Cities of Dayton and Liberty

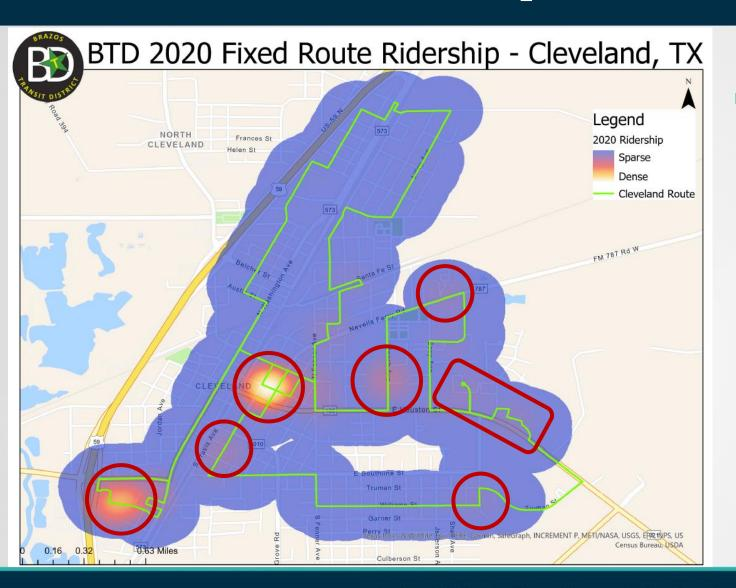


- Cleveland one fixed route; headways are one hour
- Dayton / Liberty one fixed route circulates between cities four times per day
- BOTH no established bus stops (flagged rider system)
- BTD considering more on-demand services



Transit Summary





- Transit activity near:
 - Shopping centers
 - Schools
 - Senior housing / apartment complexes



Transit Recommendations

Build basic passenger facilities at high-ridership stops

- Pads, signage, shelters, sidewalks
- Prioritize according to BTD boarding and alighting data

Plan for a Park and Ride facility in Dayton

- Ideally close to intersection of Grand Parkway and US 90
- Could serve downtown Houston and Texas Medical Center

Publish GTFS data for BTD services in Liberty County

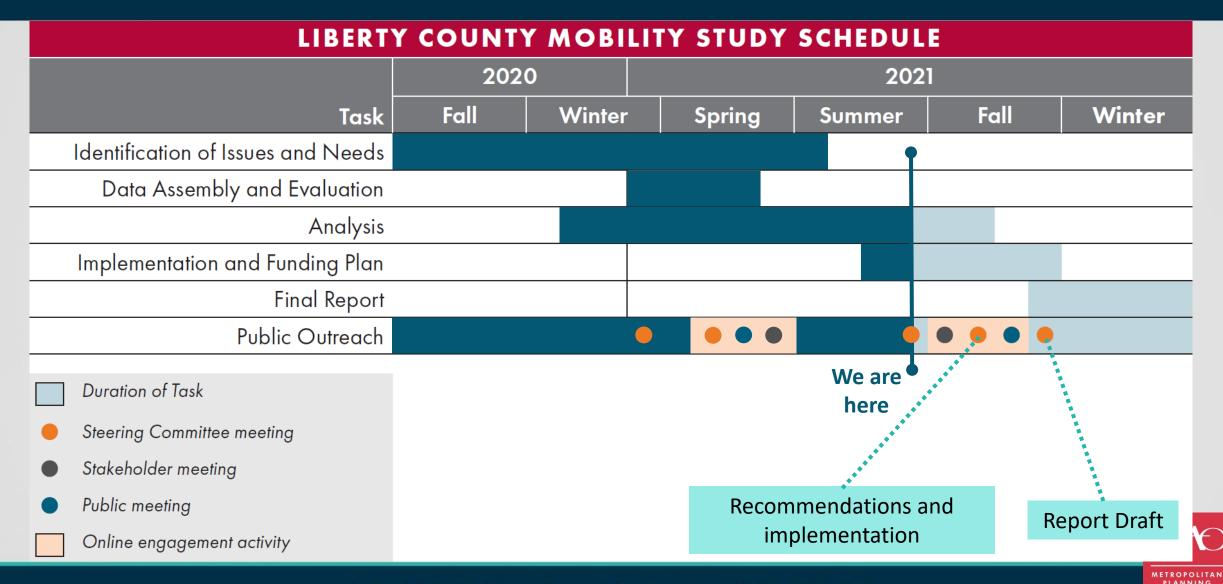
Makes service information more accessible for users

Identify additional funding sources to provide local match

This is a region-wide problem that is difficult to solve



Next Steps



ORGANIZATION

Thank You!



For More Information:

- www.engage.h-gac.com
- Thomas Gray, AICP
 - Thomas.Gray@h-gac.com
- Allie Isbell, AICP
 - Allie.lsbell@h-gac.com

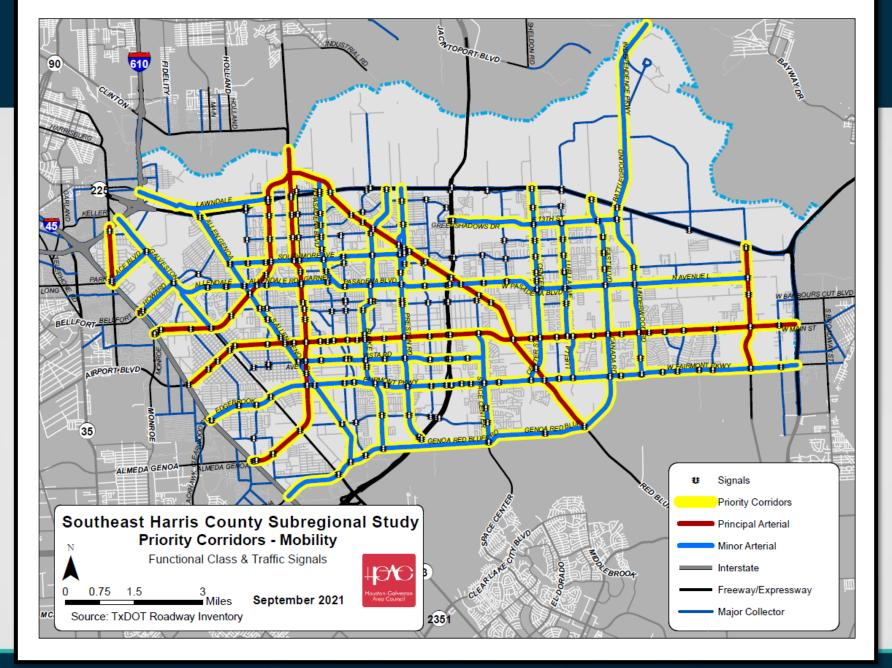


4.9. Southeast Harris Subregional Study Update

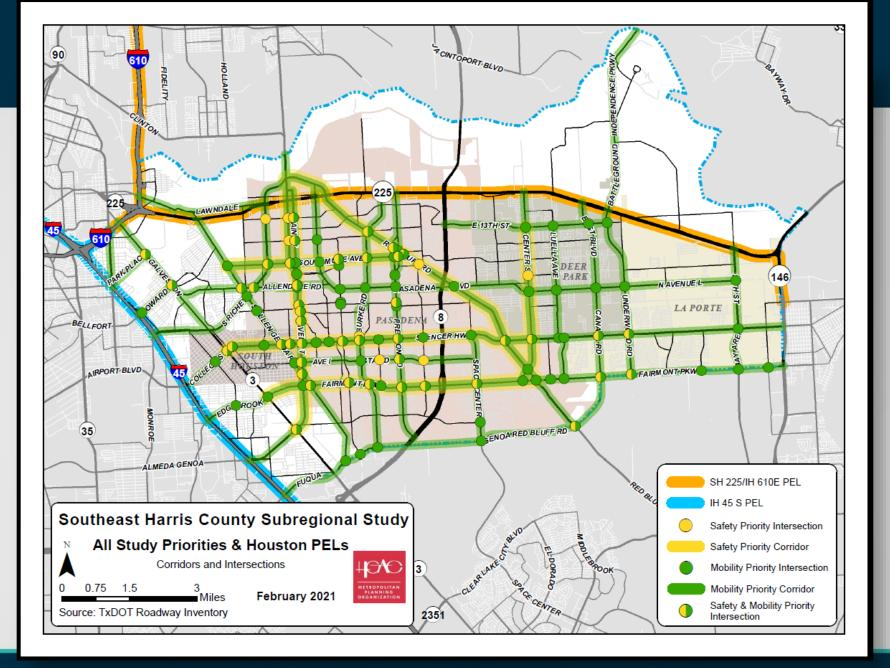
Mike Burns, H-GAC Staff











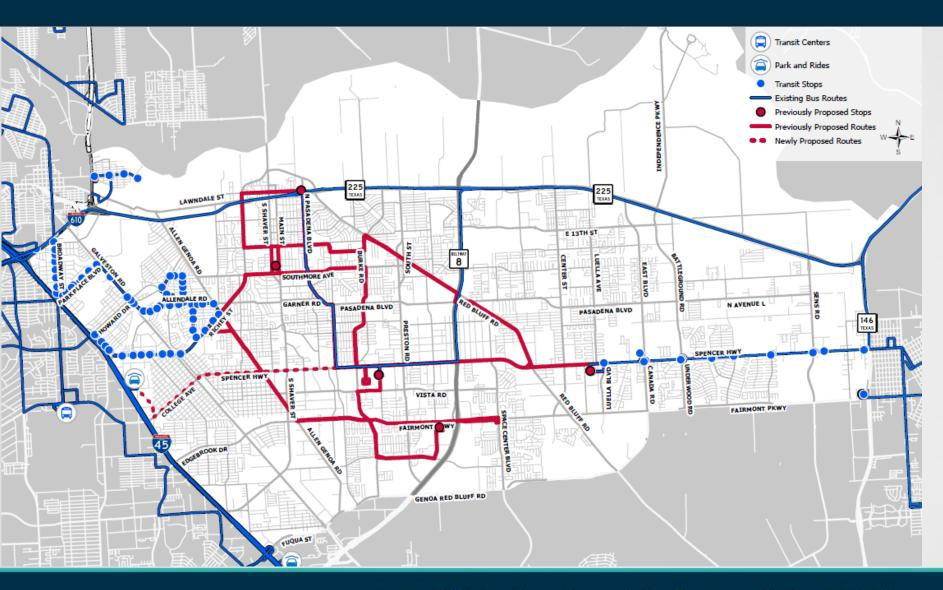


Introductions - Steering Committee

Representing	Name	Title
Port Houston	Bruce Mann	Director, Freight Mobility
Harris County	Bryan Brown	Senior Planner - Engineering Dept
Economic Alliance Houston Port Region	Chad Burke	President and CEO
City of Houston Public Works	Donald Buaku	Principal Planner
TXDOT	Jeffrey English	TxDOT
Gulf Coast Rail District	Katherine Parker	Executive Director
Harris County Transit	Ken Fickes	Director - Transit Services
Harris County Precinct 2	Milton Rahman	Director of Engineering
La Porte Police Dept	Sgt Bennie Boles	Police Sergeant
La Porte	Teresa Vazquez-Evans	Planning & Development Director
City of South Houston	Arthur Olivera	Street and Bridge
Deer Park	Adam Ballesteros	City Engineer
Pasadena	Sarah Benavides	Senior Assistant Director, Public Works
Harris County	Loyd Smith	ALTERNATE - Harris County
City of Houston Planning	Sharon Moses-Burnside	ALTERNATE - City of Houston



Transit Recommendations

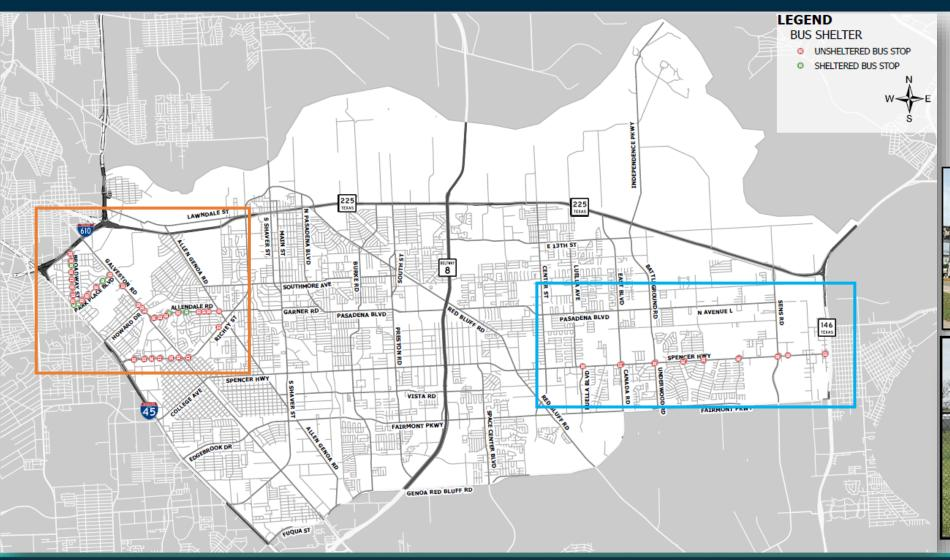


- Documents previous Harris County Transit recommendations
 - Completed using ridership data and public outreach
- Proposes one new connection to park and ride

Note: Feasibility study is recommended



Bus Stop Shelters

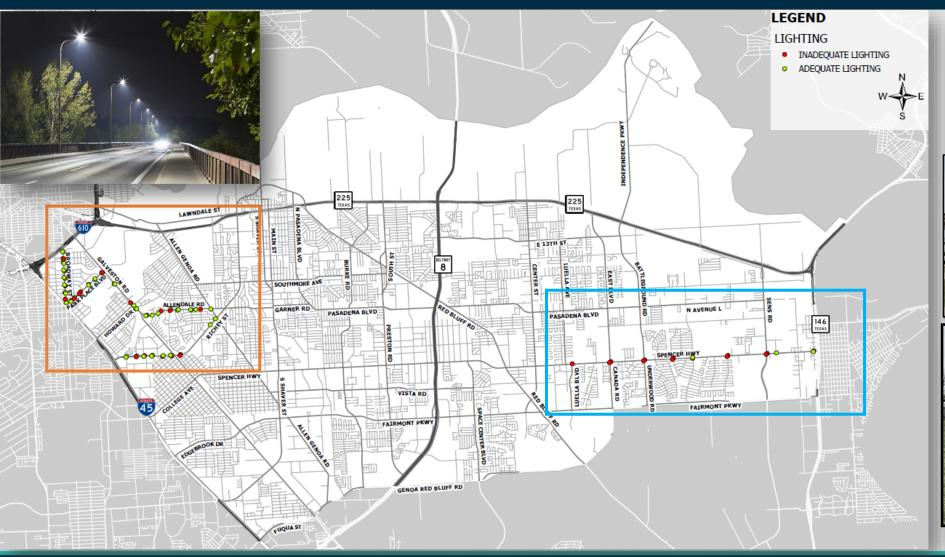


- Total Bus Stops 80
- Unsheltered 67 (84%)
- Sheltered 13 (16%)





Bus Stop Lighting Improvements



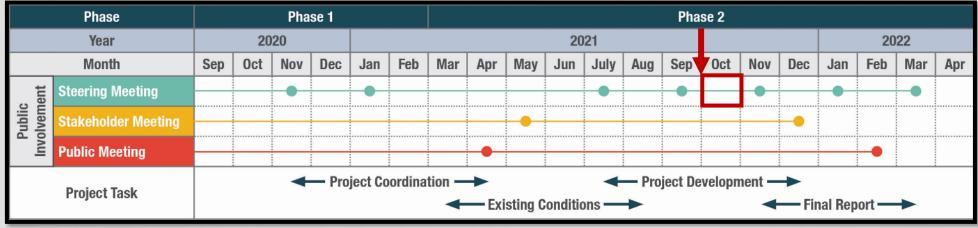
- Total Bus Stops 80
 - Inadequate 34 (43%)
- Adequate 46 (57%)





Schedule





- Follow Up Meetings
- H-GAC Modeling Results
- Revised Draft Improvements
- Steering Committee Review
- Stakeholder Meetings Part II
- Public Meeting
- Steering Committee Review

- Draft Final Improvements
- Steering Committee Review
- Final Improvements
 - Draft Report
 - Steering Committee Review
 - Final Report



Thank You!



For More Information:

- www.engage.h-gac.com
- Mike Burns, AICP
 - Mike.Burns@h-gac.com
- Allie Isbell, AICP
 - Allie.Isbell@h-gac.com



5. Agency Reports

(Please limit to five minutes or less per agency)



2022 Meeting Dates

- January 13
- April 7
- July 7
- October 6



Meeting Adjourned

RTC Subcommittee Staff Contacts:

Thomas Gray, Principal Planner, <u>Thomas.Gray@h-gac.com</u> Sandy Klanfer, Senior Planner, <u>Sanford.Klanfer@h-gac.com</u> Jamila Owens, Manager, <u>Jamila.Owens@h-gac.com</u>





Agenda

- 1. Welcome and Roll Call Vernon Chambers
- 2. Project Components Review METRO
- 3. Scope of Work for Initial Assessments *H-GAC with METRO*
- 4. Review Next Steps and Timeline H-GAC
- 5. Questions/Comments/Thoughts



Roll Call

Vernon Chambers, Harris County Transit	Perri D'Armond, Fort Bend Transit
Denise Wendler, METRO	Taslima Khandaker, Brazos Transit District
Reggie Brown, METRO	Ken Fickes, Harris County Transit
Ted Ross, Gulf Coast Transit District	Shawn Johnson, City of Conroe
Sarah Coulter, The Woodlands Township	James Oliver, Island Transit
Brenda Bustillos, TXDOT	Claudia Wicks, Colorado Valley Transit
Sharon Moses-Burnside, City of Houston	Ben Finley, H-GAC





Project Components



Project 1: Regional Data Management

Provides a single source of transit data to travelers throughout the Houston region by:

- Enabling regional members to create/manage their General Transit Feed Specification (GTFS) and GTFS real-time (GTFS-RT) feeds in a hosted solution
- Aggregating all participating member's GTFS, GTFS-RT, and GTFS-RT alert feeds
- Providing a regional multi-modal trip planning application that can simultaneously utilize multiple member's data

Project 2: Mobile Ticketing

Provides a Smartphone-enabled application that allows customers to securely purchase, store and use fares for the transit system on their mobile device.

- Provides for various types of passes based on agency needs
- Multiple payment methods: Credit card, ApplePay, GooglePay, PayPal and mobile wallets
- RideSponsor capabilities to distribute tickets and stored value
- Expansion to include regional partners



Project Components



Project 3: Automated Fare Collection System (AFCS)

Provides an account-based, open payment architecture with system interfaces based on Application Programming Interfaces (APIs)

Open architecture provides:

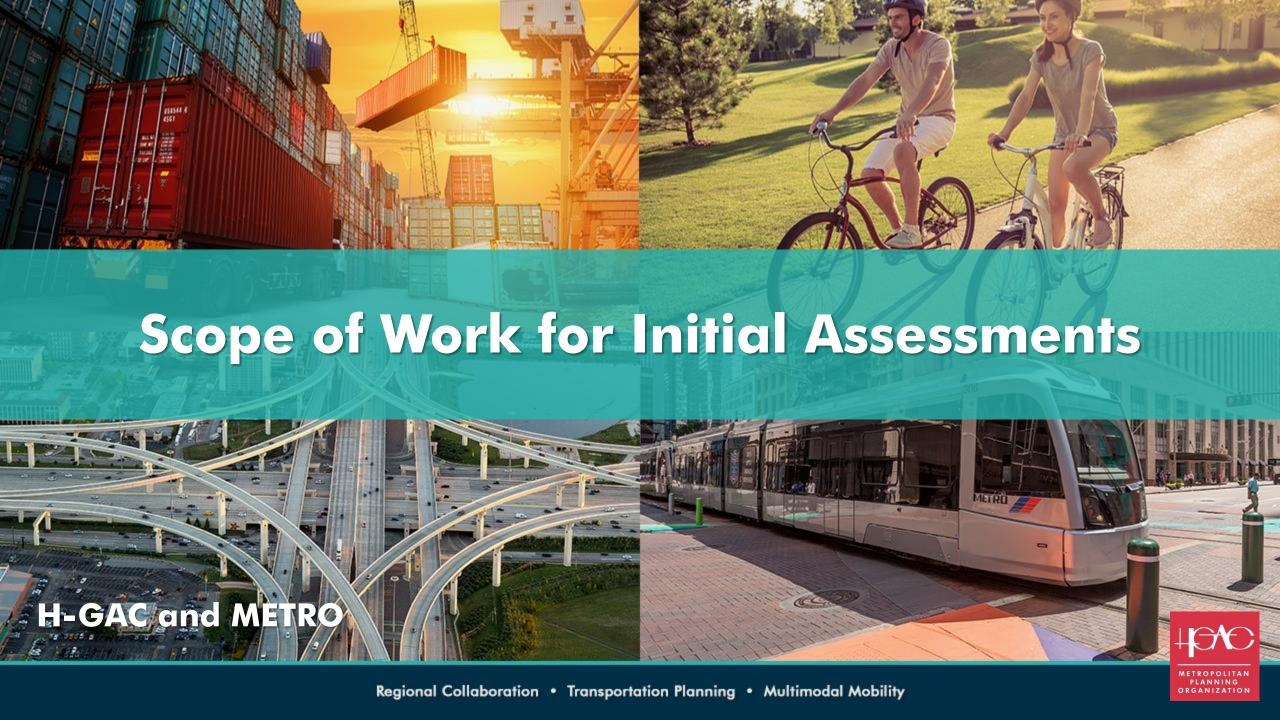
- Flexibility as technology and agency needs change in the future
- Capability to deploy various fare media types and front-end devices
- Variety of data formats and communications needed for fare sales, payment, media distribution, revenue processing, device management, customer service, etc.

Fare Policy: Fully supports current fare policies, plus future flexibility and scalability

Payment Types:

- Open Payments Customers will be able to pay fares directly using contactless bank cards without the need to purchase agency-issued media. Will also support paying fares using mobile devices running mobile wallet applications
- Closed-Loop Payments Customers will be able to use agency and third-party issued cards that are linked to closed-loop transit accounts to pay fares.

AFCS will include a new robust Retail Network allowing customers to purchase and reload accounts at numerous locations throughout the region



Scope of Work - Initial Assessments



Task 1: Regional Partner Mapping
Identify list of regional partners based on meetings with Metro internal stakeholders and with potential regional partners as needed.

Task 2: Regional Integration Business Plan

- a) Establish regional partner Business Plan with Metro, including a high-level strategy for cost and revenue sharing, software maintenance, security, any fare policy issues, and marketing.
- b) Establish regional partner baseline schedule that does not impact and is complementary to the METRO schedule
- c) Draft regional memorandum of understanding that can be used to codify the relationship between METRO and each potential partner

Task 3: Detailed Planning

- a) Meet with regional partners individually
- b) Document their current ticket sales and collection approach



Scope of Work - Initial Assessments



Task 4: Recommended Regional Integration Strategy

- a) Document recommended solution for each regional partner
- b) Meet collectively with regional partners to review interoperability approach
- c) Update, if required, Task 2 Regional Partner Business Plan and/or Regional partner baseline schedule

Task 5: Implementation

Develop an engineer's estimate to support regional integration





Next Steps and Timeline

October 2021

- Execute MOU
- Select Agency Project Managers
- Provide Feedback for Agency Agreements Boilerplate Language

November 2021

- Begin Initial Regional Assessments with Jacobs
- Begin Executing Agency Agreements

Future Dates TBD

- Additional Assessments based on Selections
- Implementation/Training/Ordering, As Needed
- Add Funding, As Needed



Questions, Thoughts, Comments







Contacts



- Workgroup Staff
- Sandy Klanfer, Senior Planner, <u>Sanford.Klanfer@h-gac.com</u>
- Thomas Gray, Principal Planner, <u>Thomas.Gray@h-gac.com</u>
- Jamila Owens, Manager, <u>Jamila.Owens@h-gac.com</u>
- METRO Staff
- Reggie Brown, Sr. IT Project Manager, <u>Reginald.Brown@ridemetro.org</u>
- Denise Wendler, VP and CIO, <u>Denise.Wendler@Ridemetro.org</u>
- Workgroup Chair
- Vernon Chambers, Assistant Director, Harris County Transit, <u>Vernon.Chambers@csd.hctx.net</u>

