

### What is H-GAC?



- Regional forum for cooperative action by local governments in 13-county region.
- Created by Texas, Functions Defined by State and Local Governments:
  - Transportation Planning
  - Area Agency on Aging (12 Counties)
  - Gulf Coast 911 District (8 counties)
  - Job Training (13 Counties)
  - HGACBuy; Energy Purchasing; SBA; and more



### **Metropolitan Planning Organization**

Designated in 1974

 8 counties, 120 local governments, ports

6.7 million residents

 Cooperative, Continuous, and Comprehensive Transportation Planning



#### **MPO Counties**

- Brazoria
- Fort Bend
- Waller
- Montgomery
- Liberty
- Chambers
- Galveston
- Harris



### Agenda



#### Agenda:

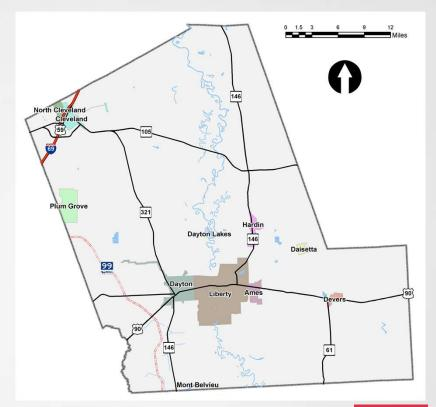
- 1. Introductions 5 minutes
- 2. Project Overview / Vision / Goals 5 minutes
- 3. Draft Recommendations 15 minutes
  - Online Tool
  - Comments Due May 25, 2022
- 4. Next Steps 10 minutes
- 5. Comments / Suggestions Remaining Time
- 6. Mark Up Maps / Online Tool Remaining Time



### **Purpose and Study Area**



- Analyze the existing transportation network
- Examine existing and future land use and growth scenarios
- Recommend ways to improve transportation mobility near-term and in the future

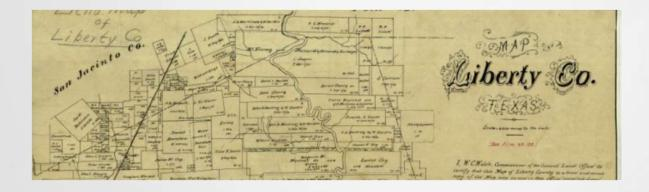




### Vision



The vision of the Liberty County Mobility Study is to address County needs through multimodal transportation, development, and economic policy, while meeting H-GAC's goals of mobility, safety, and enabling economic opportunity.





### Goals









## Schedule

	2020	)		2021			2022	
TASK	FALL	WINTER	SPRING	SUMMER	FALL	WINTER	SPRING	SUMMER
Identification of Issues and Needs							•	
Data Assembly and Evaluation								
Analysis								
Implementation and Funding Plan								
Final Report								
Public Outreach		•	• • •	•	•			•
DURATION OF TASK  STEERING COMMITTEE MEETING  PUBLIC MEETING								
ONLINE ENGAGEMENT ACTIVITY	STAKEHOLDER MEETING					WE ARE HERE		



# **Steering Committee**



Liberty County	Judge Jay Knight David Douglas				
City of Cleveland	Stacy Williams Angela Smith				
City of Dayton	Kimberly Judge Steve Floyd Ann Miller				
City of Liberty	Tom Warner Chris Jarmon				
TxDOT	Noel Salac Jeffrey English Lisa Collins				
H-GAC	Thomas Gray Allie Isbell				



#### Slide 9

**FM1** Feeney, Michael, 3/8/2022

# Stakeholders





**Business** 

**Schools** 













Government





### **Stakeholders**



Union Pacific Railroad & BNSF Railroad	Transportation
Brazos Transit District	Transportation
Liberty County Sheriff's Department	Law Enforcement
Local Police (Cleveland, Dayton, Liberty)	Law Enforcement
Texas Department of Parks and Wildlife	Law Enforcement/Environment
Cleveland Fire	Emergency
ISD (Cleveland, Tarkington, Dayton, Liberty, Hardin)	School Districts
Mayor of Plum Grove	Government
Port of Houston	Government
Chambers of Commerce (Greater Cleveland & Liberty-Dayton Area)	Business
State Farm Insurance & Liberty Pest Control	Local Business
Liberty-Dayton Regional Medical Center	Healthcare
Colony Ridge & Pelco Builders	Developers
Poole Realty Group	Real Estate
Cornerstone Church – Cleveland and Liberty	Faith

METROPOLITAN PLANNING ORGANIZATION

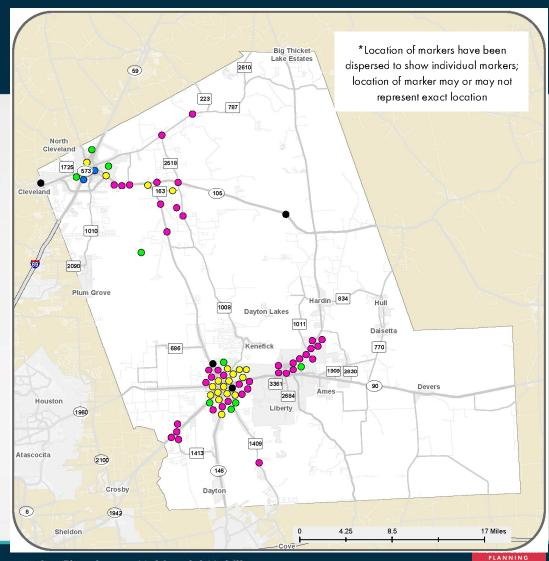
### **Public Input**

#### Online involvement from March 18 - June 1

Total visits: 587

#### Comment Map

- 74 pins placed
- Safety 54%
- Congestion and Delay 26%
- Access and Connectivity 12%
- Walking, Biking and Transit 3%
- Anything Else 5%



### Survey

#### 74% lived / worked in Liberty County for 11+ years

#### MORE IMPORTANT

Reduce congestion

Improve safety

Additional connections / alternate routes

Reduce delay at railroad crossings

Mitigate heavy truck traffic

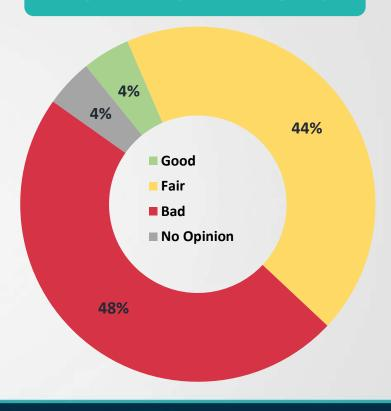
Make intersection improvements

Improve / expand walking and biking options

Improve / expand public transportation

**LESS IMPORTANT** 

#### **ROAD CONDITIONS**





### **Municipal Input**

#### Three Meetings:

- Cleveland
- Dayton
- Liberty
- **Engineering, Planning &** City Management Staff
- County Judge & Engineer













### City Meetings (Cleveland, Dayton, Liberty)

#### Key Points

#### Cleveland

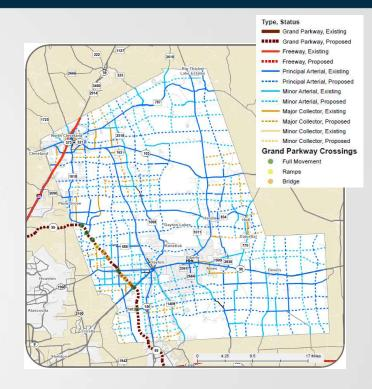
- Thoroughfare to pass through Plum Grove
- Connection from FM 2025 to Washington Avenue
- Railroad Crossing at Hanson is being closed

#### Dayton

- Grade-separation along Klemp Road to SH 321
- Revise alignments to serve Klemp Road extension
- New river crossing / more railroad crossings

#### Liberty

- FM 1011 to connect south
- East-west connection northeast of the City
- East-west connection Lakeland Drive to SH 146 Bypass







# **Dayton Bypass Alternatives**

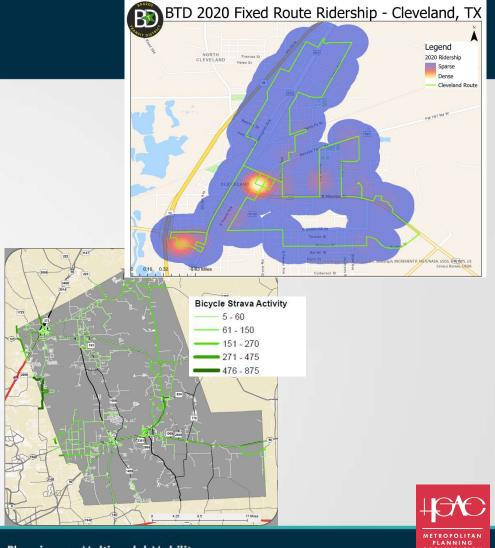


	1	2	3		
Length	4.62 mi	4.58 mi	6.18 mi		
Bridge	.34 mi	.24 mi	.44 mi		
Cost	\$34 M	\$32 M	\$41.6 M		
Residences	4	7	4		
Commercial	6	10	0		



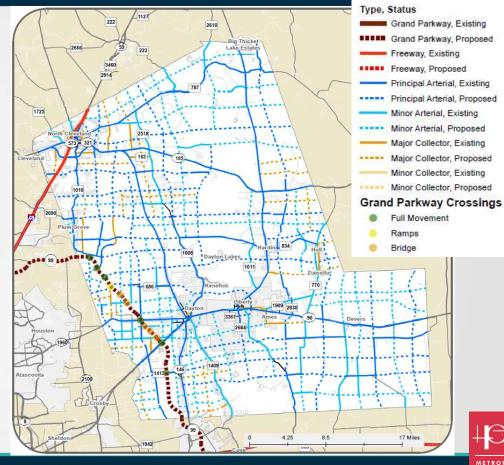
**Active Transporation** 

- Sidewalks Near:
  - Schools
  - Shopping Areas
  - Multi-Family Residential
- Park-and-Ride Lot Near US 90
- Future Dayton Transit Study



### **Thoroughfare Suggestoins**

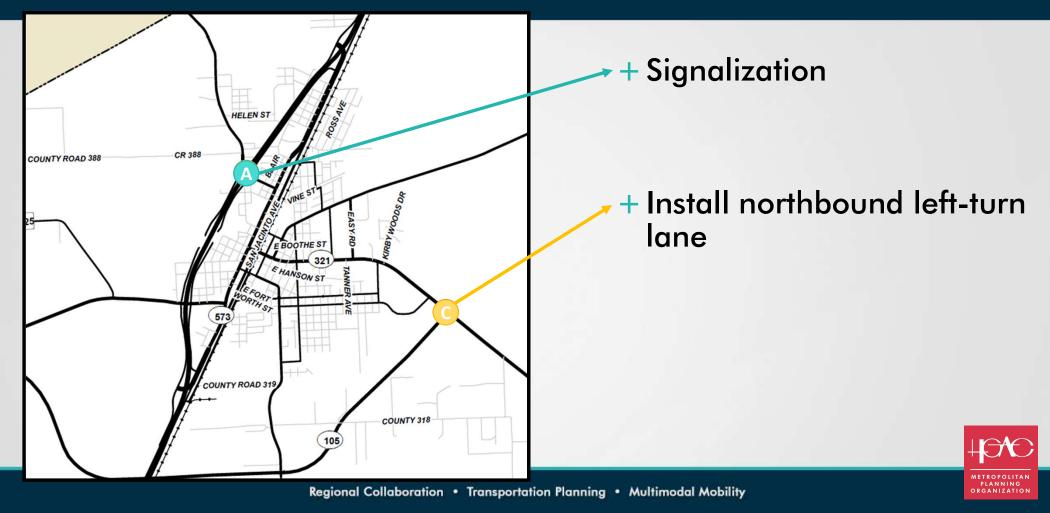
- County Should Conduct Official Thoroughfare Plan
- Input From:
  - County
  - Cleveland
  - Dayton
  - Liberty



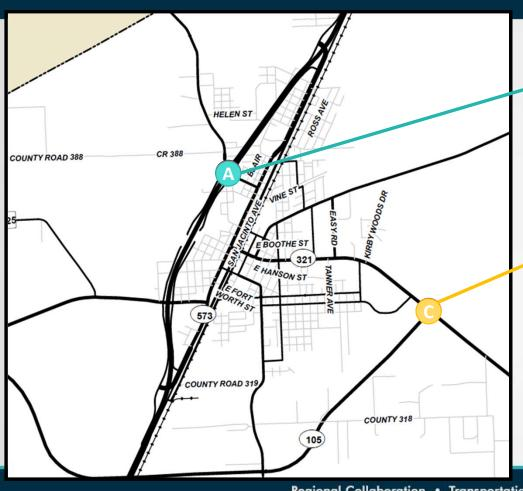




## Intersection Performance (2021)

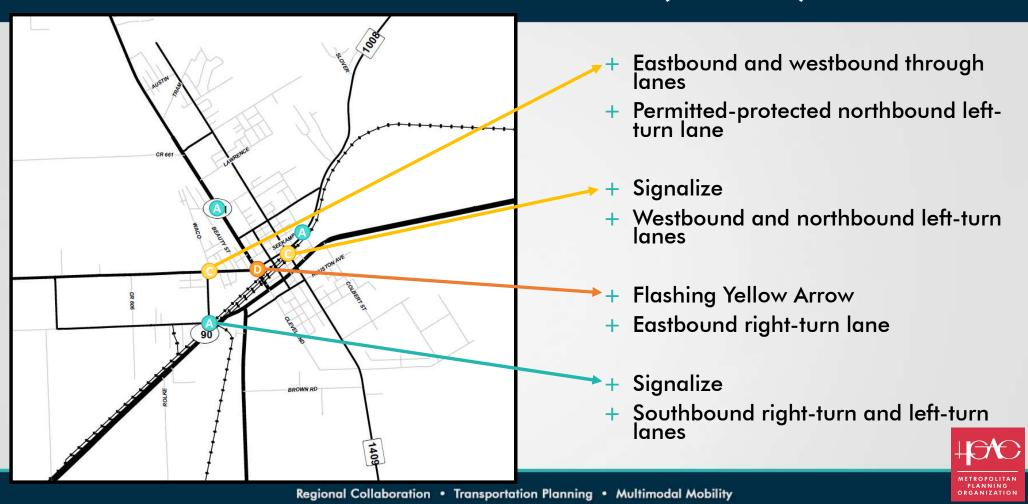


### Intersection Performance (2045)

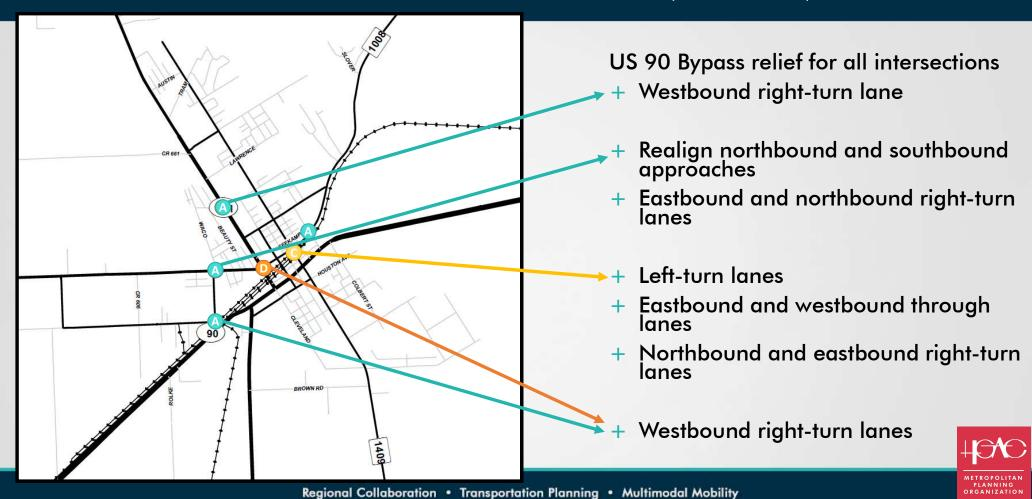


- + Widen bridge to 4 lanes
- + Install northbound leftturn lane
- Install northbound and westbound left-turn lanes (dual left)
- + Install eastbound and westbound through lanes
- + Protected left-turns

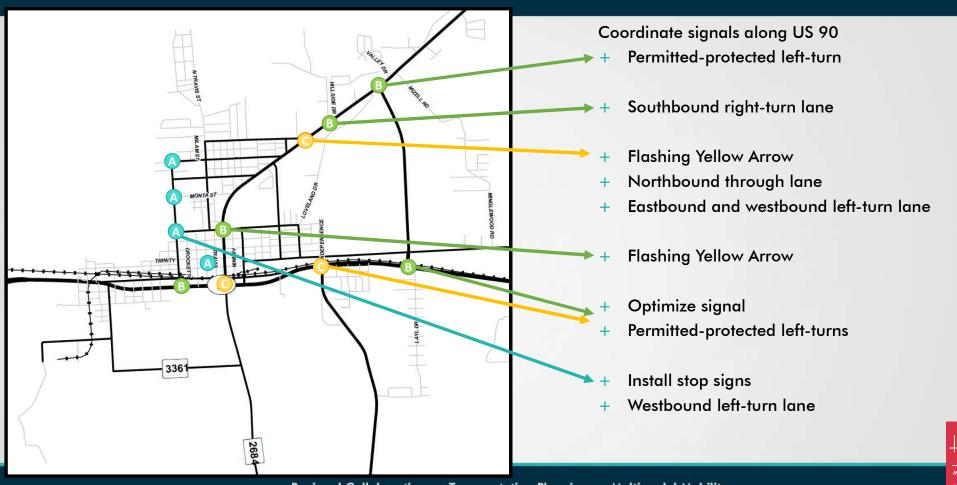
### Intersection Performance (2021)



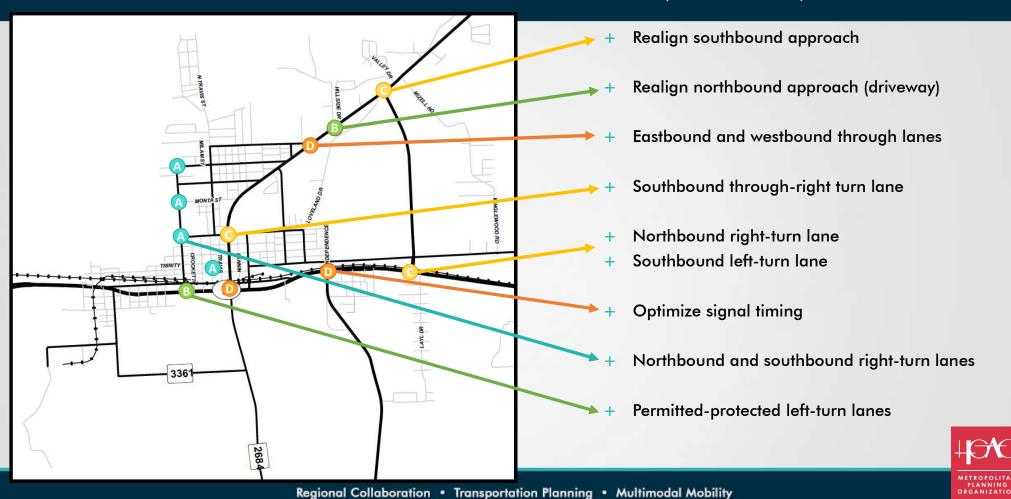
### Intersection Performance (2045)



### Intersection Performance (2021)



### Intersection Performance (2045)





### **Policy / Practice Recommendations**

- Submittal requirements
  - Require a plat for all subdivisions
  - General Plan submittal for all contiguously-owned property
  - Digital submission process
  - Revise the plat submittal checklist
- General subdivision requirements
  - Common platting regulations / general street requirements
    - o Points of access, block length, curve requirements, ROW widths, etc.
  - Consistent provisions for requiring ROW dedication for properties along MTP
  - Adopt Dayton's current sidewalk requirements
- Create roadway and utility Design and Construction standards
- Adopt Liberty County regulations and standards; can apply more restrictive requirements if desired



### **Draft Recommendations**

# Draft Recommendations (Online Tool)

Comments Due By May 26, 2022



## Schedule

	2020	•		2021		2022		
TASK	FALL	WINTER	SPRING	SUMMER	FALL	WINTER	SPRING	SUMMER
Identification of Issues and Needs							•	
Data Assembly and Evaluation								
Analysis								
Implementation and Funding Plan								
Final Report								
Public Outreach		•	• • •	•	•			•
DURATION OF TASK  STEERING COMMITTEE MEETING  PUBLIC MEETING  ONLINE ENGAGEMENT ACTIVITY  STAKEHOLDER MEETING					WE ARE H	HERE		




### **Next Steps**

- Public Comments Due May 26, 2022
- Public Meetings (In Person)
  - Liberty May 12, 2022
  - Cleveland May 18, 2022
- Steering Committee Meeting
  - Discuss Public Comments
  - Review Improvements
- Draft Report
- H-GAC / Steering Committee Review
- Final Report



### Thank You! Further Discussion



#### For More Information:

www.h-gac.com/subregional-planning/liberty-county-study

- Thomas Gray, AICP
  - Thomas.Gray@h-gac.com
- Allie Isbell, AICP
  - Allie.lsbell@h-gac.com

