Armand Bayou Watershed Plan





Armand Bayou Watershed Plan Phase I A Report of the Coastal Coordination Council Pursuant to National Oceanic and Atmospheric Administration Award No. NA170Z1140



Contents

Acknowledgements	1
Executive Summary	2
Introduction	2
The Armand Bayou Watershed Partnership	2
State of the Watershed	2
Institutional Framework	3
Tools and Strategies	3
Monitoring and Measuring Progress	3
Information Needed	4
Next Steps	4
Mission, Vision, and Goals of the Armand Bayou Watershed Partnership	5
Introduction	
Watershed Basics	6
Armand Bayou Watershed Characteristics	7
Human History and Impacts	10
The Armand Bayou Watershed Partnership	16
History	16
Organization	16
Mission, Vision, and Goals	17
The Watershed Approach	18
State of the Watershed	19
Habitat	
Water Quality	25
Flooding and Stormwater Management	
Demographics	33
Public Education and Outreach	34
Parks	35
Institutional Framework	38
Federal Legislation	38
Federal Agencies and Programs	39
Texas State Legislation	41
Texas State Agencies and Programs	41
Regional/Local Entities and Programs	43

Non-Governmental Organizations	44
Tools and Strategies	46
Public Outreach	54
Monitoring and Measuring Progress	56
Habitat	56
Water Quality	56
Flooding and Stormwater Management	56
Public Outreach	56
Data Gaps	57
Habitat	57
Water Quality	57
Flooding and Stormwater Management	57
Public Outreach	57
Next Steps	58
Appendices	
A. List of Acronyms	60
B. Glossary	61
C. Demographics	64
D. Armand Bayou Watershed Partmership Membership	66
E. Species Lists	68
F. Water Quality Data	93
G. HCFCD Stream Designations	97
H. Basic Stream Facts	98
I. Existing Water Quality Outreach Efforts	105
J. Water Quality Outreach Efforts, by Jurisdiction/Organization	107
K. Public Parks in the Watershed	112
L. Planning Criteria Matrix	114
M. Other Resources	117

Acknowledgements

Development and production of the Armand Bayou Watershed Plan (Plan) would not have been possible without the entire collaboration of The Armand Bayou Watershed Partnership (Watershed Partnership) and all of its sponsors. John Jacob of Texas Cooperative Extension and Carl Masterson of the Houston-Galveston Area Council deserve special thanks for bringing their two stakeholder groups together.

Grants in support of the overall Watershed Partnership effort have included: a Texas Coastal Management Program grant from the Coastal Coordination Council and the National Oceanic and Atmospheric Administration, administered by the Texas General Land Office, and an Environmental Protection Agency Clean Water Act Section 319 grant through the Texas Soil and Water Conservation Board.

Armand Bayou Nature Center, the City of Pasadena, the Galveston Bay Estuary Program, and the City of Deer Park have provided meeting space for the Watershed Partnership and its committees.

Major contributors and writers of the Plan included: Linda Broach, Jeff Dalla Rosa, Alecya Gallaway, Lisa Gonzalez, John Jacob, Scott Jones, Mark Kramer, Linda Shead, Andy Sipocz, Holli Swick, Tim Tietjens, Michi Vojta, and Terry Woodfin. Others who contributed to the Plan included: Amy Broussard (for design and production work), Ricardo Lopez (for maps and drawings), Cliff Meinhardt (for providing photographs), John Machol, Carl Masterson, Sarah Metzger, and Ralph Taylor.

The Plan Task Force was the group that coaxed contributions, and reviewed, edited, and otherwise evaluated all the submissions and brought them to a coherent whole: Jeff Dalla Rosa, Lisa Gonzalez, John Jacob, Scott Jones, Linda Shead, and Tim Tietjens.

Publication of the Plan was made possible by in-kind contributions of design, layout, desktop publishing, and printing oversight by the Texas Sea Grant College Program, and a cash contribution for production by ExxonMobil Corporation.

The Trust for Public Land, with support of grants from the Galveston Bay Estuary Program, ExxonMobil Corporation, and the Texas Coastal Management Program (through the Coastal Coordination Council and the National Oceanic and Atmospheric Administration), coordinated final edits, production, and distribution of the Phase I Plan.

We reserve special appreciation for Linda Shead. Her energy and persistence were largely responsible for bringing the Partnership together to complete this project. Thanks, Linda!

Executive Summary

Introduction

Phase I of the Armand Bayou Watershed Plan presents the current state of the watershed, the current management programs and practices, and the current tools and strategies available for achieving the mission of the Armand Bayou Watershed Partnership (Watershed Partnership): to protect, preserve and enhance the ecological integrity of the Armand Bayou watershed while improving the quality of life in our communities. Phase II of the Armand Bayou Watershed Plan will build on the Phase I Plan to address implementation of the Watershed Partnership's goals toward accomplishing its mission and realizing its vision.

The Armand Bayou watershed is located in southeast Harris County, mostly east of Beltway 8 and south of Highway 225, draining approximately 59 square miles to Clear Creek. As with most of southeast Texas, the watershed is relatively flat, with land sloping at about one foot per mile, has mostly clayey soils, and receives an average rainfall of 48 inches per year. The habitat in the watershed was once dominated by tall-grass prairie, punctuated by forest corridors along stream channels and flatwood forest across much of the lower part of the watershed.

The watershed has experienced vast changes over the years, especially from agriculture, drainage channels, residential and commercial development, and groundwater withdrawals. Still, examples remain of some of the original topography and vegetation that existed prior to settlement. One notable example of the native prairie and woodlands may be found at the Armand Bayou Nature Center. Some of the original topography of mima mounds and prairie pothole depressions also remain in the lower part of the watershed. The Armand Bayou watershed is a place for people to live and work, but it's also a place to connect with the natural heritage of this region.

The Armand Bayou Watershed Partnership

The Armand Bayou Watershed Partnership (Watershed Partnership) came together because of a shared interest in preserving and enhancing the natural integrity of the watershed through the coordinated management of natural resources. The Watershed Partnership is composed of stakeholders from state and federal agencies, nonprofit organizations, civic groups, academic institutions, local governments, business and industry groups, and utilities.

The vision of the Watershed Partnership includes restoring the ecological function of the bayou and maintaining the natural integrity of the natural resources in the watershed. The vision also includes a watershed populace that is aware of the natural values of this watershed, and that makes choices accordingly. Implementation of this vision will involve improving education and stewardship,

working to enhance water quality and protect habitat, and supporting a coordinated decision making process for activities that affect the watershed.

The Watershed Partnership has opted to create a Watershed Action Plan in multiple phases. The first phase establishes the baseline conditions and an initial vision for the watershed. From this first phase plan, the Group will work to establish priorities, create a detailed plan of management options, and implement improvement projects. Group members will evaluate the progress and repeat various stages as necessary, as part of an iterative process.

State of the Watershed

Habitat

In spite of heavy impacts by development over the years, the Armand Bayou watershed retains some very unique and valuable natural areas (i.e., habitat. Lower Armand Bayou is one of very few unchannelized stream segments in the Houston metropolitan area. People throughout the region consider the habitat in this watershed to be one of the most important amenities in the Houston-Galveston area.

Just over half the watershed is in undeveloped or "open" space (about 21,000 land acres and about 1,000 acres of open water). Of that amount, about 14,000 acres could be considered as "significant" (i.e. relatively undisturbed) wildlife habitat, composed of coastal flatwoods, prairie pothole complexes and other prairies, tidal marshes, and the aquatic habitats associated with Armand Bayou and Mud Lake. After the permanent alterations caused by development, invasive plant and animal species are perhaps the next most significant threat to native habitat in this watershed.

Water hyacinth within the bayou and Chinese tallow on the prairies are the two most dominant invasive plants. Channeled applesnails and nutria are among the most problematic animal invasive species. A few significant areas are permanently protected within the watershed, most notably the 2,500 acres associated with the Armand Bayou Nature Center and the 300-acre Armand Bayou Coastal Preserve. Other important opportunities for additional protection may be found within the watershed.

Water Quality

The tidal and above tidal portions of Armand Bayou are currently listed on the state's list of impaired water bodies because of low dissolved oxygen levels that seasonally occur in the Bayou. Seven major fish kills have occurred in the Armand Bayou watershed since 1971; most located in the tributaries. Four were attributed to low dissolved oxygen.

PHOTO © CLIFF MEINHARDT

Detrimentally high values of chlorophyll-a, an indicator of algal populations that are a proximate cause of the low dissolved oxygen, has been found in the summer in Armand Bayou and some of its tributaries. The high chlorophyll-a would seem to suggest high nutrient loadings (from lawn and garden fertilizers and wastewater treatment plants) into the Bayou and its tributaries, but none of the water quality studies to date have found elevated levels of nutrients.

Additional problems include high fecal coliform bacteria counts (an indicator of human or animal waste in the water) and relatively high turbidity (or low water clarity). Most local residents note the very deep green color that characterizes Armand Bayou and its major tributaries most summers.

In spite of some real water quality problems, Armand Bayou is not totally degraded. In fact, studies indicate that Armand Bayou has a diverse fish population that is indicative of "good" water quality. But additional development within the watershed threatens to degrade water quality in the Bayou and its tributaries further.

Flooding

The Armand Bayou watershed is prone to flooding because the topography of the area is extremely flat with a slope of less than one foot per mile, and the watershed has an abundance of relatively impermeable clayey soils. Although flooding is a naturally occurring event in the watershed, impacts from flooding have increased because of development and concomitant increases in stormwater runoff into the bayous, and because some construction has occurred within the floodplains. Many of the most impacted residences within the floodplain have, however, been bought out.

Major efforts at providing stormwater "detention" are occurring throughout the watershed. Detention basins hold back runoff water from paved surfaces and release it slowly to avoid flooding.

Public Education and Outreach

One of the main challenges facing the Armand Bayou watershed is how to create a sense of place and community among the residents of the watershed, and an understanding of how watersheds work, so that residents become more effective stewards of the watershed. Several agencies and institutions have educational and outreach programs that impact residents in the watershed, but much more remains to be done.

Institutional Framework

Aside from some limited protection of wetlands by the federal Clean Water Act, very few laws exist that directly protect and regulate usage of natural areas. However, a few unique pieces of legislation have direct local implications, including laws requiring

coordinated coastal zone management, regulation of groundwater withdrawals, and consideration of freshwater inflows to bays and estuaries in statewide surface water management.

Several federal, state, and local agencies oversee state resource protection laws, including the Environmental Protection Agency, U.S. Fish and Wildlife Service, Texas Commission on Environmental Quality, Texas General Land Office, Texas Parks and Wildlife, and various groundwater districts. Additionally, numerous local non-profit organizations participate in coordinated natural resource management efforts.

Tools and Strategies

Improving the ecological integrity of the watershed begins with natural open areas or habitat. Although preservation can be an expensive endeavor, various tools are available to conserve natural areas. Restoration and management can bring back disturbed habitats to their pre-settlement ecology, as may be seen at the Armand Bayou Nature Center. A number of nongovernmental organizations and government agencies offer expertise, services, and funding for preservation and restoration of open space.

Impacts to water quality come from a variety of sources, and the tools for water quality improvements are equally varied: preservation of open space, low impact development, wastewater treatment options, stormwater options, and reduced use of toxic products at homes and businesses.

Tools to reduce flood damages are generally either "structural," such as channelization or detention basins, or "non-structural," such as buy-outs or on-site garden or swale features. Strategies for reducing flooding impacts involve stepping back to identify larger scale approaches. These may include ordinances, flooding analysis for prevention, and watershed-wide detention planning.

Almost every organization involved in water, watershed, or water quality work in the Armand Bayou area deals at least tangentially with public education and outreach. However, the efforts are somewhat of a "shotgun" approach, scattered and unorganized, and lacking in a unified education and outreach strategy. Nationally, however, several examples of well-organized outreach programs may be found, as well as organizations dedicated to supporting such efforts.

Monitoring and Measuring Progress

In order to protect watershed health, it is important to monitor the state of habitat and water quality. To account for human interactions with the watershed in regards to flooding, it is also critical to monitor flooding regimes and the pattern of flood damages to the built environment. Finally, to gauge the efficacy of



any watershed plan education and outreach effort, it is necessary to know the level of public environmental awareness.

Information Needed

If the Armand Bayou watershed is to be appropriately cared for and better understood, then the information collected in this plan should be as complete and comprehensive as possible. Better information results in more informed decision-making. Although this plan contains vast amounts of information collected from many sources, it is acknowledged that much is lacking. For example, very little documented information exists about how water moves from prairie pothole wetlands to the bayou. This information could help scientists develop effective plans for restoring existing wetland complexes to their full functionality.

Additionally, while this plan describes the current state of the watershed, it is acknowledged that circumstances, physical conditions, and the availability of information, etc., will change after production of the plan. An example of this circumstance is the FEMA floodplain maps, which have recently been revised to more accurately show the topography of the watershed and the floodplain as a result of the LIDAR study conducted by the Tropical Storm Allison Recovery Project team.

Undertaking additional scientific studies of various types is often a function of the amount of funding available, but the additional information would surely produce a more effective watershed system. Watershed function can only be better understood when data gathering efforts are systematic and comprehensive.

Next Steps

This Phase I Armand Bayou Watershed Plan presents the current state of the watershed, the current management programs and practices, and the current tools and strategies used throughout the watershed. The Phase II Armand Bayou Watershed Plan will build on the Phase I plan to develop a more complete plan that will begin to implement the mission and vision of the Watershed Partnership. The Phase II Plan will identify specific objectives and tasks in ways that build partnerships, coordinate actions, leverage resources, and enhance opportunities for success. Development of the Phase II Plan will involve reaching out further into the watershed community to expand involvement, participation, and stewardship.

The Steering Committee and Watershed Partnership recently adopted formal procedures for their structure and operation to be used throughout the Phase II Plan development process. It will begin with the publication, release, and distribution of Phase I Plan, Executive Summary, and informational brochures. Considerable public outreach will be conducted to promote public awareness and education about the Armand Bayou watershed. The existing subcommittees will continue to operate and others may be added as needed. It is anticipated that the already strong and broad participation will strengthen as the Phase I Plan is publicized and Phase II plans begin to develop. Target dates for milestones and completion of the Phase II Plan will be generated as part of the plan development process.

4 PHOTO BY STEPHAN MYERS

Mission, Vision, and Goals of the Armand Bayou Watershed Partnership

Mission

To protect, preserve and enhance the ecological integrity of the Armand Bayou watershed while improving the quality of life in our communities.

Vision:

- 1. The ecological function of Armand Bayou is restored.
- 2. The watershed's valuable natural resources its physical and biological integrity are maintained.
- 3. All who live and/or work in the watershed are aware of the values of the Bayou to the community and its relationship to the ecology of Clear Lake and Galveston Bay, and understand their role in maintaining its health.
- 4. Residents, business interests, and decision-makers make choices, individually and collectively, which enhance the watershed's health and minimize negative impacts.

Goals:

- Improve awareness and understanding of Armand Bayou and its values to the community.
- 2. Increase stewardship of Armand Bayou and its tributaries.
- 3. Enhance water quality to minimize fish kills and maintain aquatic diversity in Armand Bayou and its tributaries.
- 4. Reduce erosion and runoff pollution through measures both in the watershed and along stream banks.
- 5. Avoid harmful changes in the salinity regime of Armand Bayou.
- Reduce the impact of flooding on homes and businesses, using the watershed's natural ability to absorb floodwaters wherever possible.
- Protect and restore valuable habitat areas through the watershed.
- Protect the riparian and adjacent habitats along the lower reaches of Armand Bayou.
- Support coordinated decision-making for protection, restoration, and enhancement of Armand Bayou and its watershed.
- Develop and implement a monitoring strategy to evaluate the effectiveness of watershed protection and restoration methods.



Introduction

This document is Phase I of the Armand Bayou Watershed Plan. It presents the current state of the watershed, the current management programs and practices, and the current tools and strategies available for achieving the mission of the Armand Bayou Watershed Partnership (Watershed Partnership): to protect, preserve, and enhance the ecological integrity of the Armand Bayou watershed while improving the quality of life in our communities.

This Phase I Plan represents the work of members of the Watershed Partnership. They are people who care a lot about the watershed, and come from a broad cross-section of the community. Many are professionals, but all have an interest in watershed management, whether from academia, state and federal agencies, business interests, regional entities, city departments, nonprofit organizations, or citizen residents.

The participants in this process have a vision for the watershed, one that improves the health and sustainability of the natural and built environments. They are concerned about the degradation of water quality in Armand Bayou and its tributaries, about increases in flooding and flood damages, and about the increasing loss of natural habitat. In particular, they are concerned with the lack of coordination among government entities in the watershed. These participants recognize the need for increased education at all levels.

They see a need to develop a plan to preserve

as possible. The Watershed Partnership recognizes that many resources, both regulatory and non-regulatory, are at the disposal of the citizens of the watershed, but that much work will need to be done to coordinate these resources in a way that benefits both people and the environment.

Phase II of the Armand Bayou Watershed Plan will build on the Phase I Plan to address implementation of the Watershed Partnership's goals toward accomplishing its mission and realizing its vision. The Phase II Plan will identify specific objectives and tasks - incorporating existing management resources, as well as new ones that may be discovered -- in ways that build partnerships, leverage resources, and enhance opportunities for success. Development of the Phase II Plan will involve reaching out further into the watershed community to expand involvement, participation, and stewardship.

Watershed Basics

What is a watershed?

A watershed is the area of land that catches rain and drains into a marsh, bayou, creek, river, lake, or bay. It functions similar to a bowl: Water dropped inside the bowl works its way to the bottom of the basin - draining to a common outlet.




PHOTO © CLIFF MEINHARDT

Why are watersheds important?

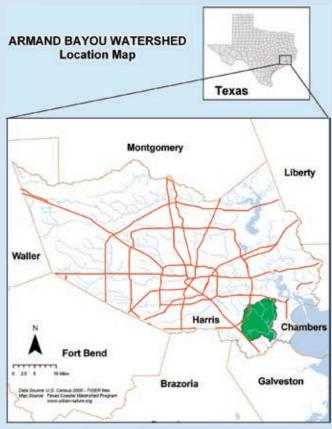
Because all watersheds are defined by natural hydrology and ultimately drain to coastal waters, they are good focal points for managing coastal resources. The resource becomes the focal point, and managers are able to gain a more complete understanding of overall conditions in an area and the stressors that affect those conditions. This has been known for some time. John Wesley Powell, who led the first reported expedition down the length of the Colorado River in the mid-1800s, advocated for a "watershed democracy"—for western state boundaries to be established along watershed boundaries.

Everyone lives in a watershed. Even those who don't live near the water live on land that drains to a river, estuary, or lake, and everyone's actions on that land affect water quality and quantity far downstream. Decisions made by homeowners and citizens can affect the quality of the water everyone uses, for drinking, fishing, boating, or swimming. Individual actions—either negatively or positively impacting water quality—may not seem like much, but collectively, they can have a tremendous impact. Watersheds can be large or small. In addition, each watershed can be part of a larger watershed. For example, several subwatersheds are part of the Armand Bayou watershed (Horsepen, Spring Gully, etc), and the Armand Bayou watershed itself is part of the larger Clear Lake and Galveston Bay watersheds.

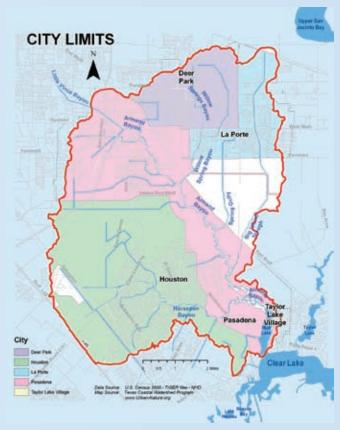
Armand Bayou Watershed Characteristics Location

The Armand Bayou Watershed is located in southeast Harris County and is entirely in Harris County Precinct Two, situated mostly east of Beltway 8 and south of the La Porte Freeway (State Highway 225). The Gulf Freeway (IH-45) bounds a portion of the basin in the southwest corner. State Highway 146 is roughly two miles east of the basin.

Armand Bayou and its tributaries drain 59.1 square miles (37,822 acres), including portions of the cities of Houston, Pasadena, Deer Park, La Porte, and Taylor Lake Village. The City of Houston and the City of Pasadena compreise the greatest amount of land in the watershed, with 14,079 acres and 12,129 acres, respectively. The upper and lower portions of the watershed have developed residentially. The central portion is industrial to the east and undeveloped agricultural land to the west, with some oil and gas production. The majority of the watershed is already developed, and the balance is developing



Location of Armand Bayou Watershed



The Armand Bayou Watershed includes portions of five cities — Houston, Pasadena, Deer Park, La Port and Taylor Lake Village.

 $^{^1\,\}mbox{EPA}$ "Why Watersheds" brochure (http://www.epa.gov/owow/watershed/why.html)

Did you know that the widely recognized headwaters of the main stem of Armand Bayou are not the naturally occurring headwaters?



Table 1. Armand Bayou Major Tributaries

Stream	HCFCD Unit No.	Drainage Area (sq. mi.)	Stream Miles
Big Island Slough	B106-00-00	8.8	7.6
Willow Springs Bayou	B112-00-00	7.1	4.9
Spring Gully	B109-00-00	3.3	1.4
Horsepen Bayou	B104-00-00	19.3	6.5

at a rapid pace, with urbanization projected to continue at this pace for the next several years.

The Armand Bayou Watershed is a major tributary system of the Clear Creek Watershed, consisting of natural and manmade channels. The basin is slightly less than one-third the size of the

Clear Creek Watershed and has a roughly rectangular shape with an average north-south length of eight miles and width of seven miles.

The headwaters of the Armand Bayou main stem begin just west of Beltway 8 near Spencer Highway and flow in a southeasterly direction for 13.8 miles through Mud Lake (also known as Lake Pasadena) to the confluence with Clear Lake. The major western tributary of Armand Bayou is Horsepen Bayou, and the major eastern tributaries are Big Island Slough, Willow Springs Bayou, and Spring Gully.

In the late 1920s, a channel was constructed to drain a large rural subdivision called Golden Acres, which is located north of Beltway 8 and Spencer Highway. The two-mile channel connected to the northernmost meander of naturally occurring Armand Bayou at a point near Spencer Highway and Space Center Boulevard. Significant portions of the natural headwaters, upstream of that connection, were later re-routed or incorporated into underground drainage systems through developing land.

Topography

The high point in the basin is near the western boundary where the ground is generally 35 feet above mean sea level (MSL), with a few mounds 40 feet msl or slightly higher. In the middle of the watershed, where the major tributaries join

the Armand Bayou main stem, the ground elevations are generally 15-20 feet above mean sea level (MSL). Downstream of Bay

Area Boulevard, ground elevations are between 10 and 20 feet above mean sea level, averaging 15 feet. Land surrounding the outfall of Armand Bayou into Clear Lake is less than 5 feet above mean sea level. Average overland slope across the basin is 1.0 foot per mile.

At the headwaters of Armand Bayou, the elevation of the flowline (bottom of the channel) is roughly 25 feet above mean sea level (MSL). In the middle of the watershed, the flowline is roughly at sea level. This computes to a fall in the main stem of roughly 6 feet per mile in this reach. Beyond this point Armand's flowline is very irregular, fluctuating between

mean sea level and 8 feet below sea level. The tidal limit for the

waters of Armand Bayou is approximately 300 yards downstream of Genoa-Red Bluff Road.

Geology and Soils

The land in the watershed was laid down by the Brazos River some 30,000 or so years ago. The Armand Bayou Watershed is now separate from the Brazos River, which lies fifty miles to the west. Galveston Bay was formed by rising sea levels at the end of the last Ice Age, or about 12,000 to 18,000 years ago, which drowned the confluence of the San Jacinto and Trinity rivers. The physical features we recognize today have been in place since that time.

The Armand Bayou watershed is dominated by moderately or very clayey soils. These soils have a very high shrink-swell potential and are the main reason that so very many houses in this watershed need foundation repair. The clayey soils of the watershed are well suited for pastures, or for cropland if drainage is in place. The low permeability of these soils along with the flat topography resulted in the abundance of natural wetlands observed in this watershed.

Examples of curious features called "mima" (or "prairie" or "pimple") mounds and "prairie potholes" (or "pocks" or "pockmark" depressions) remain within the watershed. These features, present throughout the area and widely noted on older maps, provide interesting micro-variations in topography and habitat. The "mima" mounds are circular to elliptical mounds up to 150 feet in diameter and two to four feet in height from the general ground level. Likewise, the "pocks" are circular to irregular, undrained depressions scattered on the ground surface. The origins of these features are widely debated, but are generally recognized to have their origin in the scars and channels formed by the ancient Brazos River, subsequently modified by wind and biotic forces. They have been largely obliterated by urbanization and cultivation. Many mima mounds were "mined" for their soils for Galveston gardens after the 1900 storm.

Rainfall and Historical Storms

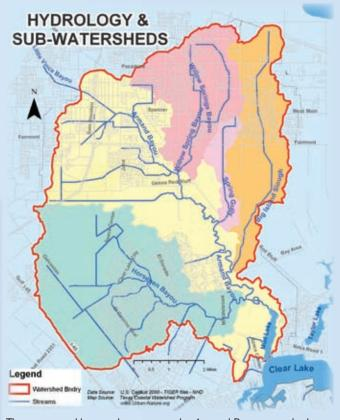
The average annual rainfall within Harris County is approximately 48 inches. Below are rainfall amounts produced by major storms since 1989.

Table 2. Armand Bayou Watershed Selected Historical Storms, 24-Hour Period*

Date	Rainfall Amount(inches)	Comments
06/26/89	10.16	Two-percent (50-year) storm
08/01/89	8.66	Hurricane Chantal
10/17/94	5.75	
10/18/94	5.67	
09/10/98	2.52	Tropical Storm Francis
09/11/98	9.13	Tropical Storm Francis
06/05/01	6.89	Tropical Storm Allison
06/09/01	11.10	Tropical Storm Allison
*HCFCD Gage Number 220, Genoa-Red Bluff Road.		



Armand Bayou soils



The streams and bayous that comprise the Armand Bayou watershed.

Habitat

The Armand Bayou watershed lies within the Gulf Coastal Prairies and Marshes eco-region. Prior to settlement in the 19th century, the watershed was largely a tall-grass prairie, characterized by species such as big bluestem and Indian grass. This landscape was maintained by a combination of burning (likely managed by indigenous populations) and low frequency, high intensity grazing by native buffalo as well as Spanish horses and cattle. The prairie was punctuated by forest corridors along the stream channels and by extensive patches of coastal flatwood forests in the lower part of the watershed. Some large and significant tracts of the prairie and woodlands remain in the watershed, most notably at the Armand Bayou Nature Center. Coastal and riparian woodlands are found along Armand Bayou and its tributaries.

Human History and Impacts

Settlement brought vast changes to the watershed, both in terms of vegetation and hydrology. Withdrawal of sub-surface water, for example, has resulted in considerable subsidence in modern times. Most of the land in the watershed has subsided 6-7 feet since about 1900. Switching to surface water has slowed or stopped the subsidence. However, many areas have been affected — marshes drowned and flooding risk increased.

Drainage has always been an issue in the Armand Bayou watershed. Prior to settlement, only the main stem of Armand Bayou and its principal tributaries existed. Drainage in the rest of the watershed was not integrated into these watercourses. Runoff was consequently very slow and wetlands were everywhere. "Improving drainage" has been a constant activity from the very first settlers to our day, and is one of the most significant impacts on this watershed. Human habitation would be extremely difficult in this area without artificial drainage.

Middle Bayou was renamed Armand Bayou in 1974 after Armand Yramategui, the curator of the Burke Baker Planetarium. Yramategui was a grassroots conservationist and political activist who helped bring public awareness to environmental issues in Texas in the 1960s.² He was the inspiration for the efforts that resulted in the creation of Armand Bayou Nature Center, preserving 2,119 acres of habitat in the Armand Bayou watershed.³ Harris County purchased the land and provides a long-term (99-year), rolling lease to the Nature Center.

Farming

The first settlers to the watershed located on the land that bordered Armand Bayou. The area was covered by a riparian forest, accessible only by boat. The sloughs and gullies that crisscrossed the prairies made wagon travel difficult. The farms were mainly small produce farms or family subsistence farms. From the beginning, settlers modified the landscape by providing drainage for their agricultural fields. Large agricultural enterprises did not begin until the railroads began promoting the land in the 1890s. Between 1890 and 1930, farming spread across the watershed. Italian and Japanese immigrants, who came into the area from the period beginning in the 1890s to about 1910, brought about the most agricultural change. Prairies from Red Bluff to Genoa and extending to Ellington Field became rice and sugarcane fields.⁴

After the 1900 Storm, Clara Barton, founder of the American Red Cross, headed the relief efforts and had over a million strawberry plants brought in by train to supply the prairie farmers with a crop that would provide them with quick financial returns.⁵ The prairies of Pasadena and La Porte became strawberry fields. Strawberries became an even bigger business in Pasadena when Texaco founder, Joseph S. Cullinan, used the land he purchased



² Emmott, Sarah, 1985, Who was Armand? Along The Bayou, June/July 1995

³ Emmott, Sarah, 1985, Who was Armand? Along The Bayou, June/July 1995

as a strawberry farm. For the next sixty years, much of the wet coastal prairies were plowed and hilled for strawberry fields in Pasadena.⁶

Evidence of man-made channels servicing Pasadena and Houston appear on the 1943 edition of the U.S. Geological survey (USGS) quadrangle maps. The early settlers, probably farmers, likely built these channels to help drain the land for cultivation.

Ranching

When the first settlers arrived in the watershed, they found herds of wild cattle and horses, descendants of the Spanish cattle and domesticated cattle that strayed from settlers. Until the late 1890s, cattle comprised the majority of the animals in the riparian and prairie areas of the Armand Bayou watershed.

William Vince received title to a league of land (4,428 acres) on the south side of Buffalo Bayou as one of Stephen F. Austin's first 300 settlers. Today this land is part of the City of Pasadena.

The cowboys on the Allen Ranch of the mid-1800s are credited with naming Horsepen Bayou. One of the sharp meander curves with high banks provided a location to drive the wild horses to trap and pen them. In 1925, James Marion West began buying up property in the Armand Bayou watershed. Within ten years the West Ranch encompassed 30,000 acres.⁸ Today, the lands of the West Ranch have become:

- Residential development of Clear Lake City (15,000 acres)
- Bayport Industrial District (10,500 acres)
- Bayport Channel (725 acres)
- Johnson Space Center (1,620 acres)
- West Mansion and surrounding lands (100 acres)
- Armand Bayou Nature Center (2,119 acres)
- Remainder includes oil and gas fields that are also used for cattle grazing

During the 1930s, ranchers were forced to fence their pastures and gather the herds of wild horses from the prairies. Fencing would contribute to the alteration of the watershed's prairies. Underneath the wires, fencerows of shrubs and trees invaded the grasslands, seeded by the myriads of perching birds that lived or migrated through the area. The fragmentation of the prairie by fences reduced the efficacy of one of the most important factors responsible for the character of the prairie: fires set by the native populations to burn large expanses of prairie. The reduction in fire changed the composition of the prairie.

The native tall grass prairie grasses had unfortunately been almost eradicated by overgrazing by the 1890s. During this same period, many exotic plants that have since proved to be invasive were introduced, including grasses, trees, shrubs, vines, and aquatic plants. The Chinese tallow was sold and planted as a popular shade tree by nurseries prior to the 1920s, and has proven to be a major invader of the prairies. Another exotic, water hyacinth, reportedly filled Clear Lake in the late 1920s and 1930s. Saltwater



flooding into the lake during a small hurricane of the 1930s killed it. Cyclical changes in salinity continue to limit the range of hyacinth.

Wildlife, Hunting and Trapping

The watershed was a favored habitat for both large and small mammals. The riparian corridor gave shelter to both predator and prey. Black bear, puma, bobcats, wolves, and coyotes are found in the historical records. Small groups of bison were sighted from Buffalo Bayou to Clear Lake during the 1830s. Deer were plentiful until the turn of the 20th century. During the 1920s Jim West stocked his land with deer and made a portion of his land a game preserve. Local trappers harvested alligators, bobcat, raccoons, beavers, muskrat, otters, fox, skunks, and other small animals for hides. Wild game that was hunted for food, or for trotline bait, included: deer, swamp rabbits, cotton-tailed rabbits, jackrabbits,

⁴ C. David Pomeroy, Jr. Pasadena The Early Years, 1993, Pomerosa Press: Pasadena

⁵ Barton, Clara, 1900, Report

⁶ C. David Pomeroy, Jr. Pasadena The Early Years, 1993, Pomerosa Press:

⁷ C. David Pomeroy, Jr. Pasadena The Early Years, 1993, Pomerosa Press:

 $^{^{\}rm 8}$ Alecya Gallaway, A Lumberman's Empire: The West Ranch, Sept. 1995, Bay Watcher Magazine, Vol. 2, No. 30

ducks, squirrel, and alligators. Wild animals run by dogs for sport were wolves, coyotes, bobcat, fox, raccoon, and rabbits.¹⁰

Fishing

Early fishing reports from the 1920s and early 1930s indicate Clear Lake as a near fresh water habitat some of the time, and fish caught there were mostly fresh water catfish, bass, perch, bream, and alligator gar. Blue crabs and bait shrimp were caught in the marshes just inside the channel to Taylor Lake. Before the 1940s, the small shrimp in Clear Lake were only used as bait and were caught with seines and cast nets. By the 1950s, markets had opened up for small shrimp, and Clear Lake was considered a major shrimp nursery grounds. During the 1950s tarpon were caught in Clear Lake all the way to Clear Creek at Webster. Rangia cuneata and Rangia flexuosa clams were the major molluscan species in the lake. Men who regularly fished the area thought the salinity in the lake increased during the late 1940s after the straight channel was cut to the bay. 12

Recreational Use

Armand Bayou is rich with recreational opportunities. Some of the most important recreational activities that the bayou offers include canoeing, kayaking and rowing. Paddlers find a waterway that has been protected from most of the influences that urban development has brought to other Houston area waterways. The bayou remains one of the last unchannelized bayous in Harris County. Most of the mid and lower length of the bayou is lined with a coastal flatwood forest. This convergence of the forest and bayou habitats offers paddlers the possibility of viewing numerous forms of wildlife. Perhaps most significant to paddlers is the restriction against gasoline motors: The use of gasoline-powered motors is prohibited north of Mud Lake. This restriction creates a paddling atmosphere that is calm and quiet. Many paddlers enjoy fishing as they float through the preserve. The bayou offers a great diversity of sport fish species to pursue including channel catfish, blue catfish, largemouth bass, bluegill, grass carp, redfish, speckled trout, and flounder. The relative calm of the preserve, the abundance of wildlife, and the close proximity of the preserve to town make Armand Bayou one of the most popular recreational destinations in the Houston

Houston Canoe Club members have been paddling and conducting trips on Armand Bayou since at least 1964, including, in early years, a Cruise with the Blind. An estimated 50-100 club members participate in organized trips each year. With the

			C Goo Subsi	dence
		Watershe	ed Land Surface of	1987-200
	2 A	Armand Bayou Watershe	1978-1987 (feet)	0.9
1	able 3. 1	1906-1978 (feet)	0.25	0.
\ 7	Region	8.5	0.25	O
	Upper	7.0	0.50	
/	Middle	5.0		
	Lower			
	1			



canoe put-in site at Bay Area Park, originally a muddy place, club members obtained permission to build a boat pier in the mid 1970s. Materials were donated, and club members spent two days pounding posts and installing the structure. The County is investigating improvements to the area, which had fallen into disrepair.

Located along both shorelines of the southern portion of the bayou lies the Armand Bayou Nature Center (Nature Center). Created in 1976, the Nature Center has a two-fold mission statement of providing environmental educational opportunities

⁹ Dallas Coons, ABNC oral history, 1977

Dallas Coons, ABNC oral history, 1977; also Louis Muecke, ABNC oral history; also Don Dick, 1998, Dick family interviews, Alecya Gallaway collection
 Buzz Larrabee, Shrimping history interviews, Alecya Gallaway Collection; also NMFS reports, 1958-1962; also Tony Muecke, ABNC oral histories.

¹² Dallas Coons, ABNC oral history, 1977; and Galveston District Army dredging records in Clear Lake, 1948.





to the public and preserving the land under its care for this and future generations. Recreational activities offered at the center include guided forest and prairie hikes, guided canoe tours, birding walks, and star parties. Additionally, the Nature Center provides guided tours of the bayou from the electric pontoon boat, the Bayou Ranger. The Bayou Ranger provides a relaxing venue to observe numerous inhabitants of the preserve including white tailed deer, river otter, American alligator, and more than 220 species of birds.

The Galveston Bay Foundation conducted educational canoe trips on Armand Bayou for adults and families from 1993 to 2002, and for youth from 1997 to 2002. More recently, the Artist Boat has offered eco-art adventures on the Bayou, combining science and art education.

The Houston Canoe Club began coordinating annual spring volunteer clean-ups of Armand Bayou in the 1980s. Later, Nature Center became involved, and this site became part of the regional Trash Bash effort in the mid 1990s. Typically, 200-300 people participate each year, half in boats on the water, and half on land. Corporate and education sponsors are active in the event. An estimated 50-100 club members participate in organized trips each year on Armand Bayou, and many other individuals paddle on private trips. Several area outfitters and canoe/kayak instructors use the bayou for teaching purposes, with students often returning to paddle with their new skills.

Timber

The riparian corridor along the bayou supplied all of the heating, cooking and building materials for the early settlers. Many of the early settlers were boat builders. They bought milled cypress wood cut from the San Jacinto and Trinity rivers to build the exteriors of their boats, but depended on the "water woods" like mulberry and overcup oak to build the boats ribs. Masts were made from pine, and live oak, and cedar was used on the interiors. ¹³ Spanish moss was harvested for stuffing bed mattresses and was cured and made into horse blankets by some of the early settlers.

Ground Water Withdrawal and Subsidence

Prior to the 1920s producing wells could be dug by hand to the shallow, 15- to 20-foot, water sands. Deep wells or artesian wells were dug at Pasadena, Genoa, La Porte, and Seabrook and as irrigation wells for the rice fields.¹⁴

Like other areas in Harris County, the Armand Bayou watershed has experienced a gradual lowering of the ground's elevation, over the past several decades, primarily due to withdrawals of groundwater for industrial and municipal use. Maps prepared for the Harris-Galveston Coastal Subsidence District show that the local cone of subsidence (the central point of most

 $^{^{\}rm 13}\textsc{Porter}$ family interviews, Alecya Gallaway collection; also Louis Muecke, ABNC oral histories.

¹⁴Harris County Ground water records

subsidence) from 1906 to 1978 was located slightly northwest of the watershed's northern boundary. Historical rates of subsidence are shown in Table 3.

The rate of subsidence was about one foot every nine years in the upper and middle regions of the watershed until the subsidence plan kicked in around 1978. After implementation of the plan began, the rates dropped to 0.25 feet in both the upper and middle regions for the next nine years. Since 1987, the rates in the upper and middle regions dropped to 0.17 feet every nine years. In the lower basin, the subsidence rate up to 1978 was not as severe as in the upper regions, and the reduction in subsidence since then has been less pronounced, though still declining.

Because the upper part of the watershed experienced more subsidence than the lower, the slope (gradient) of the stream has flattened, thus increasing the potential for flooding.

Oil, Gas, and Other Industrial Use

The Clear Lake oil and gas field and pipelines occupy part of the watershed and are part of the vast oil and gas production facilities of the lower Galveston Bay watershed. Included are platforms for producing oil and condensate, and natural gas, plus the pipelines for their transport. Additionally, the petrochemical industry is a major presence in the Armand Bayou watershed, through the facilities in the Bayport Industrial District. The petrochemical industry in the entire Galveston Bay watershed comprises nearly fifty percent of the chemical production in the nation, a major economic engine for the region.

Impacts on the environment from oil and gas production have included the results of the unintentional discharge of petroleum and of the formerly common practice of discharge of produced water (water associated with the oil and gas in the subsurface formations) into streams near production facilities. In 1998, the USEPA developed and implemented regulations that prohibited the discharge of these produced waters, which contained hydrocarbons and a salt chemistry that is different from the natural streams and bay. Both the hydrocarbons and the salts had deleterious effects on marine life.


The petrochemical industry also has impacts on the Armand Bayou watershed through the discharge of stormwater from plant facilities. The process wastewater from these facilities is treated and discharged in adjacent watersheds.

Residential and Commercial Development

Development began first in the upper part of the watershed. Pasadena, Deer Park, and La Porte were all founded around the turn of the last century, although real development from these cities did not reach into the watershed until the 1940s and 50s. Development in the lower part of the watershed did not begin until the 1960s with the advent of NASA. In addition to destroying natural habitat, development radically alters the natural hydrology of the land. Buildings and pavement ("impervious" surfaces) keep rainwater from infiltrating into the soil and replace natural vegetation and wetlands, resulting in very rapid, and often polluted, runoff.



14 PHOTO © CLIFF MEINHARDT



The Armand Bayou Watershed Partnership

History

The Armand Bayou Watershed Partnership (Watershed Partnership) came together because of a shared interest in preserving and enhancing the natural integrity of the watershed through the coordinated management of natural resources. Local, state, and federal resource agencies and institutions share this interest explicitly through their responsibilities and activities in the watershed. The Watershed Partnership believes that all users in the watershed, including residents, industries, business, and development groups, share this interest implicitly.

Two overlapping groups formed the genesis of the Watershed Partnership (originally known as the Armand Bayou Watershed Working Group). In early 1998 Texas Cooperative Extension and Texas Sea Grant, operating under a USEPA Section 319 Water Quality Grant (Clean Water for Armand Bayou), brought together a group of interested stakeholders to address watershed health concerns. At about the same time, the Houston-Galveston Area Council was contracted by the Texas Commission on Environmental Quality to conduct stakeholder meetings for a Total Maximum Daily Load (TMDL)¹⁵ that was to be conducted on Armand Bayou. Because both the stakeholders and much of the focus for both projects was almost identical, the two groups coalesced and began meeting together. The TMDL issues were

¹⁵Total Maximum Daily Load. A procedure under the Clean Water Act for assessing and allocating pollutant loads for water bodies not meeting water quality standards.

handled by a subcommittee of the larger Watershed Partnership. As of this writing, the Armand Bayou TMDL is "inactive pending further data."

The Watershed Partnership met frequently during 1998 and 1999. The Watershed Partnership held training sessions on water quality, water quantity (supply), flooding, habitat, and urban growth/demographics as part of a "collaborative learning" process that was instituted with the help of the Bush School of Government at Texas A&M University. A list of priority issues was developed as part of this process. The oversimplified diagram of the complex interactions occurring in the watershed was developed as part of this process. (See Figure 3.)

With new funding support, Texas Sea Grant Extension began reconstituting the Watershed Partnership in November 2002, resulting in this Phase I of the Armand Bayou Watershed Plan.

Organization

Subcommittees operating under the aegis of the Watershed Partnership carry out most of the detailed work of the Watershed Partnership, drawing from group members and technical advisors. Four subcommittees are currently constituted: Habitat, Outreach and Education, Water Quality, and Flooding and Stormwater Management. Task forces may be formed on specific projects, such as the Plan Task Force that helped write and assemble this plan document.



Technical advisors are drawn from member organizations, other stakeholders in the watershed, and other agencies with expertise/interest in the watershed.

The physical boundaries that govern the Watershed Partnership are those of the watershed. The programmatic boundaries are those that envelop water issues — quality, flooding/stormwater management, and habitat — and community involvement issues — outreach, education, and stewardship. The Watershed Partnership does not directly consider enforcement issues.

As a collaborative effort, the Watershed Partnership relies on the insights, expertise, and input of the broad spectrum of the Armand Bayou watershed community. Anyone sharing the mission and vision of the Watershed Partnership is welcome and heartily encouraged to participate.

Mission, Vision, and Goals

Mission

To protect, preserve and enhance the ecological integrity of the Armand Bayou watershed while improving the quality of life in our communities.

Vision

- 1. The ecological function of Armand Bayou is restored.
- 2. The watershed's valuable natural resources its physical and biological integrity are maintained.

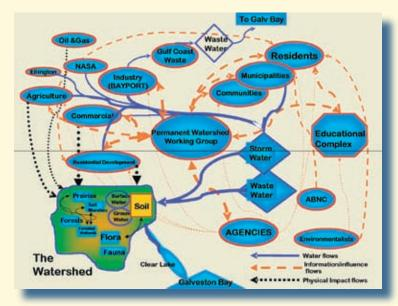


Figure 3. Armand Bayou Dynamic Interactions Diagram developed by the Armand Bayou Watershed Partnership captures a portion of the complexity of the interactions of the watershed.



- All who live and/or work in the watershed are aware of the values of the Bayou to the community and its relationship to the ecology of Clear Lake and Galveston Bay, and understand their role in maintaining its health.
- 4. Residents and business interests make choices, individually and collectively, that enhance the watershed's health and minimize negative impacts.

Goals

- Improve awareness and understanding of Armand Bayou and its values to the community.
- 2. Increase stewardship of Armand Bayou and its tributaries.
- 3. Enhance water quality to minimize fish kills and maintain aquatic diversity in Armand Bayou and its tributaries.
- 4. Reduce erosion and runoff pollution through measures both in the watershed and along stream banks.
- 5. Avoid harmful changes in the salinity regime of Armand Bayou.
- 6. Reduce the impact of flooding on homes and businesses, using the watershed's natural ability to absorb floodwaters wherever possible.
- Protect and restore valuable habitat areas through the watershed.
- 8. Protect the riparian and adjacent habitats along the lower reaches of Armand Bayou.
- Support coordinated decision-making for protection, restoration, and enhancement of Armand Bayou and its watershed.
- Develop and implement a monitoring strategy to evaluate the effectiveness of watershed protection and restoration methods.

The Watershed Approach

Groups from across the nation have formed—sometimes prodded by governmental legislation, sometimes spontaneously—to protect and improve their watersheds. Their goals and methods vary widely, but all recognize people's impact upon their watersheds and that coordinated efforts are needed to better utilize the limited resources, both human and monetary. Hence, the "watershed approach" developed.

The watershed approach is "a coordinating framework for environmental management that focuses public and private sector efforts to address the highest priority problems within hydrologically-defined geographic areas, taking into consideration both ground and surface water flow." 16 lts guiding principles are that (1) the people who are most affected be involved in the process, (2) the effort be geographically based, i.e., within the watershed, and (3) sound management, based on strong science and data, in an iterative decision making process to improve the watershed.

Following this process, the Watershed Partnership has opted to create a Watershed Action Plan in multiple phases. The first phase establishes the baseline conditions and an initial vision for the watershed. While extensive information on the Armand Bayou watershed prior to major settlement does not exist, substantial data on the watershed's current conditions and recent history have been collected. This plan also lists the mission, vision, and goals of the Watershed Partnership. From this first phase plan, the Watershed Partnership will work to establish priorities, create a detailed plan of management options, and implement improvement projects. Group members will evaluate the progress and repeat various stages as necessary—again, this is an iterative process.



¹⁶ EPA Watershed Approach brochure (http://www.epa.gov/owow/watershed/

18 PHOTO BY STEPHAN MYERS

State of the Watershed


The Armand Bayou watershed has experienced substantial changes, both in a geologic time frame of 30,000 years, and in a historic time frame related to human habitation. This Phase I Plan presents what is currently known about the watershed and the results of these influences, in terms of habitat, water quality, flooding and stormwater management, and public outreach and education.

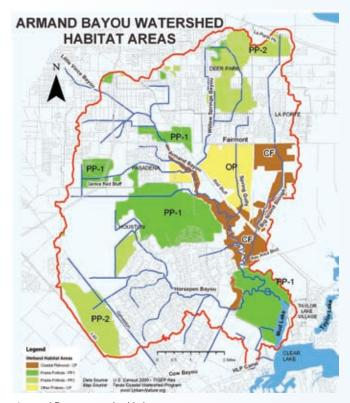
The Phase II Plan will build on the Phase I Plan to address implementation of the Armand Bayou Watershed Partnership's (Watershed Partnership) goals toward accomplishing its mission and realizing its vision of a protected and enhanced watershed. In developing the Phase II Plan, the Watershed Partnership will work to establish priorities, create a detailed plan of management options, and implement improvement projects. Thus, the Phase II Plan will include specific action items to achieve the Watershed Partnership's goals. Some examples of possible actions are included in the discussions below.

Historical Perspective on the Physical and Hydrologic Nature of Armand Bayou

The region where the Armand Bayou watershed lies is a flat plain lying 10 to 30 feet above sea level and occupying the west shore of Galveston Bay. This plain developed over the last 30,000 years by the buildup of sediments carried to the coast largely by the Brazos River. As the Brazos slowly shifted southwestward, it left behind a gently undulating plain made up broad low areas that lay between higher riverbank deposits.

A large proportion of the region's rainfall runoff flowed to the coast via sloughs and streams. Thousands of circular ponds were formed through the reworking of linear fragments of the ancient river channels, or through wind erosion "blow outs" within the silt and fine sand deposits of the ancient alluvial levees. Very near the coast, long winding intact fragments of the channels remain. Prior to drainage and development, approximately one-third of the region supported wetland vegetation.





Armand Bayou watershed habitat areas

In addition, many bayous and tidal embayments, which were formed when sea level was lower during the last ice age, pierce from the Bay into the coastal plain. The streams that originate in this region and meandered towards the Bay first began as shallow, marshy swales draining the marsh-dotted tall-grass plain. As they approached the Bay, they usually cut down relatively abruptly to sea level, forming ever-widening, winding tidal channels with steep banks, and would at some point join up with the larger tidal embayments or bayous. Armand Bayou is one of the largest of these and empties into Mud Lake, which flows to Clear Lake, and thence to Galveston Bay.

Habitat

In spite of heavy impacts by development over the years, the Armand Bayou watershed retains some very unique and valuable natural areas or habitat.¹⁷ Lower Armand Bayou is one of very few unchannelized stream segments in the Houston metropolitan area. People throughout the region consider the habitat in this watershed to be one of the most important amenities in the Houston-Galveston area.

The natural areas of the Armand Bayou watershed are much

¹⁷Habitat refers to natural areas that are suitable for wildlife, and that retain at least some of their natural character. The terms "habitat" and "natural areas" are used interchangeably in this document. Open space refers to any undeveloped area and includes natural habitat as well as parks and pastures.

¹⁸9,000 acres of prairie pothole habitat in the watershed, which is about 30% depressional wetlands, with about 1 ft average depth.

more than just beautiful areas to enjoy. These areas provide a variety of services that come without cost, but which cost dearly when the natural areas are gone and the lost services must be replaced. Depressional wetlands, i.e. prairie pothole wetlands, in the watershed, for example, provide flood detention. In the Armand Bayou watershed, prairie pothole wetlands provide at least 3,000 acre-feet of detention, 18 over and above the natural storage of the native soils in the area.

Natural features in the watershed also act to clean runoff. Rainfall that falls on natural areas soaks into the ground or is slowed and filtered as it courses through vegetation. Without the natural prairie pothole wetlands, much of the rainfall now ends up as runoff. The fraction that soaks into the ground continues to help recharge underground aquifers and helps to maintain a constant flow of water into the bayous and bay.

The natural areas of the watershed are critical habitat for a variety of wildlife that still exists in this area. The Armand Bayou Nature Center, for example, ...

"is home to more than 370 species of birds, mammals, reptiles, and amphibians including white-tailed deer, armadillo, swamp rabbits, bobcats, coyotes, turtles, alligators, frogs, and venomous and non-venomous snakes. Over 220 species of birds reside or rely on the Nature Center as a safe resting place on their long migratory journeys. The Nature Center lies along the Central Flyway, which is the largest migratory bird route in North America. ... The vegetation of Armand Bayou is characteristic of the East Texas coastal plain. The bayou lies in a biological transition zone between the southern mixed hardwood forest, the coastal prairie, and the coastal salt marshes. The site contains the remnants of one of the few remaining native prairies, small areas of shallow, brackish marshlands, and bottomland hardwood or riparian woodland areas. These areas are historically and ecologically important and require constant efforts in preservation and restoration."19

Species lists are provided in Appendix E. Many of these lists were developed from range maps of the species, and all of the species have not necessarily been observed and documented in the watershed. These distinctions between sources of data are noted in the lists.

Because of the goods and services provided by natural areas, it is entirely appropriate to refer to them collectively as part of our "green infrastructure." It would be very difficult to live and do business without the "gray" infrastructure of roads, electric power grids, etc. Lack of green infrastructure in this watershed could likewise cause serious disruptions (vastly increased flooding, for example). Green infrastructure can save money by providing ecological services that would be expensive to replace by gray infrastructure. Green infrastructure also improves the quality of life for area residents.

Armand Bayou, like many of the larger bayous, is lined with forest along its lower reaches. Forestlands are usually associated

¹⁹Armand Bayou Nature Center website (http://www.abnc.org)

with ancient and modern stream drainages. Today almost all, if not all, of the broad marshy valleys of the watershed have been drained. Almost all or all of the marshy sloughs and wide, shallow bayous have been converted into ditches above the tide, including Armand Bayou.

Many of the tidal portions of the bayous have also been channelized, though the lower portion of Armand Bayou has thus far escaped this flood control measure. It contains one of the longest unchannelized stretches of bayou in the region. In addition, it still hosts large areas of upland prairie, riparian forest, and bottomland and flatwood hardwood forests.

Terrestrial Habitats

The Armand Bayou Habitat Map (Figure 3) shows three habitat types for the watershed:

Coastal Flatwoods are woodlands or forests with a dominant overstory of willow oak. Understory plants include palmettos and wood oats. Included in

this classification are narrow bands of riparian floodplain forests along the lower reaches of Armand Bayou and Big Island Slough. These riparian forests are characterized by elms and ashes.

Prairie Pothole Complexes are prairies characterized by depressions called potholes and small knolls called mima or pimple mounds. This category is further subdivided by relative preservation of potholes and pimple mounds: PP-1 for excellent preservation and PP-2 for moderate preservation. Undisturbed grassland vegetation of the coastal prairie pothole complexes consists of big bluestem, little bluestem, gamagrass, Indiangrass, switchgrass, etc. Few areas in the watershed have large expanses of this "tallgrass" prairie grasses left, but significant patches of these grasses can be found in the watershed.

Other Prairies are mainly clayey prairies without the pimple-mound complexes.

Just over half the watershed is in open space (about 21,000 land acres and about 1,000 acres of open water). Of that amount, about 14,000 acres could be considered as "significant" habitat (i.e. relatively undisturbed).

For natural areas to be functional, either as "green infrastructure" or as habitat for wildlife, size and continuity of individual areas becomes very important. In simple terms, the larger the area, and the more connected to other areas, the better it functions. Most

²⁰Biederman, Robert. 2003. Body size and area-incidence relationships: Is there a general pattern? Global Ecology and Biogeography. 12:381-387. ²¹Ibid.



wildlife has some very specific areal requirements for sustainable habitat. Wildlife habitat in the Armand Bayou watershed has long been depleted well below the minimum requirements for bears and other large species (which may need up to a few thousand acres per animal). Yet, enough contiguous wildlife habitat is still present to support deer, bobcats, hawks, and similar species.²⁰

How much land would be required to sustain a fully functioning Gulf Coast Prairie ecosystem is not known, but given that larger mammals, such as bears, require well over 7,000 acres to thrive, ²¹ a good guess might be in the range of at least 10,000 acres in a single patch. No single, contiguous habitat fragment in this watershed approaches this figure, but a few fragments between 1,000 to 2,500 acres with important ecological functionality remain. A number of habitat fragments in the 300-600 acre range also may be found in the watershed.

The value of small habitat fragments increases greatly if they are interconnected by habitat "corridors." The functionality of these corridors increases as their widths increase, but even narrow corridors can be important. A fair amount of connectivity remains between the habitat fragments of the watershed. A little planning could insure this connectivity remains in place and is even increased.

Aquatic Habitats

The Armand Bayou watershed is home to several aquatic habitat types, including open water habitat of the freshwater to brackish bayou and the emergent marshes found within it. These marshes historically filled Mud Lake and virtually disappeared when

subsidence resulted in the drowning of these habitats within the last 50 years. In recent years, the Nature Center and partners have restored approximately twelve of these habitats. The narrow strips of restored wetlands are too small to be shown on the map.

Salt marsh communities are found in the lower reaches of the bayou in high salinity areas. Prevalent species include smooth cordgrass and marsh elder. Brackish marsh inhabits the transitional zone between salt marsh and fresh marsh and is affected by variations in water levels and salinities. In general, the brackish marsh is dominated by marshhay cordgrass and saltgrass. Fresh marshes are primarily found in upper reaches of the bayou that are affected by saltwater flooding only during large tropical storms or hurricanes. The fresh water in these marshes is sufficient to maintain a low salinity suitable for such species as marsh millet (or giant cutgrass), coastal arrowhead, and squarestem spikesedge.

The emergent marshes present in Armand Bayou and its tributaries serve as nursery and forage areas for a number of aquatic organisms from different levels of the food chain. Several commercially and recreationally important species are found in the bayou as well. Species of finfish and shellfish found in Armand Bayou include brown shrimp, freshwater goby, mosquitofish, gulf killifish, sailfin molly, sheepshead minnow, tidewater silverside, striped mullet, pipefish, Atlantic croaker, catfish, and spotted seatrout.

Armand Bayou likely featured submerged aquatic vegetation in areas of shallow, sandy flats. Subsidence and turbidity associated with human activities have eliminated any naturally occurring beds. Nature Center planted Widgeongrass (Ruppia maritima), a species of freshwater tolerant submerged aquatic vegetation, in several apparently suitable areas recently, but these attempts have been largely unsuccessful. Whether physiological conditions, substrate quality, depredation from exotic herbivores, or other factors caused the failures of these restoration efforts is unknown.

Species lists are found in Appendix F.

Invasive Species

Several invasive species are currently found in Nature Center, several of which have caused ecologically significant problems, and others are expected to create future problems. Water hyacinth, hydrilla, and other invasive aquatic plants have created serious problems in freshwater reaches in the Bayou itself, while elephant ear and other emergent plants have displaced productive native wetland plants that serve as important sources of food, substrate, and shelter along the Bayou's edge. Giant salvinia, a devastating aquatic weed, has been found in local water bodies, and presents a potential threat to Armand Bayou. Deep-rooted sedge is an extremely aggressive emergent freshwater wetland plant. This sedge is likely to have already established local populations within the Armand Bayou watershed. These aquatic plants are difficult to control and can cover the water's surface, shading submerged vegetation.

Among invasive aquatic fauna found in the watershed, channeled applesnails are herbivorous gastropods native to South

America. The applesnails are recent invaders that tolerate a variety of salinities and can decimate aquatic vegetation. They are also thought to serve as a vector of disease and parasites. They are suspected of destroying restored widgeongrass beds in the Bayou, and scientists are concerned that this prolific herbivore will cause substantial damage to freshwater vegetation in coming years.

Terrestrial invasives in the watershed negatively impact coastal prairie and flatwood habitats by displacing native vegetation and radically altering the overall habitat, oftentimes faster than the native fauna can keep up with. The Chinese tallow tree is a prominent example of an invasive tree that can completely overtake and change native habitat. Introduced in the area in the 1920's, this tree has completely taken over thousands of acres of native coastal prairie, displacing native flora and disrupting native fauna. In addition to impacts on wildlife, invasive Chinese tallow woods likely alter the hydrologic balance in the area. The tallow trees transpire much more soil moisture than the native grasslands and thus may decrease underground freshwater inflows into Armand Bayou and its tributaries. Other species of invasive plants, such as vasey grass, elephant ear, and Chinese privet, also out-compete native vegetation.

Species of terrestrial invasive animals include the fire ant and feral hog. Fire ants impact ground nesting bird populations, while feral hogs, through their rooting behavior, can leave areas devoid of vegetation, robbing terrestrial natives (e.g. white tailed deer) of their food supply. Nutria is a species of herbivorous rodent native to South America, which has caused extensive damage to wetlands in Louisiana, and is found in the Armand Bayou watershed.

All of these species impact native plants and animals directly or indirectly. Control of invasives is costly in terms of necessary human and monetary resources. The losses to habitat that result can be irrevocable if the species are allowed to spread unchecked. Resource managers and concerned citizens are waging a prolonged battle against invasive species in the watershed. Nature Center staff and volunteers implement range management techniques such as the bush-hog and controlled burns to contain the spread of Chinese tallow in its prairies. The Galveston Bay Estuary Program and the U.S. Fish and Wildlife Service have partnered with the Nature Center to reclaim dozens of acres of historic prairie areas converted to tallow forests, and to control hydrilla in the bayou. Serious resource constraints hamper the ability of managers to protect the biological integrity of the Nature Center against the effects of invasive species. This is compounded by the fact that few state- and nationally-funded programs geared specifically toward the control and prevention of invasive species exist. However, given the ecologic and economic impacts of invasive species, control and prevention will likely continue to rise as a priority. To balance these impacts, resources dedicated to these ends will need to rise as well.

Protected Lands

While most of the natural areas in the watershed are subject to loss through development, a few significant areas have been protected. Only a few private landowners with extensive open



space landholdings in the watershed remain. Kinder-Morgan, which currently owns a gas complex in the center of the watershed, is one of the largest. Exxon Pipeline and Exxon Production also own significant holdings in the watershed.

Armand Bayou Nature Center

Armand Bayou Nature Center (Nature Center) is one of the largest urban nature preserves in the country, and protects 2,500 acres. The preserve was established in 1974. The land is owned by Harris County, but is leased to the Nature Center through a 99-year lease. Although no conservation easement or other mechanism for permanent preservation is in place, the lease contract contains clauses to allow the lease to rollover indefinitely, and ABNC would keep the land open.

Armand Bayou Coastal Preserve

The Armand Bayou Coastal Preserve is one of just four Coastal Preserves along the Texas Gulf Coast. This preserve consists of about 300 acres mainly confined to the main channel of Armand Bayou. The Armand Bayou Coastal Preserve is leased from the General Land Office by the Texas Parks and Wildlife Department. This arrangement limits construction adjacent to this preserve. The boundary of the preserve is the mean high water mark and the upper tidal limit of the Bayou, which is roughly 0.5 mile downstream of Genoa-Red Bluff Road.

FEMA Buyout

As a result of the 1998 Tropical Storm Francis, the City of Pasadena removed approximately 9 acres from the floodplain via a



Armand Bayou watershed protected lands

PHOTO BY STEPHAN MYERS 23

FEMA buyout of 16 homes in the year 2000. Approximately another 14 acres was removed from the floodplain in 2002 through a joint buyout of 44 homes by Harris County and the City of Pasadena after the 2001 Tropical Storm Allison. These properties are required by FEMA to remain permanent open space and contain perpetual restrictions in each deed prohibiting them from being developed with any structure.

Detention Basins

Detention basins in the watershed range from small commercial systems owned by business owners to large systems serving hundreds of homes owned by community associations, as well as some very large regional systems that are owned by the City of Pasadena or Harris County Flood Control District. While some jurisdictions in the watershed have for many years required stormwater detention to mitigate development impacts, others have only more recently begun to do so. These basins can be designed for wet-bottom or dry-bottom detention. As wet-bottom basins, they may provide habitat for aquatic species. They may also be planted with native prairie vegetation. While detention basins are not protected land, the water storage volume they were designed to hold must be maintained. A detention basin could possibly be redeveloped if the water storage volume was mitigated to a nearby site.

Other

In addition, some other large parcels of land in the watershed are in public ownership, but not necessarily with legal/institutional protections. For instance, several hundred acres of undeveloped coastal prairie and flatwood forest areas lie within the Johnson Space Center, near Horsepen

Bayou and Mud Lake. NASA currently leases the land from Rice University. No easement or formal conservation designation appears to be in place, but no plans to terminate the lease in the near future, or to further develop existing natural areas, are known.

Also, the University of Houston-Clear Lake (UHCL) campus straddles Horsepen Bayou, a tributary of Armand Bayou. The four-hundred-acre campus includes approximately 150 acres of riparian forest areas that are planned to remain wild in perpetuity. However, no easement protects this area. Additionally, a 37-acre tract at the intersection of Middlebrook Road and Space Center Boulevard has been donated to UHCL from NASA, and is to be used for environmental studies.



Possible Action Items Toward Plan Implementation for Habitat

To accomplish the Watershed Partnership's goal to "protect and restore valuable habitat areas through the watershed," Phase II action items may range from planning to restoration to acquisition. Some examples for the Phase II planning process could be:

- 1. Prioritize remaining open space for preservation.
- 2. Develop funding sources for placing critical habitats in the public domain.
- 3. Expand the riparian vegetation buffer along Armand Bayou and incorporate management of the buffer into flood control plans.

24 PHOTO BY ANN BRINLY



 Work with private landowners of undeveloped land to develop land management plans that restore and enhance native prairies and riparian ecologies.

Water Quality

"Water quality" is a complex concept, comprised of physical, chemical, and biological components. Taken individually or collectively, these components are indicators of the environmental condition

Sampling locations for Armand Bayou

of a water body. The environmental condition of water bodies of the Armand Bayou Watershed can be described in different ways. For instance, some studies indicate that Armand Bayou has a diverse fish population indicative of "good" water quality. Conversely, Armand Bayou and its tributaries have experienced low concentrations of dissolved oxygen and fish kills, indicative of impaired water quality.

Since water quality data have only been collected for about thirty years, we cannot be certain if low dissolved oxygen levels occurred in the bayou prior to settlement, when the watershed was in its original condition. But as noted in the Introduction, major changes to the natural landscape have taken place resulting in impervious surfaces. These changes alter the natural hydrology and lessen the pollutant-filtering abilities of the soils and vegetation. The resulting increased storm water runoff, carrying pollutants such as fertilizers, pesticides and oil from our urban and suburban landscapes, can be detrimental to water quality.

In order to protect water quality, the Texas Commission on Environmental Quality (TCEQ) establishes water quality standards. The Texas Surface Water Quality Standards are designed to establish numerical and narrative

goals for water quality and provide a basis for which TCEQ regulatory programs can implement and attain those goals. In Armand Bayou, standards are set to be protective of three categories of water use:

- 1. Aquatic life use designed to protect plant and animal species that live in and around the water, such as standards for dissolved oxygen concentration;
- 2. Contact recreation designed to lower the probability of human illness from swimming and other water sports involving direct contact with the water, such as standards for fecal coliform bacteria concentration; and
- 3. Fish consumption designed

to protect consumers from consuming fish or shellfish that may be contaminated by pollutants in the water, such as standards for mercury concentrations in fish tissue.

Various entities monitor water quality on a regular basis in the Armand Bayou Watershed, including the TCEQ, City of Houston Health and Human Services Department, and local Texas Watch citizen monitors. Each entity has its own set of monitoring stations, which are coordinated by the local Texas Clean Rivers Program partner agency, the Houston-Galveston Area Council. In addition to water quality monitoring, TCEQ assesses the data to compare actual water quality conditions to the established standards. The TCEQ assessment determines which water bodies are meeting the standards set for their use and which are not. Water bodies are considered impaired by the TCEQ if they do not meet applicable water quality standards or are threatened for one or more designated uses by one or more pollutants.

In fact, the tidal and above tidal portions of Armand Bayou are currently listed on the state's list of impaired water bodies, or the State of Texas Clean Water Act Section 303(d) List) because they did not meet TCEQ dissolved oxygen standards. Water quality samples evaluated in 1998 indicated that dissolved oxygen levels were periodically low, which could stress the fish community and other aquatic life.

In response to these data findings, the Texas Commission on Environmental Quality initiated a study in 1999 to determine the extent and severity of the low dissolved oxygen levels and the appropriateness of the water quality standard for aquatic life use. The initial analyses of the new data revealed that, while the dissolved oxygen concentrations were often low during hot weather, no indication was found that the aquatic life community was impaired. Nor did the study find oxygen-reducing pollutant(s) that would need to be controlled.

Because the 1999 study was inconclusive, a Total Maximum Daily Load, a detailed water quality restoration assessment, was not deemed appropriate to protect aquatic life in Armand Bayou. The TCEQ collects dissolved oxygen, nutrient, and chlorophyll data on a quarterly basis in Armand Bayou. These data will be used to help determine the causes of the low oxygen levels. Also, TCEQ has collected additional data on fish communities to help evaluate the effects of the Armand Bayou water quality regime.

Armand Bayou Water Quality Assessment

For the purposes of this watershed plan, data from the time period of 1998-2003 for eight key parameters — salinity, dissolved oxygen, chlorophyll-a, nutrients, bacteria, water clarity, sediment contaminants, and biological data — were chosen to assess the current state of water quality in Armand Bayou. Some of these parameters were compared to TCEQ water quality standards, although water quality can be less than optimal even when the water quality standards are attained. The standards were designed to cover a large range of water bodies, and represent a minimum for regulatory purposes. These standards may not be as protective of the watershed as

desired by the Armand Bayou Watershed Partnership

To facilitate review, Armand Bayou and its tributaries were partitioned into seven distinct reaches. Four are on the mainstem: Mud Lake (the lower tidal reach downstream of the confluence with Horsepen Bayou), Middle Tidal (from the confluence with Horsepen Bayou to the confluence with Big Island Slough), Upper Tidal (near Oil Field Road), and Above Tidal (near Genoa-Red Bluff Road). The other three reaches represent major tributaries: Spring Gully, Big Island Slough, and Horsepen Bayou.

Descriptions
and a summary of
findings for each of the
selected parameters
are summarized below.
A detailed discussion
of the water quality
assessment is located in
Appendix F.

Salinity

Salinity, a measure of the concentration of dissolved salts in the water, is important

because living organisms, both plant and animal, are each adapted to live within a certain salinity range. As Armand Bayou is a tidally influenced water body, it will have generally decreasing concentrations of salt as one moves from the mouth of the bayou to the headwaters.

Salinity, which is usually reported in parts per thousand (ppt), ranges from less than 1 ppt in fresh water to 35 ppt in the salt water of the Gulf of Mexico. Since Armand Bayou is located in the Galveston Bay Estuary, a mixing zone for fresh and salt water, salinity naturally fluctuates with rainfall and runoff. Salinity is low during wet periods and higher during dry periods at the same location. The salinity of Armand Bayou and its tributaries ranged from 0.2 ppt to 20 ppt, typical of a low salinity estuarine system





(Appendix F, Table 1). In addition to the three tidal segments of the mainstem, much of Horsepen Bayou and Big Island Slough are also affected by tides, so periodic higher salinity values are to be expected there.

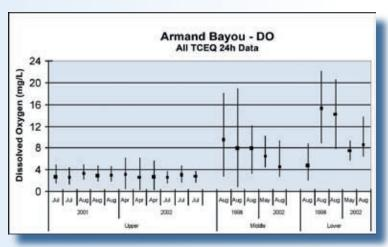
Dissolved Oxygen

Dissolved oxygen is the concentration of oxygen in the water body as reported in milligrams per liter (mg/L). Dissolved oxygen is the traditional measure of aquatic health because aquatic organisms depend upon it; they will suffer if concentrations become too low. In the worstcase scenario, fish kills can result from very low concentrations (less than 2 mg/L). On the other hand, high concentrations of dissolved oxygen (greater than 10 mg/L) result from excess photosynthesis, which can also be detrimental to the water body (see Chlorophyll-a on page 28).

Dissolved oxygen

concentration is dependent upon the temperature of the water, salinity, aeration from wind and water turbulence, the presence of oxygen-demanding substances and living organisms. Dissolved oxygen levels typically fluctuate in a daily cycle, with higher levels in the afternoon due to photosynthesis, and lowest levels in the early morning due to respiration (the use of oxygen by living organisms).

Dissolved oxygen levels in Armand Bayou may have been affected by accelerated subsidence (see Subsidence section). As the bayou deepened and widened, much of the fringing riparian forest was destroyed. Instead of being covered by a tree canopy, the bayou now has open water areas devoid of shade, which could result in higher temperatures and lower dissolved oxygen levels.



Dissolved oxygen data from Armand Bayou at Oil Field Road (Upper), Bay Area Boulevard (Middle) and Mud Lake (Lower). (Source: Previously unpublished TCEQ data)

The state water quality standard for dissolved oxygen in the tidal portion of Armand Bayou (from the confluence with Clear Lake to a point 0.5 miles downstream of Genoa-Red Bluff Road in Pasadena) is a minimum daily average of 4 mg/L. The above tidal portion (from a point 0.5 miles downstream of Genoa-Red Bluff Road in Pasadena to a point 2.5 miles upstream of Genoa-Red Bluff Road) requires a minimum daily average of 5 mg/L.

Dissolved oxygen can be measured either by instantaneous ("grab") samples or by continuous instrument monitoring over a 24-hour period. Overall, the grab samples indicated that dissolved oxygen was lowest in the Upper Tidal reach of Armand Bayou, averaging 4.4 mg/L at the surface and 3.5 mg/L below the surface. Dissolved oxygen levels in Mud Lake, Horsepen Bayou and the Middle Tidal reaches were generally high, with only a few surface readings that fell below 4 mg/L (Appendix F, Table 2). It is important to note that some of the grab samples utilized in this assessment were taken in the afternoon, after a day of photosynthesis, and, therefore, may not reveal the actual minimum dissolved oxygen in the water body.

To better determine the minimum dissolved oxygen levels experienced by a water body, instruments were deployed that measured the oxygen levels every 15 minutes throughout the day and night. The graph illustrates the dissolved oxygen range measured in different parts of Armand Bayou (the Upper, Middle, and Lower Tidal reaches) over several distinct 24-hour periods. Each month, the measurement was taken at the same location for each reach of the bayou. Each vertical line represents the dissolved oxygen range from one 24-hour period and the square indicates the average dissolved oxygen for that 24-hour period. This graph shows that the Upper Tidal reach experienced very low dissolved levels frequently, while the Middle and Lower Tidal reaches experienced both very high and very low dissolved oxygen values in a single day. Values above 10 mg/L indicate the presence of an algal bloom, while values below 4 mg/L do not meet the minimum water quality standard. While the grab samples have the disadvantage that unrepresentative

concentrations may result if samples are not taken in the morning, the pattern of lowest dissolved oxygen in the Upper Tidal reach was consistent in both types of samples.

Dissolved oxygen studies are currently being undertaken by the Texas Commission on Environmental Quality in order to address the need for a Total Maximum Daily Load.

Chlorophyll-a

Chlorophyll-a is a measure of a photosynthetic pigment in green plants in micrograms/liter ($\mu g/L$), and is an indicator of the algal population (phytoplankton). Phytoplankton are microscopic algae that drift in the water, harnessing the energy of the sun and making it available to living organisms. Through this mechanism, they form the base of one of two types of food webs in the Galveston Bay system. Additionally, dissolved oxygen is produced as a byproduct of algal photosynthesis. While phytoplankton are beneficial through this energy capture and oxygen production, excessive concentrations of phytoplankton, or algal blooms, can become detrimental to a water body. These blooms, which require high amounts of dissolved oxygen when they respire at night or when decomposing following death, are usually caused by excess nutrients in the water. Thus, chlorophyll-a is an important measure of bayou health.

In Armand Bayou, average chlorophyll-a values were highest in the Mud Lake, Middle Tidal, and Horsepen Bayou reaches, where the dissolved oxygen levels were also very high (Appendix F, Table 3). Chlorophyll values above 20 µg/L are generally considered detrimental; the average values in these three segments exceed that threshold, sometimes by a large margin.

Nutrients

Nutrients are necessary for the growth of plants, including phytoplankton. Low concentrations of nutrients can reduce plant growth and therefore impede the production of food for dependent living organisms, while excess concentrations can cause algal blooms. Nutrient concentrations are sometimes measured to determine water quality as it relates to non-point source (storm water runoff) pollution and wastewater treatment. Nutrient parameters measured in Armand Bayou and its tributaries included ammonia and total phosphorus, reported in mg/L. Another important parameter, nitrate-nitrite, was not included in this assessment because a complete data set for Armand Bayou was not available.

Both ammonia and total phosphorus values were high in Horsepen Bayou while only phosphorus was elevated in Mud Lake and Middle Tidal reaches (Appendix F, Table 4). These are the same areas that exhibit high chlorophyll-a concentrations and high dissolved oxygen.

Fecal Coliform Bacteria

Fecal coliform bacteria are present in the intestines of animals. They are an indicator of the presence of human or animal waste in the water and thus are an important public safety measurement.

Fecal coliforms themselves do not typically cause illness in humans, but their presence indicates that other disease-causing microbes could be present. A screening level for individual samples has been set at a maximum 400 colonies (cfu)/100ml to be protective of swimmers. After a heavy rain event, most water bodies will have high fecal coliform levels. If the screening level is exceeded by more than 25% of the individual samples, the water body will be listed as impaired by the TCEQ.

Based upon the screening level, fecal coliform bacteria counts were high in about 20% of the samples collected in Armand Bayou and its tributaries (Appendix F, Table 5). No obvious differences among the reaches were found.

Water Clarity (Turbidity)

Water clarity is a measure of the amount of sunlight that can penetrate the water column. Clarity is decreased by the presence of suspended and dissolved materials, which may be from living matter such as phytoplankton or from non-living matter such as sediment. Since submerged plants need sunlight for growth, this is an important parameter. Waters that have low clarity are said to be turbid. The degree of turbidity can be measured by the use of a Secchi disk, a black and white disk that is lowered into the water to the point just above where the disk is no longer visible. That point, measured in meters, is referred to as the Secchi depth.

The data indicate that water clarity averaged the lowest in the Mud Lake and Middle Tidal reaches (Appendix F, Table 6). Local waters are noted for their relatively high turbidity. However, it is important to track turbidity, since man-made inputs from construction sites, urban development, and other land use changes may artificially decrease water clarity.

Sediment Contaminants

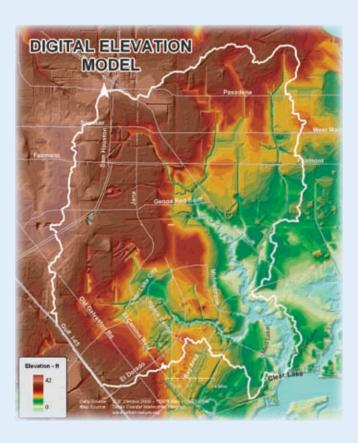
Contaminants in sediments may cause adverse effects to living organisms. Many pollutants are transported into the waters of the Galveston Bay area attached to sediment particles. These compounds may remain in the sediments for many years and can be passed up the food chain to humans. Contaminants in the sediments may include metals or organic compounds that originate from natural or man-made sources. Some metals of concern and their potential sources include:

- arsenic (from fossil fuel combustion and industrial discharges);
- barium (from oil and gas drilling muds, bricks, tiles, and rubber);
- cadmium (from corrosion of alloys and plated surfaces, electroplating wastes and industrial charges);
- chromium (from corrosion of metal plated surfaces, electroplating wastes, and industrial discharges);
- copper (from corrosion of copper plumbing, anti-fouling paints, and electroplating wastes);
- lead (from leaded gasoline, batteries, and exterior paints and stains);
- mercury (from natural erosion and industrial discharges);
- nickel (from nickel plating and batteries); and

28 PHOTO BY STEPHAN MYERS







zinc (from tires, galvanized metal, and exterior paints and stains).

Sediment was sampled for metals twice in 2002 by the TCEQ. In those samples, no metal concentrations exceeded screening levels that are associated with adverse effects in living organisms. See Appendix F for further discussion.

Biological Data

The study of water quality in the Armand Bayou watershed would be incomplete without an assessment of its dependent living organisms. The Texas Commission on Environmental Quality collected data on biological parameters from three sites in 2002. The data are currently being evaluated by the agency, along with data collected by Parsons, Inc. for its "Report for Water Quality and Biological Characterization of Armand Bayou, Houston, Texas, (May, 2000)."

Fish kills are sudden die-offs of significant numbers of fish and they indicate that an aquatic environment has become unsuitable. Fish kills may be caused by low dissolved oxygen, spills of toxic materials, or extreme temperatures. Records show seven major fish kills in the Armand Bayou watershed since 1971; most located in the tributaries (Appendix F, Table 7). Four were attributed to low dissolved oxygen. The fish kills were short in duration.

Flooding and the Water Quality Connection

In addition to damage to the built environment, flooding brings a large volume of pollutants from the Armand Bayou Watershed to its water bodies. In the built environment, contaminants such as excess sediment from construction areas and eroding land, fertilizers, pesticides, oil and grease and floatable trash are transported to Armand Bayou and its tributaries. While the concentration of these contaminants may be low due to the large volume of water transporting them, the actual loading (the concentration multiplied by the runoff volume) of these contaminants can be detrimental. In addition, the biological component of water quality can be harmed as abnormal high stream flows, resulting from increased impervious surfaces and storm sewer infrastructure, scour the bayous and streams of natural habitat.

Possible Action Items Toward Plan Implementation for Water Quality

To accomplish the Watershed Partnership's goal to "enhance water quality to minimize fish kills, maintain aquatic diversity, and provide safe contract recreation opportunities," Phase II action items may range from increased monitoring to improved management of runoff pollution. Some examples for the Phase II planning process could be:

- Utilize automated dissolve oxygen sampling to better capture potential impacts to the aquatic life community.
- 2. Incorporate water quality features in detention basins.
- 3. Plant trees along streams to provide stream cover, which would reduce water temperatures and improve dissolved oxygen values.

Flooding and Stormwater Management

Flooding is a natural occurrence for any river or bayou. The Armand Bayou watershed is even more prone to flooding because of several conditions that make stormwater management a challenge. The Texas Gulf Coast is a semi-tropical environment capable of receiving substantial amounts of rain in a given event. The average annual amount of rainfall for the Armand Bayou watershed is approximately 48 inches. Occasional tropical storms and hurricanes cause heavy accumulations (several inches per hour) in a very short time. The topography of the area is extremely flat with a slope of less than one foot per mile. This, coupled with heavy rainfall, results in slow-moving runoff. Additionally, hurricane force winds are often accompanied by storm surges that cause the bayou to flow backwards as the storm comes ashore. The proximity of the watershed to the Gulf of Mexico and Galveston Bay, and its low overall elevation, means that ocean tides also affect the area. Furthermore, the generally clayey soils have relatively slow infiltration rates, further exacerbating the flooding potential.

Pre-settlement runoff was significantly different than it is today. With the large amount of flat lands in the watershed, the wetland depressions, and the stream associated vegetation, seasonal and peak rainfall patterns of Armand Bayou would have been very different. Less water ran off, and ran off over a longer period of time, after each storm event.

In an effort to drain large flat areas of the watershed, early settlers constructed ditches. The more modern human influences of development in the watershed have resulted in the creation of more hard surfaces. As rain falls on these developed sites, the volume that runs off is increased. Rain also flows across these smooth surfaces faster, creating expedited rates of runoff. In the development process, these two effects must be mitigated in order to maintain upstream and downstream flow conditions.

The region as a whole has also experienced significant land subsidence due to ground water withdrawal. The upper portion of the watershed has subsided more than the lower portion, which has resulted in a flattening of the stream gradient and, therefore, slower runoff.

Stream Infrastructure

Stream Facts

Basic stream facts — including such information as stream segment length, sub-basin area, approximate number of outfalls into each segment, and size and capacity of detention basins — are shown on the spreadsheet provided as part of Appendix H to this report.

Flows

The point of discharge of the Armand Bayou Watershed into Clear Lake is at NASA Parkway, approximately 3.4 miles upstream from Galveston Bay. According to the Clear Creek Regional Flood Control Study Report, the maximum allowable discharge rate of Armand Bayou, to prevent downstream flooding in Clear Lake, is 24,827 cubic feet per second for the one-percent event. ²² The City of Houston Wastewater Treatment Plant located adjacent to Horsepen Bayou contributes a maximum allowable discharge of 47.9 cubic feet per second, with an average discharge of 15.5 cubic feet per second.

Pre-settlement water flows would have been substantially different than those seen today. Because many natural surfaces have been paved over, much of the rainfall runs directly into the bayous, without infiltrating into the soil as much of it would have done prior to development. The water that was stored in the natural wetlands and that seeped into the soil would have provided a more constant "base" flow in Armand Bayou and its tributaries than seen today.

A common misconception is that the very clayey soils that are so common in this watershed differ very little from hard surfaces such as asphalt or concrete. While clayey soils do take on much less water than sandy soils (particularly in the winter), the clayey prairie soils in this watershed in their native state were able to absorb much more water than an impervious surface such as concrete, which absorbs no water at all. The naturally high amount of organic matter in the native prairie maintained good structure in the soil, which allowed a relatively high amount of water to seep into the soil.

The paving over of natural surfaces greatly aggravated flooding in the watershed. Increasing the runoff rapidly exceeded the receiving capacity of the bayou channels. It is important to remember, however, that flooding was a natural and frequent occurrence in this watershed. Prior to settlement, very few natural streams were present in the watershed, so that once the capacity of the vegetated wetlands and the infiltration capacity of the soil were exceeded (a not infrequent occurrence in the winter months when the soils swell shut), water would collect and stand until it could slowly run off. Paving has affected mainly the smaller storms. A large storm, such as Allison, would have caused flooding regardless of development in the watershed.

Types of Flooding

Three types of flooding occur in the Armand Bayou watershed: stream flooding (overbank), outside the floodplain flooding, and coastal flooding (storm surge).

Stream Flooding

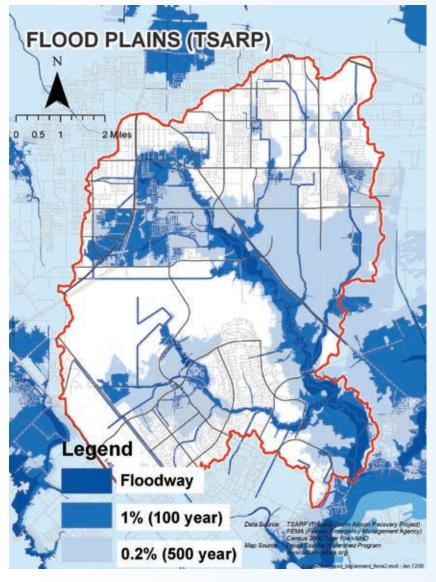
Shallow floodplains exist throughout much of the county and incorporate thousands of residences and businesses. Flooding begins when the channel capacity is exceeded and usually lasts for hours rather than days.

Outside the Floodplain Flooding

Another flooding scenario is caused by ponding and overland flow, and can occur almost anywhere. When intense local rainfall exceeds storm sewer or roadside ditch capacity, the water can pond in the streets enough to flood residences that are not necessarily near a creek or bayou.

The water will seek a path to the channel by flowing overland

²²The "one-percent" event is the rainfall amount that has a one-in-100 chance of occurring in any given year. This has also been termed the "100-year" event in the past, but that term implies that the rainfall event should only occur once in 100 years, which is a less accurate way of conveying the chances.



(sheet flow). When residences and other structures are in that path, additional flooding can occur. This type of flooding is not identified on the Flood Insurance Rate Maps.

Coastal Flooding

Coastal flooding occurs when unusually high tides or hurricane surges inundate low-lying structures. Ground subsidence can result in more frequent and severe coastal flooding.

Subsidence and Flooding

When subsidence causes an increase in the stream gradient (the slope), flooding generally decreases. When the stream gradient decreases, flooding generally increases. The subsidence from 1906 to 1978 caused the stream gradient to decrease along Armand Bayou and most of its tributaries, and, therefore, created more flooding.

Tide and storm surge heights are not affected by subsidence. However, in tidal areas in the watershed, an increase in the amount of terrain inundated by tidal and storm surges is directly correlated to subsidence: The land is lower, but the tide and storm surge heights are unchanged; hence, these natural occurrences inundate more land.

Subsidence is not reversible, but can be controlled, as illustrated by the actions of the Harris-Galveston Coastal Subsidence District, created in 1975. Since then, implementation of the Subsidence District's plan has halted the accelerated subsidence in the watershed.

Changing Floodplains

Flooding is a natural occurrence, but flooding problems are exacerbated by urbanization. Urbanization has resulted in increased runoff, which has overwhelmed natural channel capacities. The first large-scale development began about forty-five years ago, and development has proceeded rapidly since that time. With the creation of the regulatory floodplain around 1970, development approvals within the floodplain have generally ceased. Certain developments built outside the floodplain prior to 1970 exist in what is now the current floodplain. Many of those structures experience repetitive flooding.

New and better analytical tools have been developed, which have improved the mapping of floodplains. New floodplain maps, based on land elevations determined using LIDAR (Light Detection And Ranging), are becoming available from the Harris County Flood Control District (See www.tsarp.org).

Areas Experiencing Repetitive Flood Losses

In response to the skyrocketing cost of these insurance claims for the National Flood Insurance Program, FEMA began offering funds through the

Hazard Mitigation Grant Program to remove those homes that have the greatest likelihood of flooding multiple times. From 1998 to 2003, more than 60 homes in Pasadena were removed from the floodplain in the upper watershed, and that land has been protected from future development.

As of 2003, the areas eligible for buyout using FEMA hazard mitigation funds have been Cresthaven Estates, and Bliss Meadows, south of Spencer Highway. The portion of Armand Bayou near Spencer Highway at Denkman and Trebor Streets has also experienced repetitive flooding losses. Approximately 80 homes in the Spencer Village subdivision, the Brandywood apartments and the about 6 nearby businesses have suffered repeated flooding. Homes in the Country Briar subdivision (located along B115-00-00 [see Appendix I]) have also suffered repetitive flooding.

Voluntary Buyout Status

Voluntary buyout of flood-damaged homes has been a major focus in the Armand Bayou watershed. With money available

from the Federal Emergency Management Agency (FEMA), about 60 homes in the upper portion of the watershed have already been purchased (and demolished—and removed from future development) as part of recovery efforts after significant flooding events that occurred in 1998 and during Tropical Storm Allison in 2001. More buyouts may be possible if additional funds become available. Buyouts using FEMA funding are totally voluntary on the part of the seller. HCFCD may also consider voluntary buyout of other homes that are deep in the floodplain and cannot be removed from harm's way as part of the Flood Damage Reduction Plan. This Plan aims to lessen damages caused by flooding and may include a combination of structural and nonstructural elements.

Flood Insurance Study

FEMA Flood Insurance Rate Maps (FIRMs) are maps that show areas subject to flooding from a primary flooding source — typically streams — and show floodplains based on a 1% chance of flooding (sometimes 2% as well) in any given year. The FIRMs for Harris County, including Armand Bayou, were first produced by FEMA in May 1970. Subsequent revisions occurred as more reliable data became available. Most of the maps have been updated to November 6, 1996, and remain valid to date. Revisions are underway.

The FIRMs and the associated profiles reveal that the base flood elevation (BFE) downstream of Bay Area Boulevard is less than 12 feet msl for a storm surge type of event. Ground elevations in this area average 15 feet, but range from 5 to 20 feet msl. Upstream of Bay Area Boulevard, storm surge effects dissipate. The BFE downstream of Genoa-Red Bluff Road is 20 feet msl. Near Beltway 8, where ground elevations are generally 35-40 feet, the BFE reaches 30 feet msl.

The watershed's 1% riverine floodplain covers roughly 4,300 acres, or just less than seven square miles (as mapped as of December 1991). Hurricane surges in the lower reaches increase the amount of land in the 1% floodplain. During the 1% and more frequent events, the main stem and its tributaries are out of their banks. The main stem floodplain delineated on the FIRMs average more than 2,000 feet wide for the 1% storm. Segments of Armand Bayou tributaries contain the 1% event.

Detention

The concept of stormwater detention as an urban stormwater management tool is widely used throughout the Texas Gulf Coast. Detention is designed to alleviate expedited and increased runoff by collecting the rain that falls on a given site, directing it into an oversized storm sewer or basin, and detaining it from discharging into the stream or public storm sewer system until the peak flow of the stream or system has subsided. It then releases the stormwater through a small outflow pipe that is placed at an elevation below peak flow. Although detention facilities in upper reaches of a watershed have been found to reduce flood levels, detention in the lower reaches of a watershed is generally unnecessary because the objective is to flush the water out before the headwaters flow downstream.

Detention has been used to varying degrees by communities in the watershed. Detention gained popularity as a regulatory mechanism around 1980, but not all communities chose to require detention at that time. Most communities now require detention for large residential developments, and many require detention in some form for even small commercial development. Numerous private, onsite detention facilities ranging in size from less than one acre to more than 25 acres are scattered throughout the watershed.

In addition to requiring detention to offset impacts of a particular development, some communities have begun to provide large regional facilities on their own and/or in partnership with HCFCD to offset past development impacts. These facilities range in size from 35 acres to over 135 acres on upper Horsepen Bayou, Ellington Air Field, upper Armand Bayou, and near the actively developing Beltway 8 / Fairmont Parkway area.

Possible Action Items Toward Plan Implementation for Flooding and Stormwater Management

To accomplish the Watershed Partnership's goal to "reduce the impact of flooding on homes and business, using the watershed's natural ability to absorb floodwaters wherever possible," Phase II action items may range from continued use of voluntary buyouts to changing the amount of impervious cover in the watershed. Some examples for the Phase II planning process could be:

- 1. Explore all avenues for voluntary buyouts of repetitive flood loss properties.
- 2. Develop pilot projects on effective best management practices to reduce surface runoff from residential properties.
- 3. Develop ordinances to reward strategies that reduce runoff from residential and/or commercial properties.

Demographics

Who lives in the watershed? People are just as much a part of the watershed as the land, plants, and animals we have described in previous sections, and are part of what makes each watershed unique.

Examination of information available from the 2000 census reveals some interesting patterns. As shown in the first illustration, most of the development in the watershed did not begin until the 1960's, with most of the building occurring in the 1980s and 90s. The newest development is occurring in the central part of the watershed—northern Clear Lake and southeast Pasadena. Income is not evenly disturbed throughout the watershed—the wealthiest citizens live in Clear Lake and southeast Pasadena but a pocket of relative affluence is also found in Deer Park (Appendix C). The home ownership or tenure map (Appendix C) mirrors somewhat the income map but shows where the most stable populations occur—again: Deer Park, Clear Lake, and southeastern Pasadena.

The Travel Time to Work map (Appendix C) reveals how many people work in or near the watershed —time to work is smaller the closer your work is. The southern fringe of the watershed has a lot of people who work at NASA, and the Deer Park area has a significant

number that work near the Houston Ship Channel. By and large, though, most people work at some distance to the watershed.

Demographics have been changing in the watershed. One demographic map in Appendix C shows the relative proportion of foreign-born residents in the watershed. Others show that Latinos and Asians are the dominant immigrant groups, with Asian populations concentrating in the Clear Lake area and Latinos in the upper part of the watershed. The highest concentrations of African Americans are found in the southwest corner of the watershed (Webster) and in the southernmost sector of the watershed.

Public Education and Outreach

Improved stewardship and involvement by the general populace is crucial to the successful restoration and preservation of Armand Bayou. Stewardship and involvement build ownership within the community and ultimately reduce management costs. Increased involvement and better stewardship may be developed through a greater awareness and understanding of the economic and environmental value the bayou possesses.

A coordinated outreach and public education campaign is necessary to enhance understanding, change attitudes, and stimulate action of people within the watershed. With knowledge, people can make informed decisions at home in regards to conservation landscaping, vehicle maintenance, disposal of household hazardous materials, and others. They are equipped to carry out individual and community-wide projects, such as conservation landscapes, trash pick-ups, recycling, water gardens, community vegetable gardens, and use of multi-purpose open space parks. As people learn more, they are more likely to engage in the decision making process, affecting policy and management decisions.

Awareness and Stewardship

Almost every visitor to the Armand Bayou Nature Center (Nature Center) understands the beauty and value of Armand

Bayou. The water and its riparian corridor seem an intact, undamaged area; visitors are often unaware of the signs of subsidence and other human disturbance. They support the protection of this and similar natural areas. But the same patrons may not understand that they live in the Armand Bayou watershed, and that what they put on their lawns or throw on ditches or streets ends up in the Bayou itself.

In the Houston area, watersheds as a system are poorly understood. This is one of the main challenges facing the Armand Bayou watershed: how to create a sense of identity and community amongst the residents of the watershed, and an understanding of how watersheds work, so that they value the Bayou and its watershed and become effective stewards.

Current Outreach Efforts

The greater Houston region has benefited from years of water quality outreach, by various organizations ranging from the Texas Commission of Environmental Quality to the regional Houston-Galveston Area Council to more localized efforts, such as by the Nature Center. (See Appendices I and J.) While not always coordinated, the message does in fact seem to be catching on. Citizens are aware that water quality affects them as well as the environment, and have for the most part eliminated obviously detrimental actions like dumping used car oil into the storm drain. However, as mentioned above, they do not always make the connection between the storm drain in their street and the bayou ecosystem.

Generally speaking these outreach efforts can be categorized as one (or more) of the following:

Promotional Materials. These publications have been printed or are online and are often readily available; videos that can be borrowed or otherwise obtained for viewing. These are valuable to supplement presentations and to hand out at fairs and other outreach events with mass attendance. The material

is standardized, and therefore the message is presented equally to all audiences. Printed materials help reinforce a message that may be lost, as they can be read and re-read at leisure. Because they have already been produced, these promotional items can usually be obtained free of charge, even in large quantities.

Workshop and Classroom Activities. Many organizations offer workshops to provide a hands-on experience. These range from creating a wildlife-friendly habitat on school grounds to wading knee-deep into the bayou to collect and examine "bugs" (macroinvertebrates) to locally based ecology courses like Master Naturalists. In some cases, the participants enroll and attend at a specific organization's facility (as in the case of the Nature Center's EcoDays); but in other cases, educators go to schools and teach students in their classrooms as part of their school curriculum. In addition, the activities can be varied depending on the educator and the audience, for a more individualized lesson.

Public Participation Opportunities. For those seeking a greater level of involvement, numerous opportunities for direct public participation exist. Storm drain marking, regular water quality monitoring, local recycling programs, clean-up days, and other activities are organized by the municipalities and organizations in the area. These are often highly staff- or volunteer-intensive, yet regularly are reported to have the greatest impact upon participants. Such opportunities also have the ability to provide immediate, direct, and quantifiable impact upon the environment.

Much of the outreach available in the Armand Bayou area is listed in the Appendices I and J.

Possible Action Items Toward Plan Implementation for Public Outreach and Education

To accomplish the Watershed Partnership's goal to "improve awareness and understanding" and to "increase stewardship of

Armand Bayou and its tributaries," Phase II action items may range from continued developing a coordinated outreach plan to promoting Armand outreach through new venues. Some examples for the Phase II planning process could be:

- Develop and widely disseminate the results of the Phase I and Phase II plans.
- 2. Review regional, state, and national polls, and conduct local polling to determine the most effective messages to accomplish the Watershed Partnership's mission.
- 3. Develop key themes to serve as core messages to be incorporated in promotional materials and classroom/ workshop activities by jurisdictions and organizations in the watershed.

Parks

A portion of the Armand Bayou Watershed Partnership Mission Statement is to improve the quality of life of the residents in the community. Parks and their availability play a role in the quality of life for a community. The municipalities in the Armand Bayou watershed are the City of Houston, the City of Pasadena, the City of La Porte, the City of Deer Park, and the City of Taylor Lake Village, all within Harris County Precinct Two. The City of Houston and the City of Pasadena comprise the greatest amount of land in the watershed, with 14,079 acres and 12,129 acres, respectively. Harris County, the City of Houston, the City of Pasadena, and the City of La Porte have adopted park master plans, which provide park system inventories and evaluation of the status of the park systems in relation to identified needs, goals, and objectives for parks in their respective areas.

The Greater Houston metropolitan area, like much of the nation, is growing. All municipalities in the watershed have acknowledged this growth in their master plans, as well as recognized the importance of expanding parks and open space



to meet the needs of a growing population. For many years, to find the suitable amount of parkland per population, municipalities relied on standards of the National Recreation and Park Association (NRPA). While those standards are no longer in place, it is important to estimate the amount of park acreage needed for a population. Local governments have used NRPA guidelines, as they relate to the size of parks, to evaluate the adequacy of their park systems and develop target goals, in the ranges listed in Table 1. However, each municipality's definition varies in acreage size, so classification of a park type is dependent upon the classification system of the municipality within which the park lies.

Harris County

The Armand Bayou watershed is found inside Precinct Two, which is in the eastern section of Harris County. The Harris County Master Plan for Parks, Recreation, and Open Space (Harris County Park Master Plan) was adopted in May 2001. Harris County has eight parks within the watershed, which include one neighborhood park, three community parks, one regional park, one linear park, one special use park, and one undeveloped park. Five of the parks can be found inside city limits, with three in unincorporated sections of the county.

General Goal and Objectives

The general goal of the Harris County Park Master Plan is to serve all recreational needs by promoting and developing parks in Harris County, while remaining fiscally responsible and mindful of parks in incorporated municipalities. The general objectives are to follow park standards — those can be found in the Harris County Park Master Plan - and improve park safety and accessibility. The County's goal towards the natural environment is to "continually identify, protect, and preserve quality natural open spaces for unstructured recreational activities, inherent aesthetic value and protection of valuable ecosystems," by working with surrounding governments and organizations, limiting development in sensitive areas, and returning parkland to their natural habitat.

Needs

In order for Harris County to meet its acreage goals for parks, it would need to acquire large tracts of land and develop them as parks or open spaces. Along with meeting the parkland acreage goal for the existing population, the acquisition of land in the county is important in order to keep up with the population growth, especially in areas that are not within incorporated cities. Precinct Two, as well as the other three precincts of Harris County, has identified desired recreational amenities. Table 2 gives an abbreviated ranking of park amenities for Precinct Two, as identified by Precinct Two park staff.

Houston

The City of Houston Parks and Recreation Master Plan (Houston Parks Master Plan) was adopted in October 2001. Houston has 3 parks inside the watershed, 1 neighborhood park, 1 regional park, and 1 linear park, with a total of 307 parks throughout

Table 1. Traditional Park Guidelines Park Type Service Distance Desired Size Desired Acreage per 1,000 people Neighborhood 1/2 -1 mile 1 to 10 acres 1.25 - 2.5 Community and Linear 1-3 mile 5 to 50 acres 5.0 - 8.0 Regional Up to 5 miles 50 to 200+ acres 15 - 20

Rank	Priority
1	Land acquisition/ park expansion
2	Trails (natural and hard surface)
3	Nature/ Conservation areas
4	Soccer Fields
5	Football Fields
6	Skate park
7	Trees/ landscaping
8	Art, monuments, sculpture, etc.
9	Playgrounds

the city. Many of the city goals, objectives, and needs may not apply or affect the portion of the city inside the Armand Bayou watershed.

General Goals and Objectives

Houston's parks goals and objectives can be found in full in the Houston Parks Master Plan, October 2001. The master plan has identified goals to provide all park types, recreational facilities, and activities to all citizens, while managing to encourage proper use. One goal speaks to a related goal of the Armand Bayou Watershed Partnership, that is, to use the park system to protect environmentally significant areas within the city for the public and for education. The objectives for all of these goals includes such things as: utilizing alternative sources of land, providing facilities to underserved areas, designing new durable parks, redeveloping existing parks, making use of partnerships, and expanding linear park system along bayous, rivers, and streams.

Needs

Park needs in Houston were identified for seven sectors of the city. The Southeast sector encompasses the area around I-45 between 610 Loop and the City of Webster, and a portion of the Armand Bayou watershed lies within this section. Sections of the Needs Assessment for the Houston Parks Master Plan have been left out of this discussion if they did not apply to the Armand Bayou watershed.

Three methodologies, or criteria, were used to identify the needs for parks: standard-based, demand-based, and resourcebased. Defining needs through standard-based criteria involves analyzing state and national standards and a comparison across cities. A demand-based criterion takes into account public input. Resource-based criteria recognize unique resources, historical and natural, that should be protected in the park system.

To meet the goals set, the city would need to acquire eight new sites to abide by park standards and to match the community's demand, and this would also provide an opportunity for joint ventures. An expansion of two existing parks would improve park access and visibility, which would also relieve overuse. To improve park development, the city needs to rehabilitate and restore all existing parks, based on the current condition of existing parks, the popularity of the Parks to Standard Program (PTS), and community demand. Improvement and/or development of two vacant or undeveloped park sites is needed because of existing urbanized areas with inadequate parkland. To resolve conflicts with other sport activities the city needs to build two more soccer fields at existing and new parks and relocate tournament fields out of neighborhood parks. Also, constructing a new recreation center would serve communities and regions currently without centers. Acquiring and constructing seven new facilities would eliminate substandard facilities and reduce travel time by personnel.

Pasadena

The current *City of Pasadena Parks, Recreation, and Open Space Master Plan* (Pasadena Park Master Plan) was adopted in 1998. There are 7 parks in the Armand Bayou watershed that are owned and managed by the City of Pasadena, 4 pocket parks, 2 neighborhood parks, and 1 undeveloped park.

General Goals and Objectives

The general goal of the Pasadena Park Master Plan is to develop and enhance a balanced network of facilities that will serve the recreational needs of all the citizens. The general objectives are to adopt the standards and guidelines that are set in the park classification section of the Pasadena Park Master Plan and improve all parks by ensuring their access, safety, and maintenance standards. Environmentally, a goal of the Pasadena Park Master Plan is to protect and acquire open spaces for "unstructured" recreation, "aesthetic value, and protection of valuable ecosystems."

Needs

The identification of needs for the parks in the City of Pasadena was based on three methodologies. The standard-based methodology placed all parks into categories similar to those used by NRPA for assessment. The second method was demand-based and involved input, in various forms, from the public. The third method, resource-based, concerned analyzing unique resources in the city that would enrich the experience of users.

From these three approaches, the City has found that no more pocket, or mini, parks are needed; instead there is a need for neighborhood, community, and regional parks. A greenway, or trail, system is also needed to link the city park system together. Both of these needs require land acquisition or re-development of existing parks to more adequately meet

the needs of the citizens. The city also needs to acquire more facilities, such as aquatic centers, playgrounds, recreation centers, RV parks, and picnic areas. Additionally, the citizens of Pasadena expressed a need for citywide beautification and an increase in natural areas.

La Porte

The La Porte Park Master Plan was adopted in 2001. The City of La Porte has 8 parks inside the watershed, which include 2 neighborhood parks, 1 community park, 3 regional parks, and 2 undeveloped parks. Like the City of Houston, many of the goals, objectives, and needs were written after assessing the entire city, so some of them may not apply or affect the portion of La Porte inside the Armand Bayou watershed.

General Goals and Objectives

The La Porte Park Master Plan identified seven goals, all followed by ensuing objectives for achieving the goals. One goal, however, stands out because of its compatibility with the goals of the Armand Bayou Watershed Partnership. The goal is to "preserve and protect unique natural open spaces and important habitat areas for threatened and endangered species of plants and wildlife." The objectives for this goal include such things as: improving the environmental quality of Galveston Bay, acquiring new land and maintaining existing lands, practicing sound flood management, and promoting environmental education.

Needs

The La Porte Park Master Plan has broken the park needs into two categories; facility needs, based on usage and standards, and citizen-expressed desires. The highest priorities based on facility standards are the addition of trails in the city, more nature viewing areas, more pavilions, more soccer fields, more baseball complexes, and more practice areas. The citizens of La Porte recognized some of the same needs as set by facility standards, but also acknowledged additional needs. High priority needs based on citizen feedback are more playground equipment, more picnic facilities, more trails, more natural habitats, more pavilions, and more senior centers. The Park and Recreation Department has also recognized a need to improve existing parks, playground safety, update over-used parks, and acquire more parklands.

Possible Action Items Toward Plan Implementation for Parks in the Watershed

To accomplish the Watershed Partnership's mission of "improving the quality of life in our community," Phase II action items may range from increasing water access to expanding park acreage. Some examples for the Phase II planning process could be:

- Identify points of possible water access to the Armand Bayou and its tributaries.
- 2. Acquire new lands for new and existing parks in the watershed.
- Identify areas of possible connectivity between parks and between the Armand Bayou and parks.

Institutional Framework

Very few laws exist that directly protect and regulate usage of wetlands and natural areas. However, several federal and state laws provide some degree of protection for natural resources. Pertinent laws and implementing agencies are described in their respective sections below.

The Phase II Plan will build on the Phase I Plan to address implementation of the Armand Bayou Watershed Partnership's (Watershed Partnership) goals toward accomplishing its mission and realizing its vision of a protected and enhanced watershed. In developing the Phase II Plan, the Watershed Partnership will work to establish priorities, create a detailed plan of management options, and implement improvement projects. Thus, the Phase II Plan will include specific action items to achieve the Watershed Partnership's goals, and these actions may involve recommendations to change the institutional framework within which watershed actions are currently taken.

Federal Legislation

Many federal statutes regulating natural resources, for example the National Environmental Policy Act, are primarily designed to provide a process by which the impacts of federally funded actions to public resources can be assessed and considered with respect to overall public benefits prior to the action. A few, such as the Clean Water Act, regulate specific actions with impacts to natural resources.

Clean Water Act

The Clean Water Act (CWA) is the cornerstone of surface water quality protection in the United States. Section 404 of the Clean Water Act specifically regulates the discharge of materials into "waters of the U.S.," which have historically been interpreted to include wetlands. Filling of any waters of the U.S. requires a permit and mitigation to replace the function and value of the affected waters. However, in the aftermath of the 2001 SWANCC case, ²³ almost all of the prairie pothole depressional wetlands in the watershed are currently without 404 protection, according to local regulatory interpretation.

²³In the SWANCC case, the Supreme Court ruled that the Corps exceeded its authority in asserting CWA jurisdiction over many non-navigable, intrastate waters. These wetlands had been regulated since 1986 under the "Migratory Bird Rule," under the premise that discharging materials into these wetlands, many of which serve as habitat for migratory birds, impacts interstate and foreign commerce. In 2003, the Bush Administration issued a memorandum to the EPA and the Corps, ordering the removal of non-navigable, intrastate waters from their jurisdiction under the CWA where the Migratory Bird Rule provides the sole basis for asserting jurisdiction.

The Clean Water Act also established the National Pollutant Discharge Elimination System (NPDES) permit program to control water pollution by regulating discharge of pollutants into waters of the United States. Industrial, municipal, and other facilities must obtain NPDES permits if their discharges go directly to surface waters. In Texas, the permit program is administered by the Texas Commission on Environmental Quality. Since its introduction in 1972, the NPDES permit program is responsible for significant improvements to water quality.

Coastal Zone Management Act

Though the Coastal Zone Management Act (CZMA) of 1972, Congress recognized the value of the Americas coastal "natural, commercial, recreational, ecological, industrial, and esthetic resources of immediate and potential value to the present and future well-being of the Nation." It called for the development of coordinated, comprehensive state coastal management programs with public input, to help protect coastal resources in the face of competing human uses and increasing pressure from coastal development. CZMA established funding programs for coastal enhancement projects. It established the National Estuarine Research Reserve Program to authorize the designation of selected estuaries as sanctuaries and to promote research in relatively unspoiled areas. Finally, the CZMA requires federal agencies or licensees to carry out their activities in such a way that they conform to the maximum extent practicable with a state's coastal zone management programs.

Endangered Species Act

The Endangered Species Act provides protection of "Critical Habitat" for threatened and endangered species under the jurisdiction of the U.S. Fish and Wildlife Service. Federal actions in areas designated as Critical Habitat must be evaluated to determine their impacts on the species of concern.

Magnuson-Stevens Act

The Magnuson-Stevens Act gives NOAA Fisheries the authority to regulate nearshore waters and substrate necessary for fish spawning, feeding, and growth, or Essential Fish Habitat (EFH), of which a significant amount occurs in Armand Bayou. Although regulatory authority is limited, EFH must be considered in activities within nearshore waters, especially with respect to federal projects.

National Environmental Policy Act

National Environmental Policy Act (NEPA) ensures that all branches of government give proper consideration to the environment prior to undertaking any major federal action that



significantly affects the environment. NEPA requirements are invoked when airports, seaports, highways, parkland purchases, and other federal activities are proposed. Environmental Assessments and Environmental Impact Statements, which are assessments of potential impacts from alternative courses of action, are required from significant federally funded projects.

Rivers and Harbors Act

Section 10 of the Rivers and Harbors Act regulates placement of structures within navigable waters, under supervision of the Army Corp of Engineers. This section regulates any development that would impact the channel of Armand Bayou and any of its tributaries.

National Flood Insurance Act

The National Flood Insurance Program (NFIP) is a federal program, established by the National Flood Insurance Act of 1968,

enabling property owners in participating communities to purchase insurance protection against losses from flooding. This insurance is designed to provide an insurance alternative to disaster assistance to meet the escalating costs of repairing damage to buildings and their contents caused by floods.

Federal Agencies and Programs

Environmental Protection Agency

The Environmental Protection Agency (EPA) works to develop and enforce regulations that implement environmental laws enacted by Congress, such as the Clean Water Act and Clean Air Act. EPA is responsible for researching and setting national standards for a variety of environmental programs, and delegates to states and tribes the responsibility for issuing permits and for monitoring and enforcing compliance. Where national

PHOTO © CLIFF MEINHARDT

standards are not met, EPA can issue sanctions and take other steps to assist the states and tribes in reaching the desired levels of environmental quality. The EPA also sponsors several initiatives and grant programs to provide assistance to organizations involved in watershed management, pollution prevention, education, and sustainable development. (http://www.epa.gov/)



National Oceanic and Atmospheric Administration (NOAA)

NOAA Fisheries is a division of the National Oceanic and Atmospheric Administration. NOAA Fisheries works to restore and maintain sustainable fisheries, promote the recovery of protected species, and to protect and maintain the health of coastal marine

habitats. The agency conducts research to restore and create fish habitat, reviews coastal development and water projects that may alter or destroy habitat, and recommends measures to offset development and use impacts. NOAA works to achieve its goals by its own actions in cooperation with other resource protection agencies, conservation organizations, and local communities, and by sponsoring national programs such as the Coastal Management Program and Community-Based Restoration Program. (http://www.noaa.gov/)

U.S. Army Corps of Engineers

The U.S. Army Corps of Engineers (USACE) administers regulatory programs and issues permits under Section 404 of the Clean Water Act and Section 10 of the Rivers and Harbors Act. In addition to its military role, it leads efforts in planning, designing, building, and



The Federal Emergency Management Administration (FEMA) has undertaken a massive effort of flood hazard identification and mapping to produce Flood Hazard Boundary Maps, Flood Insurance Rate Maps, and Flood Boundary and Floodway Maps. The maps identify Special Flood Hazard Areas (SFHAs), which are regulated to minimize potential loss of life and property and the economic benefits to be derived from floodplain development. Development may take place within the SFHA, provided that development complies with local floodplain management ordinances, which must in turn meet the minimum federal requirements. Flood insurance is required for insurable structures within the SFHA to protect federal financial investments and assistance used for acquisition and/or construction purposes within communities participating in the National Flood Insurance Program. (http://www.fema.gov/)

operating water resources and other civil works projects, such as navigation, flood control, environmental protection, and disaster response. Locally, the Galveston District of the Corps of Engineers leads the Interagency Coordination Team, which was created to address key environmental issues and concerns associated with the widening and deepening project for the Houston-Galveston Navigation Channel. The Beneficial Uses Group is a subcommittee of the Interagency Coordination Team and identifies environmentally and economically responsible

40 PHOTOS © CLIFF MEINHARDT

ways to utilize the material dredged from the ship channel expansion project. Efforts include several recent and ongoing efforts to create new islands and restore historic islands that provide important upland, intertidal, and submerged habitats for waterbirds and aquatic species. (http://www.usace.army.mil)

U.S. Department of Agriculture

The U.S. Department of Agriculture is active in natural resource management, particularly through the Natural Resource Conservation Service and the U.S. Forest Service. Both organizations provide resources for natural resource conservation, public land management for conservation purposes, and educational programs. (http://www.usda.gov)

U.S. Fish and Wildlife Service

The U.S. Fish and Wildlife Service (USFWS), part of the Department of the Interior, protects America's diverse fish and wildlife resources. Locally, its Texas Coastal Program focuses on restoring and protecting economically, recreationally and ecologically important coastal fish and wildlife habitats through partnerships. By sharing biological knowledge, offering technical assistance in identifying and designing restoration projects, identifying habitat protection opportunities, and providing federal matching funds to implement projects, USFWS Texas Coastal Program biologists play a vital role in supporting and implementing coastal conservation initiatives that succeed through partnerships. USFWS: (http://www.fws.gov/)

Texas Coastal Program: http://texascoastalprogram.fws.gov/ TCPinfo.htm

U.S. Geological Survey

The U.S. Geological Survey (USGS) is a bureau of the Department of the Interior. The USGS serves the nation by providing reliable scientific information to describe and understand the Earth; minimize loss of life and property from natural disasters; manage water, biological, energy, and mineral resources; and enhance and protect our quality of life. The Water Resources Discipline (WRD) provides reliable, impartial, timely information needed to understand the water resources of the United States. Locally the WRD provides routine monitoring of surface- and groundwater resources, collects site-specific data, and conducts hydrologic investigations for Federal, State, and local agencies. These investigations provide managers with valuable information for decision-making. They also provide data for water-resource modeling and information related to land-surface subsidence, floodwarning systems, freshwater inflows, water and sediment quality, and coastal ecology. Through the USGS cooperative funding program the USGS is able to provide some matching funds for scientific studies, create local partnerships, and provide real-time information available on the Internet at (http://tx.usgs.gov).

Texas State Legislation

Much of Texas' state regulation consists of rules promulgated to implement or augment federal legislation. However, the few

unique pieces of legislation with direct implications for the Armand Bayou watershed are described below.

Texas Estuaries Act

In 1999, the Texas Legislature passed the Texas Estuaries Act (HB 2561), making Texas Estuary Programs official programs of the State of Texas. The Texas Estuaries Act recognized the significance of Texas' estuaries, appointed the Texas Commission on Environmental Quality as the lead state agency for estuary programs, instructed other relevant state agencies to participate in the development and implementation of comprehensive conservation management plans for its estuaries, and established the authority of estuary programs to grant and receive state and federal aid in estuary management activities.

Senate Bill 1576

Senate Bill 1576 established the authority of the Houston-Galveston Coastal Subsidence District to regulate groundwater withdrawals in the region to control subsidence induced by excessive groundwater use. Groundwater regulation has been instrumental in curbing the devastating effects of subsidence, of which Armand Bayou provides a dramatic example.

Senate Bill 1

Senate Bill 1, passed in 1997, created a comprehensive state water plan comprised 16 regional water plans under the guidance of the Texas Water Development Board. The state plan will be updated every five years and will serve as a guide for water resource and management policy. The plan will address drought planning, state water project financing, groundwater and surface water management, water use and conservation and funding mechanisms.

Senate Bill 2

Senate Bill 2, passed in 2001, established the Texas Water Policy Council to address Texas water policy issues, to advocate implementation of features within the State Water Plan, and to consider in stream flows and estuary inflow needs. Senate Bill 2 also provides for conjunctive management of surface water and groundwater management, and it ratified groundwater conservation districts created in previous legislation.

Texas State Agencies and Programs

Much of Texas's state regulation consists of rules promulgated to implement or augment federal legislation.

Coastal Coordination Council

The Coastal Coordination Council (CCC) is the policy board for the Coastal Management Program (CMP). The Council is made up of representatives from state resource agencies, local governments, small business, citizens, agriculture, as well as gubernatorial appointees. It adopts uniform goals and policies to guide decision-making by all entities regulating or managing natural resource use within the Texas coastal area. The Council

reviews significant actions taken or authorized by state agencies and subdivisions that may adversely affect coastal natural resources to determine their consistency with the CMP goals and policies. In addition, the Council oversees the CMP grants program and the Small Business and Individual Permitting Assistance Program. (http://www.glo.state.tx.us/coastal/ccc.html)

Coastal Texas 2020

Coastal Texas 2020, a GLO initiative is developing a strategic plan to address the challenges to coastal resource management. The process is developing suggestions for legislative changes as well as proposed mechanisms and sources for securing funds to address coastal erosion and other coastal issues. To develop strategies, the Texas General Land Office is seeking input from citizens, business leaders and government officials at the local, state, and federal levels.

(http://www.glo.state.tx.us/coastal/ct2020/index.html)

Galveston Bay Estuary Program

The Galveston Bay Estuary Program of the TCEQ coordinates efforts to implement The Galveston Bay Plan, the Comprehensive Conservation and Management Plan for Galveston Bay. The Estuary Program works with local stakeholders to develop projects and programs to protect and restore Galveston Bay habitats, ensure adequate freshwater inflows to maintain a healthy estuarine system, manage fish and wildlife species, control invasive species, protect and improve water quality, particularly through addressing non-point source pollution, compile and analyze resource data to determine ecosystem health, conduct necessary research, and conduct public outreach and education to promote conservation of bay resources. The Galveston Bay Council, a management committee made up of representatives of state and federal agencies, local governments, citizens, commercial and recreational fishing interests, business and industry, and conservation organizations, is charged with guiding Estuary Program activities to ensure the best use of available resources in implementing The Galveston Bay Plan. (http://gbep. state.tx.us)

Texas Coastal Management Program

The Texas Coastal Management Program (CMP), administered by GLO, provides a framework for coordinating state, local, and federal programs for the management of Texas coastal resources. The CMP was created in the late 1980s to provide for a more coordinated, comprehensive approach to coastal resource management. (http://www.glo.state.tx.us/coastal/cmp.html)

Texas Commission on Environmental Quality

The Texas Commission on Environmental Quality (TCEQ) is responsible for regulating the discharge of contaminants to surface water, groundwater, soil, and air through a wide variety of programs, and conducts public outreach and education in support of these programs. The TCEQ also conducts monitoring and assessment of surface waters to determine compliance with water quality standards. TCEQ conducts Section 401 certification reviews

of U.S. Army Corps of Engineers Section 404 permit applications for the discharge of dredged or fill material into waters of the U.S., including wetlands. These certification reviews determine whether a proposed discharge will comply with state water quality standards. TCEQ also administers the Supplemental Environmental Project Program, an innovative approach to resolving enforcement actions and improving environmental quality. Supplemental Environmental Projects are comprised of a wide variety of activities including wetland protection and restoration. TCEQ hosts the Galveston Bay Estuary Program and also provides extensive outreach materials. (http://www.tceq.state.tx.us/index.html)

Texas General Land Office

In Texas, nearshore waters below the mean high-tide mark belong to the state. Texas state law delegates regulation of activities conducted in coastal areas on state-owned lands such as the construction of marinas, piers, docks, etc., to the Texas General Land Office (GLO). Although federal regulations also apply in most of these circumstances, GLO review provides an additional level of scrutiny of impacts to state waters and the public. Any lands that accumulate as a result of activities within waters over state-owned lands generally revert to the State. The General Land Office administers several coastal conservation programs, including the Coastal Management Program and the Coastal Erosion Planning and Response Act Program. (http://www.glo.state.tx.us/)

Texas Parks and Wildlife Department

Texas Parks and Wildlife Department (TPWD) provides outdoor recreational opportunities by managing and protecting fish and wildlife, and their habitat, and acquiring and managing parklands and historic areas. Responsibilities include hunting and fishing, wildlife management areas, law enforcement, state parks and historic areas, conservation and resource protection, and hunter and boater education. In the Galveston Bay watershed, TPWD operates several state parks, historic sites, and wildlife management areas, and has coordinated several large habitat restoration projects. Locally, TPWD leases the Armand Bayou Coastal Preserve from the General Land Office. Also of local interest is TPWD's Recreation Grants Program, which offers matching funds for communities wishing to construct recreational facilities. The Private Lands Initiative and the Wildscapes Program are available to assist landowners in managing their property in an ecologically friendly manner. (http://www.tpwd.state.tx.us/)

Texas Sea Grant College Program / Texas Cooperative Extension

County and marine agents associated with both the Texas Sea Grant College Program (TSG) and Texas Cooperative Extension (TCE) are active in the Armand Bayou area and available to assist with a variety of water quality education programs and demonstrations in the watershed. The Texas Coastal Watershed Program (TCWP) is a regional program of TSG and TCE and has an active watershed education program in the area. (http://www.urban-nature.org)

Regional/Local Entities and Programs

Clear Lake City Water Authority

Clear Lake City Water Authority is a special utility district that provides water and wastewater treatment services to the Clear Lake City area. Its area of responsibility is about 16,000 acres.

Floodplain Administrators

Floodplain Administrators perform duties to minimize flood damages, with responsibilities including but not limited to:


- Reviewing development permit applications to determine whether proposed building site, including the placement of manufactured homes, will be reasonably safe from flooding;
- Reviewing, approving or denying all applications for development permits;
- Reviewing permits for proposed development to assure that all necessary permits have been obtained from those Federal, State or local governmental agencies (including Section 404 of the Federal Water Pollution Control Act Amendments of 1972, 33 U.S.C. 1334) from which prior

Amendments of 1972, 33 U.S.C. 1334) from which prior approval is required;

- Interpreting the exact location of the boundaries of the areas of special flood hazards (for example, where a conflict appears to exist between a mapped boundary and actual field conditions);
- Notifying, in riverine situations, adjacent communities and the State Coordinating Agency which is the Texas Commission on Environmental Quality, prior to any alteration or relocation of a watercourse, and submit evidence of such notification to the Federal Emergency Management Agency; and
- Assuring that the flood carrying capacity within the altered or relocated portion of any watercourse is maintained.

Gulf Coast Waste Disposal Authority

Gulf Coast Waste Disposal Authority (GCA) is a non-tax-supported unit of local government dedicated to waste management activities, created by the legislature in 1969. GCA's primary area of jurisdiction is comprised of Harris, Chambers, and Galveston Counties. The Authority may provide services in any part of the State of Texas but coordinates its activities with any other authorities or districts in those areas, which may also be able to provide environmental assistance. (http://www.gcwda.com/)



The Harris County Flood Control District (HCFCD) was charged by the Legislature to: control, store, preserve, and distribute the storm and flood waters, and the waters of the rivers and streams in Harris County and their tributaries, for various useful purposes. In addition, HCFCD was directed to reclaim and drain the overflow land of Harris County, conserve forests, and aid in the protection of navigation by regulating the flood and stormwaters that flow into navigable streams. HCFCD reviews and coordinates with developers and other agencies on projects that impact


HCFCD facilities to help engineers plan, design, and build facilities that comply with HCFCD design and acceptance criteria, and that propose placement of non-flood control features in HCFCD facilities. (http://www.hcfcd.org)

Harris County Pollution Control

Harris County Pollution Control (HCPC) is a division of the Public Health & Environmental Services Department. The activities of the Pollution Control Division are directed toward ensuring clean air and water for the citizens of Harris County consistent with the protection of public health, enjoyment of property, and the protection of plant, animal, and marine life. The staff conducts investigations, sampling, and surveillance throughout Harris County.

Harris-Galveston Coastal Subsidence District

The Harris-Galveston Coastal Subsidence District (HGCSD) was created by the Texas legislature in 1975. It acts as a groundwater district for this region, and has developed and implemented a plan to regulate groundwater withdrawal and encourage the use of alternate sources, such as surface water. This regulation of ground water pumping has helped to significantly slow subsidence in the Armand Bayou area, one of the major contributing factors of habitat loss and degradation in



the watershed. HGSCD provides extensive water conservation educational materials. (http://www.subsidence.org)

Houston-Galveston Area Council

The Houston-Galveston Area Council is an association of counties, cities, and school districts in the Gulf Coast Planning Region. It is involved with community and environmental planning, land use planning, air and water quality, and quality of life issues throughout the Houston-Galveston area. (http://www.h-gac.com/)

University of Houston/Clear Lake and Environmental Institute of Houston

The Environmental Institute of Houston (EIH) at the University of Houston-Clear Lake helps people in the Houston region participate more effectively in environmental improvement. Information and technology is obtained and disseminated from research supported by EIH in critical areas including pollution prevention, natural resource conservation, public policy, and societal issues. EIH seeks to expand balanced environmental education based on objective scholarship to empower the entire community to make sound decisions on environmental issues. (http://www.eih.uh.edu/)

Cities

Cities often play a crucial role in conserving community natural resources. The City of Pasadena was instrumental in founding the Armand Bayou Nature Center, and has been involved in efforts to protect greenspace within the watershed, as well as to help control point and non-point source pollution. It has also been active in the effort to develop this comprehensive watershed plan. Cities can offer considerable planning resources, and help with funding in some cases, as parkland acquisition, green space conservation, and pollution control is consistent with meeting the needs of people within local communities.

Non-Governmental Organizations

Armand Bayou Nature Center

The Armand Bayou Nature Center (Nature Center) is charged with maintaining and restoring the Coastal Preserve and lands associated with the Nature Center. The Nature Center also conducts a variety of outreach and educational activities, demonstrating to people

of all ages the value of environmental stewardship. (http://www.abnc.org/)

Armand Bayou Watershed Partnership

The Armand Bayou Watershed Partnership (Watershed Partnership) is a collaborative of stakeholders from state agencies, nonprofit organizations, civic groups, academic institutions, local governments, business and industry groups, and utilities. It is developing and implementing a watershed plan for the purposes of protecting, preserving and enhancing the ecological integrity of the Armand Bayou watershed while improving the quality of life in the communities of the watershed.

Association of Bayport Companies

The Association of Bayport Companies (ABC) is a local industry association that includes 55 companies in the Bayport Industrial District, in the east-central part of the watershed (mainly along Bay Area Blvd north of Red Bluff).

Bay Area Houston Economic Partnership

The Bay Area Houston Economic Partnership is a nonprofit organization providing the leadership necessary to stimulate economic development and employment in the area. (http://www.claedf.com/)

Channel Industries Mutual Aid

Channel Industries Mutual Aid (CIMA) combines the fire fighting, rescue, hazardous material handling, and emergency medical capabilities of the refining and petrochemical industry in the Houston Ship Channel area. (http://www.cimatexas.org/)

Clear Creek Environmental Foundation

Clear Creek Environmental Foundation works to preserve and enhance the Clear Creek and Clear Lake environment to maintain its natural resources and beauty for the present and future. CCEF

44 PHOTOS BY STEPHAN MYERS

provides resources and guidance for education projects around the creek, and develops projects aimed at preserving, enhancing, and returning the natural system and resources to a cleaner and healthier state. (http://www.clearcreekcleanup.org/)

Community Advisory Panels

A community advisory council (CAC) or panel (CAP) is generally a small group of citizens who represent their community and who have made a commitment to meet with the management of the local chemical plant or group of plants on a regular basis to discuss issues of mutual interest. It is an independent body that provides a forum for open and honest dialogue between citizens and plant management. An effort is made to bring the group to a consensus on these issues or to understand why agreement is not possible. Panel members, supported by the plants, take on projects they feel represent the public interest such as promoting 911 services in their community, and developing emergency response and shelter-in-place material and sharing them with local citizens.

Local CACs/CAPs covering interests within the Armand Bayou Watershed include the Bay Area CAP, Deer Park CAC, Houston CAP, La Porte CAC, and Pasadena CAC. (http://www.ehcma.com/linds.htm#cap)

Corporate Wetland Restoration Partnership

The national Corporate Wetlands Restoration Partnership (CWRP) is a public-private partnership between the federal government, state governments, and private corporations to restore wetlands and other aquatic habitats. The CWRP's objective is to stop and reverse the degradation of America's fresh and saltwater wetlands and other aquatic habitats. In the CWRP, corporations contribute funds to a participating private foundation or state trust fund. In 2002, CWRP opened a chapter in Texas, and has begun to assemble partners and funding to develop and implement conservation projects. (http://www.coastalamerica.gov/http://www.texascwrp.org)

Council for Environmental Education

The Council for Environmental Education (CEE) is a national non-profit educational organization with headquarters in Houston. It provides environmental education programs and services that promote stewardship of the environment and further the capacity of learners to make informed decisions. CEE is a founding co-sponsor of Project WILD, Project Learning Tree, and Project WET, and administers Project WILD, Project WILD Aquatic, and WET in the City. (http://www.c-e-e.org)

East Harris County Manufacturers Association

East Harris County Manufacturers Association EHCMA is a non-profit professional association of approximately 125 chemical manufacturers, refiners, and supporting distribution/terminal facility managers in east Harris County that works to better understand and address community and industry issues/concerns, including risk reduction associated with the operation of associate plants, ensure effective emergency management related to industrial

incidents, and better promote the joint economic interests of our industry and local communities. (http://www.ehcma.com/)

Environmental Educators Exchange

The Environmental Educators Exchange (EEE) organizes environmental educators in the Houston area and provides a forum for meeting together and exchanging ideas and information. Several educators in the watershed, including the Texas Coastal Watershed Program and the Nature Center are members of this exchange.

Galveston Bay Foundation

Galveston Bay Foundation works to preserve, protect, and enhance Galveston Bay for multiple uses, through advocacy, education, conservation, and research. Its activities focus on the Galveston Bay watershed, particularly tidally influenced waters. (http://www.galvbay.org)

Houston Audubon Society

Houston Audubon Society is a nonprofit organization that promotes the conservation and appreciation of birds and wildlife habitat. Houston Audubon acquires and maintains critical habitat as bird sanctuaries. It conducts education programs and field trips for children and adults. It readily offers its expertise to efforts to promote conservation of birds and their habitats. (http://www.houstonaudubon.org/)

Joint Task Force

In a cooperative effort to address the EPA National Pollutant Discharge Elimination System (NPDES) Phase I Storm Water Permit requirements, four local entities chose to work together through a Joint Task Force (the "JTF") to prepare and submit a joint permit application. On October 1, 1998, EPA Region 6 issued a NPDES storm water permit to the City of Houston, Harris County, Harris County Flood Control District, and Texas Department of Transportation as co-permittees.

This joint approach has worked well, providing consistency and efficiency among agency programs and economizing permit implementation costs. At the same time, each entity of the JTF is responsible for implementing its own program. EPA has commended the JTF for the quality of its application as well as the consensus, cooperation and partnership building efforts of the four entities. (http://www.cleanwaterclearchoice.org)

Legacy Land Trust

Legacy Land Trust (LLT) is the principal land trust operating in the area. LLT will provide assistance in obtaining conservation easements, and can act as holder of an easement. In some cases, LLT may actually accept title to the land. (http://www.legacylandtrust.org/)

National Wildlife Federation

The National Wildlife Federation (NWF) is a national non-profit. It has partnered with the Texas Parks and Wildlife Department to offer a certification program for backyard wildlife habitat through "Best of Backyard Habitats." Its analysis of the National Flood Insurance program with respect to repetitive losses in floodplains is available on their website. Their Gulf States Natural Resources Center includes Texas as an area of interest. The Center is concerned with restoring rivers and estuaries and conserving wetlands. (http://www.nwf.org/)

The Trust for Public Land

The Trust for Public Land (TPL) works with local communities to develop and implement projects to meet parks and open space needs. TPL also provides assistance through their legal and real estate specialists to help locate and finance public green space. In the Houston-Galveston region, TPL is working specifically to increase public access to Galveston Bay and its tributaries and to save critical habitats in the watershed. (http://www.tpl.org/)

Wildlife Habitat Council

The Wildlife Habitat Council (WHC) helps large landowners, particularly corporations, manage their unused lands in an ecologically sensitive manner for the benefit of wildlife. WHC also works to broaden understanding of wildlife values. Over 120 companies are WHC members as are two dozen conservation organizations, plus many supporters and contributors. WHC opened an office in La Porte in 2001, and is working to develop projects in the Galveston Bay Area. (http://www.wildlifehc.org/)

Tools and Strategies Habitat

Preservation Options

Although preservation can be an expensive endeavor, various tools are available to conserve natural areas. Several options are available to landowners interested in preserving their land, and several organizations are available to provide assistance.

Purchase

In cases where the landowner wishes to dispose of a property entirely, outright purchase may be employed by conservation interests (government or nongovernmental organizations) to conserve the conservation value of natural areas by fee simple ownership. Purchase may be at fair market value or as a bargain sale (less than fair market value). Bargain sales can result in tax benefits to the seller. Fee simple ownership by a nongovernmental organization (NGO) may remove the property from tax rolls; however, some NGOs make in-lieu fee payments to taxing authorities.

Conservation Easements

A conservation easement is a legal restriction landowners voluntarily place on specified uses of their property to protect natural, productive or cultural features. With a conservation easement, the landowner retains legal title to the property and determines the types of land uses to continue and those to restrict. This agreement permanently restricts activities that would drastically alter conservation values of the land and is not revocable. The

entity receiving the easement—a government or NGO—agrees to monitor the land to ensure that the provisions of the agreement are honored. Conservation easements can result in tax savings to landowners.

Purchase of Development Rights

Purchase of Development Rights, or PDR, is a purchase of a conservation easement from a willing landowner. It separates development rights from ownership rights, while generating real income for the landowner based on the market value of the lands. Landowners can sell part or all of the development rights on their property and use the proceeds however they wish, often enabling them to keep their family on the land. Landowners may benefit from reduced taxes, and the opportunities to expand or modernize operations, invest for retirement, and/or settle estates with their PDR proceeds. As with other conservation easements, the government or NGO holding the easement must monitor for compliance.

Public access is not a required component of either conservation easements or PDRs.

Donation

Any of the above may be donated by the landowner, or "sold" at less than market value. This saves the receiving entity funds while providing various tax benefits to the landowner, as well as the benefit to society of open space.

Wildlife Property Tax Valuation

Landowners may request a wildlife management designation of their land if the land was previously appraised as 1-d-1 agricultural land. That is, the land is used for agriculture and has what is known as an agricultural exemption for lowered property taxes, based on the land's productivity value instead



of its full market value. To qualify for the wildlife management use appraisal, the land must be actively managed. At least three of seven management strategies must be employed: habitat control, erosion control, predator control, providing supplemental supplies of water, providing supplemental supplies of food, providing shelters, and/or making census counts to determine populations. Another alternative qualification is if the land is used "principally as an ecological laboratory by a public or private college or university."

46 PHOTOS BY STEPHAN MYERS

Mitigation

Many wetlands are protected under Section 404 of the Clean Water Act. Under USACE's policy of no net loss, wetlands within USACE jurisdiction may be filled uses only after receipt of a permit to do so. Applicants requesting a permit to



fill wetlands must mitigate, or replace the function of the wetlands to be filled based on a ratio determined by the USACE. This ratio depends on the quality of the wetlands to be filled, and the type of mitigation proposed by the applicant. Natural wetlands form over periods of many years, and thus, function and productivity are difficult to replace instantaneously. Consequently, mitigation usually requires creating or enhancing wetlands at a

ratio well above 1:1 (units created: units filled).

In some cases, USACE will allow the permanent protection of existing wetlands as mitigation. Although this mechanism arguably violates the no net loss policy since the function and value of filled wetlands are not replaced through preservation, protection of existing wetlands and natural areas may present a desirable alternative to the creation of new wetlands. Again, natural wetlands are almost always more productive than created

wetlands. If a mitigation plan includes the permanent protection of special wetlands, of large contiguous tracts of wetlands, and/or productive wetlands that would otherwise be lost in the future, USACE may consider this option.

Mitigation banks are large-scale restoration, enhancement, and/or preservation projects. The mitigation bank sponsor, which could be any type of organization, typically purchases land and restores or enhances wetlands on the site. Credits are then sold to Section 404 permit applicants to meet all or part of the mitigation requirements specified by USACE. Mitigation banking represents a potentially powerful preservation tool, as it presents the opportunity to set aside large, wetland rich tracts of land, which could ultimately pay for themselves as credits are sold to Section 404 permit applicants.

Other

A variety of permutations on the above themes are available, including zoning and park dedication requirements by local governments, trail easements, transfer of development rights, limited development options, and deed restrictions. More information on these options may be found in Open Space, a publication by the National Park Service.

Multiple-Use Open Space

Acquiring land for multiple uses may be an effective means of preserving lands within urban areas. For example, land acquired for detention basins may function as habitat if maintained as wet-bottom detention and jointly used for passive recreation, such as nature observation areas, nature trails, etc. Sensitive areas can still be protected from intensive use, while controlled access provides numerous nature viewing and educational opportunities. The Harris County Flood Control District, in particular, is introducing new concepts for multi-use facilities along creeks and drainage corridors.

Employing multiple-use parks as a means for conserving lands opens a wide range of potential partners and funding sources. Local governments are often willing to participate, as these facilities help to meet recreational needs for nearby communities. Including strong conservation and educational components in this type of project also opens up a range of funding possibilities such as federal conservation programs, as well as state programs such as Texas Parks and Wildlife Department's Outdoor Recreation and Regional Parks grant programs.

FEMA Buy-outs

Lands that are bought through the Federal Emergency Management Agency (FEMA) as buy-outs for flood mitigation may not be developed with permanent structures. These lands are another example of potential for multiple use projects.

Restoration/Management

Prior to settlement, fire was an important part of the local ecology. Fires were the result of lightning strikes and, more frequently, were set by the Native Americans. In addition, low

frequency, high intensity grazing by buffalo was also an important component of prairie ecology.

Because of human changes in the natural ecosystem, much of the habitat in southeast Texas quickly becomes infested with brush, unless some kind of habitat restoration and management is employed. Native prairies are overtaken by Chinese tallow thicket, and exotic brush species invade coastal flatwoods.

Restoration management today seeks to mimic pre-settlement ecology. Prescribed burns and grazing and/or mowing are the most important tools for maintaining the prairies. For densely infested areas, removal of pest species may be required — by mechanical or chemical means, and frequently by both.

The Armand Bayou Nature Center (Nature Center) has the most developed restoration and management plan in the watershed. Within the past 5-6 years, they have restored several hundred acres of Chinese tallow thicketized prairies into diverse tall-grass prairies.

One of the most profound habitat losses in the watershed was the disappearance of more than 250 acres of tidal marshes, the result of subsidence-induced drowning, particularly along the main stem of Armand Bayou. An extensive restoration effort, led in large part by ABNC, has to date restored 12 acres of this important habitat.

Assistance

Many sources of assistance in putting together acquisition projects to preserve, restore, and/or manage ecologically valuable lands can be found, including land trusts and natural resource agencies.

Nongovernmental Organizations

Several land conservation organizations are currently active in the Galveston Bay area, such as the Trust for Public Land (TPL), Legacy Land Trust (LLT), and The Nature Conservancy (TNC). Each offers unique sets of expertise and services. TPL, for example, provides assistance in project development, fund-raising, and completing real estate transactions on lands, focusing on lands that provide enjoyment opportunities for people. LLT works with private landowners to place conservation easements on ecologically valuable lands and actually holds the easements, monitoring sites to ensure terms of the easements are upheld.

Additionally organizations such as the National Wildlife Federation (NWF), Environmental Institute of Houston at University of Houston - Clear Lake (EIH), Texas Parks and Wildlife Department, and others provide information about backyard habitats — providing food, water, and shelter for birds and smaller wildlife within neighborhood areas. See Appendix L for organizations active in the Armand Bayou area.

Government

Several government agencies are available to provide assistance in developing conservation projects in the Galveston Bay watershed. Natural resource agencies such as the U.S. Fish and Wildlife Service, Texas Parks and Wildlife Department, NOAA Fisheries, the USDA Natural Resource Conservation Service, and

the Galveston Bay Estuary Program offer a variety of resource and project development expertise. Assistance for proper management of private lands is available through the Natural Resources Conservation Service and the Harris County Soil and Water Conservation District. Texas Sea Grant and Texas Cooperative Extension also have programs and information to assist good land management.

Departments within local governments, particularly parks and recreation departments and flood control districts, often share interests with groups seeking to conserve lands. Local governments have the authority to levy in-lieu fees for parkland acquisition, dedicate portions of sales tax revenues, and establish zoning ordinances dedicating areas for parks, etc. And, local



governments have the ability to raise funds for park acquisitions through issuing bonds. This mechanism has been used frequently in central Texas for parkland acquisition and protection of lands directly impacting recharge zones for important aquifers.

Local governments often create master plans and ordinance policies for provision of open space to enhance the overall quality of life. In an attempt to balance the built environment with the natural environment, these plans address how housing, transportation, open space, commerce, and environmental systems interrelate and project those relationships into the future. Local governments that conserve portions of these lands as development proposals in such areas are reviewed. The use of new technologies, such as Geographic Information Systems (GIS), helps decision makers analyze multiple layers of information simultaneously to make more informed decisions.

Financing Acquisition, Easements, Restoration, and Management of Open Space

A variety of options are available to help fund the preservation of open space. The Trust for Public Land has a Matrix of Local Finance tools on their web site, (http://www.tpl.org), which has an excellent listing of tools available for local governments. A variety

48 PHOTO BY JAMEY TIDWELL



of grants are also available for the purchase of public lands.

Several federal and state programs exist for which acquisition for conservation purposes is an eligible activity. The U.S. Fish and Wildlife Service administers the North American Waterfowl Conservation Act and the Coastal Wetlands Planning, Protection, and Response Act programs - two programs for which large amounts of funding are available for wetlands preservation and acquisition. Texas Parks and Wildlife's Outdoor Grants and Regional Park Grants programs also offer large grants for acquisition is an eligible activity. The Texas General Land Office administers the Coastal Management Program and other programs for conservation activities. This agency also maintains a coastal funding website:

(http://www.glo.state.tx.us/coastal/funding/index.html). Funding and assistance is often available through local flood control and drainage districts from flood control mitigation, preemptive voluntary buyout, and disaster mitigation programs. Also, several Houston-area foundations maintain endowments that may be used for preservation.

Water Quality

Preservation of Open Space

The preservation of open space is an integral component of preserving and restoring water quality. The slow sheet flow of water allows excess nutrients to be metabolized by vegetation and absorbed. Vegetated open space also retards sediment runoff into water bodies. Generally, open space with healthy ground cover retards rapid runoff into drainage systems and streams. Benefits of open space extend to enhanced wildlife habitat, possible recreation uses, and aesthetic advantages.

²⁴WaterSmart, a program of the Texas Coastal Watershed Program, provides outreach and education on issues of water quality, specifically runoff pollution, and water conservation as they relate to residential and commercial landscapes.

Low Impact Development / Natural Processes

Low Impact Development (LID) is a design principle that seeks to decrease the "ecological footprint" of development. LID can cover a wide variety of practices, ranging from environmentally friendly landscaping to natural swales and constructed wetlands. The governing principle behind LID is to provide as many opportunities as possible for water to percolate into the ground, and to provide that opportunity as close to the source as possible. A "thousand drops of water" — many small containments of water — do much more and cost less than large "industrial-sized" detention basins.

Because a large part of the nutrient load in Armand Bayou originates in commercial and residential landscapes, WaterSmart²⁴ landscapes can contribute greatly to water quality improvement in the bayou. WaterSmart landscapes use native and adapted plants that require fewer fertilizers and pesticides than conventional landscapes do.

Hydrologically functional landscapes can improve water quality even more by mimicking the natural processes that occur in this watershed. Rain gardens, for example, detain water temporarily much as prairie potholes do. Water quality is improved as it passes through a rain garden. Any practice that encourages detention and particularly infiltration of water into the soil could be labeled a "low impact development" practice. Pervious pavement or concrete, for example, allows water to infiltrate into the underlying soil while still providing support for vehicles or other uses. Rain barrels or cisterns catch rainwater that can later be used to irrigate landscapes. Other low impact features include swales and compost beds and filters. For other practices, see (http://www.urban-nature.org/landuse/low_impact_development.htm)

Wastewater Treatment

According to the 2000 Texas Commission on Environmental Quality (TCEQ) water quality inventory, three domestic, one agricultural, and six industrial dischargers are permitted in the Armand Bayou Watershed. Only the domestic wastewater facilities are reported to actually discharge to the watershed, totaling a permitted 11.85 million gallons per day of effluent. The three permitted domestic wastewater dischargers in the Armand Bayou Watershed are:

- City of Houston Metro Central Wastewater Treatment Plant (TCEQ Permit No. 10495-136) located approximately 1.6 miles east-northeast of the intersection of FM 1959 and I-45, adjacent to the southeast corner of Ellington Field, in Houston. The treated effluent is discharged to a HCFCD ditch, thence to Horsepen Bayou, thence to Armand Bayou. The plant's maximum allowable (two-hour peak) discharge rate is 10,417 gallons per minute (23.2 cubic feet per second) and annual average discharge rate is 5 million gallons per day (7.7 cubic feet per second).
- Clear Lake City Water Authority Wastewater Treatment Plant (TCEQ Permit No. 10539-001) located 14210 Middlebrook Drive, approximately 1 mile northeast of the intersection of Bay

Area Boulevard, in Houston. The treated effluent is discharged to Horsepen Bayou, thence to Armand Bayou. The plant's maximum allowable (two-hour peak) discharge rate is 21,528 gallons per minute (47.9 cubic feet per second) and annual average discharge rate is 10 million gallons per day (15.5 cubic feet per second).

Pecan Plantation Mobile Home Park c/o Heritage Financial Group Inc. (TCEQ Permit No. 12677-001) located approximately 0.25 miles south of the intersection of Spencer Highway and Canada Street in Pasadena. The treated effluent is discharged via pipe to Spring Gully, thence to Armand Bayou. The plant's maximum allowable (two-hour peak) discharge rate is 278 gallons per minute (0.619 cubic feet per second) and annual average discharge rate is 0.100 million gallons per day (0.155 cubic feet per second).

Totals: annual average = 15.100 mgd (23.3 cfs); two-hour peak = 32,223 gpm (71.7 cfs)

Modern technology and permit requirements have greatly improved the water quality of the discharges from domestic and industrial wastewater treatment plants. Small wastewater treatment plants (typically less than 1 million gallons per day discharge) are more likely to experience operations and maintenance problems that may reduce discharge quality.

Permitted dischargers are required to monitor their discharge quality, report violations to the TCEQ, and correct the deficiencies. The TCEQ and the Harris County Pollution Control Division also inspect Armand Bayou watershed wastewater treatment plants. The Gulf Coast Waste Disposal Authority currently offers a technical assistance program for small wastewater treatment plant (less than 1 million gallons per day discharge) operators and managers.


Another source of pollutants to area water bodies originates from aging sanitary sewer collection systems. As this infrastructure degrades, stormwater enters the sanitary sewer system thereby causing a hydraulic overload, which can lead to untreated sewage bypasses and overflows to Armand Bayou and its tributaries. The Harris County Pollution Control Division monitors these excursions and works with the responsible parties to correct the problems.

The three industrial stormwater discharge permits are:

- Sunoco R&M Bayport Plant (TCEQ Permit No. 0002600-000)
- Syngenta Crop Protection (TCEQ Permit No. 0002654-000)
- Equistar Chemicals Pasadena Plant (TCEQ Permit No. 0003029-000)

Storm Water Permitting

Currently, four Armand Bayou Watershed local governments, the City of Houston, the City of Pasadena, Harris County, and the Harris County Flood Control District are required to have a storm water discharge permit as a requirement of the Phase I National Pollutant Discharge Elimination System Storm Water Program for medium (municipal separate storm sewer systems with



population between 100,000 and 249,999) and large (municipal separate storm sewer systems with population equal or greater than 250,000) communities.

Proposed Phase II rules will require all the small communities (municipal separate storm sewer systems with population located in an urbanized area, as defined by the Bureau of the Census, or located outside of an Urbanized Area and brought into the program, on a case-by-case basis) in the Armand Bayou Watershed, including La Porte, Deer Park, and Taylor Lake Village, to obtain a permit to discharge their storm water runoff

50 PHOTO BY STEPHAN MYERS



to area water bodies. It is anticipated that these communities will be required to enter into a general Texas Pollution Discharge Elimination System Phase II storm water permit or obtain an individual permit. Phase II will require the permittees to develop storm water management programs to address six areas as defined by the United States Environmental Protection Agency:

- Public Education and Outreach a program to distribute educational materials to the community or conduct outreach activities about the impacts of storm water discharges on water bodies and the steps that the public
- can take to reduce pollutants in storm water runoff
- Public Participation/Involvement including the public in developing, implementing, and reviewing the storm water management program
- Illicit Discharge Detection and Elimination a program to detect and eliminate illicit discharges, which are illegal and/or improper connections to storm drainage systems and receiving waters
- Construction Site Runoff Control a program to reduce pollutants in any storm water runoff from construction activities that result in a land disturbance of greater than or equal to one acre

- Post-Construction Runoff Management in New Development and Redevelopment — a program to address storm water runoff from new development and redevelopment projects that disturb greater than or equal to one acre, including projects less than one acre that are part of a larger common plan of development or sale
- Pollution Prevention/Good Housekeeping for Municipal Operations — a program to prevent and reduce storm water pollution from activities such as park and open space maintenance, fleet and building maintenance, new construction and land disturbances, and storm water system maintenance

As communities implement their storm water management programs, they will determine which control measures are working effectively and which must be fine-tuned to improve water quality. This is an opportunity for local communities to implement important public education and outreach activities that may reduce pollution at the source and incorporate effective best management practices to improve the quality of storm water runoff. Local ordinances that address each of the storm water management programs areas may also be enacted.

Reduced Use of Toxic Products at Homes and Businesses

An effective way to lessen pollutant impacts to area water bodies is to reduce the use of potentially toxic household products. Common products such as cleansers, fertilizers, pesticides, and herbicides may be harmful to the environment if improperly applied, stored, or disposed. These products are termed household hazardous wastes.

Presently, household hazardous waste collection days are held each spring around Earth Day by the Association of Bayport Companies, the City of Deer Park, and UH/Clear Lake. The City of Pasadena intends to implement a continuous collection program instead of a single collection event. The Texas Commission on Environmental Quality's Household Hazardous Waste webpage contains information and resources for proper use and disposal of these potentially damaging materials.

Flooding and Stormwater Management

Tools

A number of options are available to reduce flood damages. Some are termed "structural" tools, while others are termed "non-structural" tools. Examples of each type include:

"Structural" Tools

- Channelization consists of widening, deepening, lining, and/or clearing stretches of a channel.
- Channelization consists of widening, deepening, lining, and/or clearing stretches of a channel.
- Detention Basins. The concept of stormwater detention as an urban stormwater management tool is widely used throughout the Texas Gulf Coast. It is designed to alleviate expedited and increased runoff by collecting the rain that falls on a given site, directing it into a basin, and detaining it from discharging into

the stream or storm sewer system until the peak flow of the stream or system has subsided. It then releases the stormwater through a small outflow pipe that is placed at an elevation below peak flow.

- Bypass Channels
- Bridge Evaluations consist of assessing, removing, replacing and/or modifying bridges.
- Construction of Levees and/or Flood Walls
- Building New Outlets and/or Transition Structures

"Non-Structural" Tools

- Buyout of Structures, including both residential and commercial buildings, removes these structures from harm's way.
- Flood-Proofing Structures may include raising homes above flood elevations.
- Flood Alerts include warnings and temporary evacuations. The City of Pasadena implemented an automated telephone notification system, capable of notifying residents of an emergency. Residents in specified areas receive a phone call from the system, which plays a recorded message identifying recommended actions in response to the emergency. The system has simultaneous call capability.
- Floodplain Management and Regulation includes prohibiting building in the floodplain and/or applying more stringent elevation criteria for new structures.
- On-Site Measures can assist by keeping as much water as possible on individual sites, significantly contributing to a reduction in the need for large-scale detention and retention facilities. On-site measures include such things as rain or bog gardens, cisterns, and natural swales. While the individual contributions may be small, the sum of contributions over a neighborhood or subdivision could equal the volume of a standard stormwater detention basin.

Strategies

Cities within the Armand Bayou watershed address flooding of their jurisdictions in a variety of ways. Some of these include: implementing and enforcing stormwater management ordinances which regulate development characteristics, creating design manuals for construction projects, participating in federal, state and regional programs designed to reduce flooding impacts, creating plans to address multi-partner and collaborative opportunities with other local jurisdictions, regional government, educational institutions, non-profits and special purpose districts. See the Policy and Criteria Matrix in Appendix L for area jurisdiction regulations.

FEMA plays a major role in setting national policy to reduce and abate natural and man-made disasters and provides funding for projects. In the context of flood abatement, FEMA ensures that local cities implement appropriate regulations/processes through the Community Rating System. The Community Rating System is a point based system that allows a reduction in flood insurance

52 PHOTO © CLIFF MEINHARDT



premiums for all policyholders of the community if the community adopts and successfully implements certain regulatory standards and adopts processes intended to publicize related information. FEMA provides funding for disaster relief and mitigation, which is distributed through the Texas Division of Emergency Management in accordance with state mitigation priorities.

The waterways of the region form an integral and distinguishing part of the local landscape, offering distinctive vistas, whether in their original natural condition, or sculpted by modernization. Entities working in the Armand Bayou watershed utilize several strategies for reducing the risk of flooding from these waterways, with appropriate regard for community and natural values.

The most comprehensive effort of the Harris County Flood Control District (HCFCD) to actually reduce flood levels and flood damages comes from implementing projects, which HCFCD carries out on its own and through partnerships with others. Foremost among several key components of HCFCD's Capital Improvement Program is District's partnership with the U.S. Army Corps of Engineers. This association has helped bring about federal funding assistance for flood damage reduction projects. HCFCD also funds its own Regional Program of projects.

Prevention

Many of the low impact development measures discussed previously serve to detain stormwater on the site. Using compost to increase soil permeability, cisterns, pervious pavement, etc, all serve to increase infiltration into the soil, which not only improves water quality, it also decreases the speed and amount of runoff coming off of a site. No institutional structure or program exists for promoting prevention through on-site measures.

Within city boundaries, local floodplain administrators conduct hydrological engineering analysis to ensure that new development does not exacerbate existing flooding problems by adding an additional burden to the primary drainage system. HCFCD assumes this role outside of local jurisdictions and within some jurisdictions that defer to HCFCD for that purpose. Strict adherence to the FEMA guidelines is recommended for existing and new developments in the storm surge areas.

One initiative, HCFCD's Frontier Program, aims for acquisitions that reserve land in developing areas. This program prevents dramatic increases in impervious surface cover and thus reduces flooding. Another initiative of HCFCD, known as the Tropical Storm Allison Recovery Project (TSARP), will help increase understanding of the areas at risk of flooding from the primary bayou systems. Jointly funded by FEMA and HCFCD, TSARP will result in fully updated computer models and floodplain maps for all of Harris County. TSARP will generate a new set of Flood Insurance Rate Maps. The upshot of TSARP will be a more disaster resistant community that is better prepared for the next major flooding event.

Detention

Within city boundaries, local floodplain administrators regulate construction of detention facilities to mitigate increases in downstream discharge. HCFCD again assumes this role outside of local

jurisdictions and within some jurisdictions that defer to HCFCD for that purpose. Detention is used to varying degrees by different jurisdictions. Communities in the watershed require detention for large residential developments, and most require detention in some form for even small commercial development. Several onsite and subregional detention facilities are located in the watershed. Some of these are on upper Horsepen Bayou, the Ellington Air Force Base, and near the actively developing Beltway 8 Fairmont Parkway area.

In a private analysis for Friendswood Development Company, potential benefits of detention along the lower reaches of Horsepen Bayou were investigated, but no benefits in lowering peak flows were found.

In 1996, HCFCD partnered with the City of Pasadena to produce an analysis of potential measures that would help contain the 100-year flood frequency event. The report, done by Klotz and Associates Inc., quantified the amount of existing right of way along the main stem of Armand Bayou, and quantified the amount of remaining undeveloped sites in the watershed that would be suitable for detention pond construction. The report also recommended actions to increase the flow capacity of the main stem of the bayou coupled with acquisition of the identified tracts to provide additional detention. Specifically, the report recommended a total of 1,373 acre-feet of detention volume be constructed on 6 sites. No analysis of potential measures was conducted outside of Pasadena in this report.

Drainage

HCFCD and local jurisdictions have worked to create a network of channelized streams throughout the county, including the upper reaches of Armand Bayou and its tributaries. Channelization accelerates the movement of water out of the neighborhoods, reducing the threat of flooding in the vicinity, but may increase flooding risk downstream. Extensive maintenance is performed by the jurisdictions and by HCFCD of their respective channel systems to ensure that the intended flood carrying capacity is available when the rains come. Downstream of Bay Area Boulevard, flood reduction and management options are limited in addition to being prohibitively expensive.

Public Outreach

Almost every organization involved in water, watershed, or water quality work in the Armand Bayou area deals at least tangentially with public education and outreach. Locally existing outreach programs are listed in Appendix I, Appendix J, and Appendix M. However, as previously stated, while a substantial amount of outreach activity occurs in the watershed and surrounding areas, the efforts lack a unified approach. The efforts are somewhat of a "shotgun" approach, scattered and unorganized.

Nationally, however, several examples of well-organized outreach programs may be found, as well as organizations dedicated to supporting such efforts. Some of the more effective, well-known ones are listed in Appendix M.

54 PHOTO © CLIFF MEINHARDT



Monitoring and Measuring Progress

Habitat

It is important to monitor overall changes in habitat to know whether critical habitat areas are threatened. Remaining habitat can be monitored either in terms of quality or quantity. Quality monitoring involves measuring specific indicators, such as biodiversity, percent cover, or range quality over time. This kind of monitoring requires a fair amount of scientific rigor to insure that results are comparable over time.

Monitoring the quantity of remaining habitat is comparatively simple. Once a habitat map has been established (as it has for the Armand Bayou watershed), changes in habitat coverage and composition can be monitored. Tools can include aerial photography, satellite imagery, and field surveys.

To be effective, monitoring data should be stored and manipulated in a geographic information system (GIS). The data can be stored geographically (e.g., geo-referenced), and maps of change can easily be generated.

Water Quality

Water quality monitoring involves the collection of data on many physical, chemical, and biological parameters that indicate the health of the aquatic environment. Water quality measurement is an assessment of the collected data and draws conclusions as to whether water bodies are meeting standards, as set by the Texas Commission on Environmental Quality (TCEQ) and approved by the United States Environmental Protection Agency (EPA). The State of the Watershed, Water Quality section in this plan lists such parameters that were assessed for Armand Bayou.

Water quality in the Armand Bayou Watershed is monitored by various entities, including the TCEQ, City of Houston Health and Human Services Department, and by local citizen monitors through the Texas Watch Program. Each entity has its own set of monitoring stations, which are coordinated by the local Texas Clean Rivers Program partner agency, the Houston-Galveston Area Council. The Clean Rivers Program is a state-fee funded monitoring, assessment, and public outreach program that provides the opportunity to approach water quality issues within a watershed at the local and regional level through coordinated efforts among diverse organizations.

Volunteer monitoring also has a role. The Texas Watch Program is a network of trained volunteers and supportive partners working together to gather information about the natural resources of Texas and to ensure the information is available to all Texans. Volunteers are trained to collect quality-assured information that can be used to make environmentally sound decisions. The program is administered by Texas State University through a cooperative agreement with the TCEQ and EPA.

The water quality is assessed by the TCEQ on a biennial basis as a part of the state's water quality inventory, or "305(b) report." The biennial assessment also includes a listing of those water bodies that do not meet their assigned uses, known as the "303(d) list." These uses can include aquatic life use, contact recreation use, noncontact recreation use, drinking water supply use, fish consumption use, and oyster waters use.

Flooding and Stormwater Management

Flood Level Gauges

The Harris County Flood Control District and the Harris County Office of Emergency Management (HCOEM) maintain a system of rainfall and stream level gauges in Harris County. HCOEM and HCFCD use the gauge information to work with the local office of the National Weather Service to generate flood warnings during potential flooding events. The system presently includes 5 gauges within the Armand Bayou watershed. Real time gauge data can be accessed at www.hcoem.org.

Flood Damage/Debris Lines Reports

The Harris County Flood Control District, the Permit Office of the Harris County Department of Public Infrastructure, and the various cities within the watershed prepare flood damage and debris line reports after significant flooding events. The reports are generated by physical inspection of flooded areas after floodwaters recede. Personnel from the agencies will drive the flooded areas looking for evidence of flooding, including high water marks on structures and damaged carpet, sheetrock and other items recently removed from the flooded structure. Individual reports are maintained by each of these entities, and are available for review at their offices.

Public Outreach

Dr. Steven Klineberg, of Rice University's Sociology Department, and his students have conducted annual extensive surveys of the Galveston Bay area about environmental awareness. Such baseline information is crucial to determine true impact.

Data Gaps

Habitat

Many data gaps exist in knowledge of the habitat of Armand Bayou. Among the information needs are:

- A better understanding of the phytoplankton community of the Bayou as it relates to sediment/water column nutrient fluxes, and compared to a non-enriched system to elucidate the water quality problem and its likely impact on fisheries.
- A benefit/cost analysis of how to reduce nutrient flow into the Bayou (water quality is a fishery habitat parameter).
- A model of anthropogenic nutrient and pollutant inputs into the Bayou with sinks and outflows also identified, also including modeling of pre-settlement flows into the Bayou as well.
- A comprehensive map of wetland mitigation and other habitat restoration/creation sites and a report on their success.
- A new wetlands inventory map and a map of all ditches and waterways that make up the watershed.
- A wildlife habitat conservation plan that outlines areas of particular value and options for conserving them and connecting them to the core area (ABNC).
- Identification of potential plant and animal reintroductions that could benefit the watershed.
- Economic and ecological benefits of natural habitats.

Water Quality

The Texas Surface Water Quality Standards were designed to cover a large range of water bodies throughout the state, and represent a minimum for regulatory purposes. They are not an index for determining estuarine health and so may not capture the goals of the Armand Bayou Watershed Partnership. Appropriate standards for various water quality parameters from reference watersheds, including dissolved oxygen, should be collected and utilized in the analysis of the health of the watershed. Currently, TCEQ is collecting such data. In addition to this overarching need, other needs include:

- Automated 24-hour dissolved oxygen sampling to better capture critical dissolved oxygen minima that impact the aquatic life community.
- More frequent sampling of metals and organic compounds in water and sediment.

- Human health risks of contact recreation activities.
- Bacterial source tracking studies to determine sources of, and develop best management practices to reduce, bacteria concentrations.
- Information and analysis of coastal tidal waters (especially flat areas), considering the changes in stream gradients caused by subsidence
- Data on the efficiency of local best management practices for storm water quality improvement are needed. For example, many of the engineering practices related to storm water detention and infiltration may be inappropriate for local topography, soil types, and rainfall regimes.
- In lieu of event mean concentration estimations, primary data on storm water runoff quality.
- Storm water runoff contaminant loading, such as sediment, based upon the primary data and studies on the cumulative impacts of such loading.
- Information on long-term effects of sediment accumulations in detention basins, including data regarding hazardous substances and effects on groundwater.

Flooding and Stormwater Management

The choice of the most effective methodologies of stormwater management to reduce flooding and the search for the most publicly acceptable options has generated vigorous discussions. As stormwater management authorities search for methods that combine effectiveness with public acceptability, watersheds become a laboratory for determining methods that will optimize habitat and open space while maximizing flood reduction. The issues of channelization vs. detention, choices of construction material, choices of vegetative ground cover, and the use of open space to manage stormwater are constantly being reviewed. As stormwater management evolves beyond concrete and channelization, it will yield data on the effectiveness of new techniques to reduce flooding and preserve habitat.

Public Outreach

Little to no research has been done to date on outreach in the Armand Bayou watershed and its effectiveness, nor of what people know about the watershed.

Next Steps

his Phase I Armand Bayou Watershed Plan presents the current state of the watershed, the current management programs and practices, and the current tools and strategies used throughout the watershed. The Phase II Armand Bayou Watershed Plan will build on the Phase I plan to develop a more complete plan that will begin to implement the mission and vision of the Watershed Partnership.

The Phase II Plan will identify specific objectives and tasks in ways that build partnerships, coordinate actions, leverage resources, and enhance opportunities for success. Development of the Phase II Plan will involve reaching out further into the watershed community to expand involvement, participation, and stewardship.

The Steering Committee and Watershed Partnership recently adopted formal procedures for their structure and operation to be used throughout the Phase II Plan development process. It will begin with the publication, release, and distribution of Phase I Plan, Executive Summary, and informational brochures. Considerable public outreach will be conducted to promote public awareness and education about the Armand Bayou watershed. The existing subcommittees will continue to operate and others may be added as needed. It is anticipated that the already strong and broad participation will strengthen as the Phase I Plan is publicized and Phase II plans begin to develop. Target dates for milestones and completion of the Phase II Plan will be generated as part of the plan development process.



Appendix A. List of Acronyms

LIDAR umhos/cm Micromhos per centimeter, a unit of measure for Light Detection And Ranging LLT Legacy Land Trust conductivity mg/L Milligrams (1/1,000 gram) per liter, a unit of measure for μg/L Micrograms of solute per liter, a unit of measure for concentration concentration ABC Association of Bayport Companies Mean Sea Level msl **NASA** National Aeronautics and Space Administration **ABNC** Armand Bayou Nature Center **ABWWG** Armand Bayou Watershed Working Group **NEPA** National Environmental Protection Act **BAHEP NFIP** National Flood Insurance Program Bay Area Houston Economic Partnership **BFE** Base Flood Elevation **NGO** Non-Governmental Organization **BMP** Best Management Practice NOAA National Oceanic and Atmospheric Administration CAC Citizens' Advisory Council **NPDES** National Pollution Discharge Elimination System Natural Resources Conservation Service CAP **NRCS** Community Advisory Panel National Wildlife Federation CCCCoastal Coordination Council **NWF OWOW** EPA's Office of Wetlands, Oceans, and Watersheds CIMA Channel Industries Mutual Aid CIP Capital Improvement Program, of the Harris County **PDR** Purchase of Development Rights **PPT** Parts Per Thousand Flood Control District **CRS** SAV Submerged Aquatic Vegetation FEMA's Community Rating System **SEP CWA** Supplemental Environmental Project Program of the Clean Water Act DO Dissolved Oxygen Texas Commission on Environmental Quality EA Environmental Assessment **SFHA** Special Flooding Hazard Area **EFH** Essential Fish Habitat **SWANCC** Solid Waste Agency, of Northern Cook County Illinois East Harris County Manufacturers Association **SWMP** Stormwater Management Program **EHCMA** TCE Texas Cooperative Extension, of Texas A&M University EIH Environmental Institute of Houston Texas Commission of Environmental Quality **TCEQ EIS** Environmental Impact Statement Texas Coastal Watershed Program, of Texas Sea Grant **EPA** U.S. Environmental Protection Agency **TCWP** and Texas Cooperative Extension **ERM** Effects Range - Median **TCWRP ESA** Endangered Species Act Texas Corporate Wetland Restoration Program **FBFM** TDR Transfer of Development Rights Flood Boundary and Floodway Map **TGLO** Texas General Land Office **FEMA** Federal Emergency Management Agency TNC **FEMD** Harris County Facilities and Emergency Management The Nature Conservancy **TNRCC** Texas Natural Resource Conservation Commission **FHBM** Flood Hazard Boundary Maps (now Texas Commission on Environmental Quality) **TPDES** FIRM Flood Insurance Rate Map Texas Pollution Discharge Elimination System **GBC** Galveston Bay Council, of the Galveston Bay Estuary TPL The Trust for Public Land **TPWD** Texas Parks and Wildlife Department **GBEP TSARP** Tropical Storm Allison Recovery Project Galveston Bay Estuary Program, of the Texas Texas Sea Grant College Program Commission on Environmental Quality **TSG GBF TSS** Total Suspended Solids Galveston Bay Foundation **TWDB** Texas Water Development Board **GBIC** Galveston Bay Information Center **GCWDA** Gulf Coast Waste Disposal Authority **TWPC** Texas Water Policy Council UA Urbanized Area **GLO** Texas General Land Office Harris County Flood Control District **UHCL** University of Houston - Clear Lake **HCFCD HCOEM** Harris County Office of Emergency Management **USACE** U.S. Army Corps of Engineers **HCPCD USDA NRCS** Natural Resources Conservation Service, of the U.S. Harris County Pollution Control District **HCSWCD** Harris County Soil and Water Conservation District Department of Agriculture H-GAC Houston-Galveston Area Council **USFWS** U.S. Fish and Wildlife Service, of the U.S. Department

of the Interior

U.S. Geological Survey

Wildlife Habitat Council

USGS

WHC

HGCSD

HHW

JTF

LID

HMGP

Harris-Galveston Coastal Subsidence District

Household Hazardous Waste

Low Impact Development

Joint Task Force

Hazard Mitigation Grant Program

Appendix B. Glossary

- 303(d). Refers to section 303(d) of the Clean Water Act. Every two years, states must assess the quality of their water and submit a report to the EPA detailing the extent to which each water body in the state meets water quality standards. The TCEQ publishes this assessment as the Texas Water Quality Inventory and 303(d) List. The inventory gives the status of all surface water bodies of the state that were evaluated for the given assessment period. The 303(d) List is an important management tool produced as part of the assessment. It identifies waters for which preventive measures are not sufficient to achieve established water quality standards. These waters are often referred to as "impaired" water bodies.
- Algal Bloom. Algae are microscopic plants, and most are aquatic. Algal blooms occur in both marine and freshwater environments when an algal species out competes other species and reproduces rapidly. Algal blooms can be caused by multiple factors, but usually by excess nutrients, which cause algae growth and reproduction to increase dramatically into a bloom. In other instances, something may change in the environment so that certain algae can out compete the other algae for food, which can result in a bloom of the algae with the advantage. An algal bloom can kill fish and other aquatic life by decreasing sunlight available to the water and by using up all of the available oxygen in the water. A harmful algal bloom (HAB) is a special algal bloom that produces harmful toxins detrimental to plants and animals.
- Best Management Practice (BMP). Structural and nonstructural techniques that store or treat stormwater runoff to reduce flooding, remove pollutants, and provide other amenities.
- Biological Oxygen Demand (BOD). The amount of oxygen consumed by the natural decomposition of biological matter or chemical reactions in the water column. BOD is often used as a measure of organic pollutants discharged into streams. BOD loadings tend to deplete oxygen water in the receiving body as the organic material is decomposed, lowering dissolved oxygen content.
- **Chlorophyll-a.** The primary photosynthetic pigment of plants that gives them their green color. Measured as an indicator of water quality. High levels of chlorophyll-a may indicate an algal bloom.
- Coastal floodplain flooding. (Also called "storm surge flooding.") When the storm surge associated with a hurricane or tropical disturbance pushes water onshore and inundates low lying coastal areas.
- Conservation easement. A legally enforceable agreement between landowner(s) and a conservation group or government body, allowing the landowner(s) to continue ownership and most/all current uses while devoting the land to specified long-term conservation uses.
- **Conductivity.** The ability of a water sample to conduct electricity. Conductivity is related to salinity, and is a measure of the concentration of dissolved solids or salts in the water.
- Cone of Subsidence. The cone-shaped subsidence of the water table caused by overwithdrawal (overpumping) of groundwater, which lowers the water table.
- **Dissolved Oxygen (DO).** The concentration of oxygen dissolved in the water column, and available for biochemical activity. The amount of water that can dissolve in water varies with salinity and temperature,

- such that cold, fresh water can hold more oxygen when fully saturated than warm, salt water
- Ecological footprint. The extent and breadth of impacts that an activity has on the surrounding ecosystem. For example, the placement of a wide, well-maintained utility easement through the middle of a contiguous, pristine forest would be considered to have a much larger ecological footprint than the clearing of a few trees at the forest's edge for a roadsign. The easement would bisect a previously intact ecosystem, create extensive forest edge, and provide opportunities for penetrations of new species such as the Brown-headed Cowbird, all of which can significantly alter the system's ecology, while removing a few trees at the forest's edge would not likely have serious ecological impacts.
- Estuary. A semi-enclosed system comprising a transition from freshwater to marine environments, where freshwater from rivers, bayous and tributaries mixes with salt water from an ocean. This mixing provides a unique environment that houses diverse flora and fauna. The Galveston Bay estuary is a highly productive, nutrient rich ecosystem that provides critical nursery areas for juvenile marine organisms such as shrimp, oysters, crabs, and numerous fish species.
- **Estuarine.** Adjective, of or relating to an estuary. Example: estuarine ecology.
- **Eutrophic.** Characterized by an excess accumulation of nutrients, increased algal production, and low dissolved oxygen levels.
- **Fecal coliform bacteria.** Bacteria found in the intestinal tracts of warm-blooded animals. These organisms are used as indicators of fecal pollution and the possible presence of waterborne pathogens.
- Flood Damage Reduction Plan (FDRP). Map developed to lessen the damages to an area caused by flooding that can include a combination of structural and non-structural elements.
- Flood Insurance Rates Map (FIRM). Map showing the areas subject to flooding from a primary flooding source, typically major rivers, channels and their tributaries, and are meant to help determine the risk of flooding for a property. The FIRMs show floodplains based on a 1% flood, and sometimes floodplains based on a 2% flood
- Floodplain. A strip of relatively level land bordering a stream, built of sediment carried by the stream and dropped in the slack water beyond the influence of the swiftest current. It is called a living floodplain if it is overflowed in times of high water, or a fossil floodplain if it is beyond the reach of the highest flood.
- **Habitat.** (Also called "natural area.") Habitat refers to natural areas that are suitable for wildlife, and that retain at least some of their natural character.
- Impaired waterbody. A waterbody is impaired when it does not support the uses established for it by the Texas Surface Water Quality Standards. Impaired waterbodies are listed on the Texas 303(d) list.
- **Impervious cover.** Groundcover, natural or manmade, that does not allow storm water to infiltrate into the ground. Examples of impervious cover include pavement, buildings and rock.
- **Indicator.** Measurable quantity of a chemical (i.e., elements or compounds) or biota (i.e., organisms, species, or communities) that can be used to

evaluate the relationship between pollutant sources and their impact on environmental conditions.

Low Impact Development (LID). A technique to maintain or mimic predevelopment runoff conditions through a variety of small landscape features that infiltrate, filter, store, evaporate, and detain runoff close to its source. LID addresses stormwater through small, cost-effective landscape features located at the lot level.

Macroinvertebrate. Macroinvertebrates are invertebrate animals, animals without vertebral columns or spinal chords, that are visible to the naked eye. Those that inhabit the bottom of water bodies are referred to as benthic macroinvertebrates, or benthos. Macroinvertebrates are critical links in the food webs of aquatic systems. As many are sensitive to pollutants, and are often fairly immobile compared to fish species, they are useful indicators of water quality.

Main stem. The major channel of a waterbody into which tributaries flow. **Microgram (\mug).** One one-millionth of a gram; 10^6 gram.

Mima mound (Also called "pimple mound.") Circular to elliptical mounds up to 150 feet in diameter and two to four feet in height from the general ground level. These features are often found in association with freshwater depressional wetlands in prairie pothole complexes.

Natural area. (Also called "habitat.") Habitat refers to natural areas that are suitable for wildlife, and that retain at least some of their natural character.

Nitrates. Nitrates are compounds containing the nitrate ion (NO3-). Nitrates are important nutrients for green plants.

Nitrites. Nitrates are compounds containing the nitrite ion (NO2-), often produced by bacterial processing of ammonia. Nitrites are toxic to many animal species, as they bind to hemoglobin and interfere with respiration.

Non-point source (NPS). Pollution originating from many diffuse sources rather than one specific, identifiable source. Non-point source pollution is caused by rainfall or snowmelt. As the runoff moves, it picks up and carries away natural and man-made pollutants, finally depositing them into lakes, rivers, wetlands, coastal waters, and groundwater.

Non-point source pollution. Pollution originating from many diffuse sources rather than one specific, identifiable source.

Nutrient. Any substance used by living things to promote growth. This term is usually applied to nitrogen and phosphorous in water and wastewater, but can also be applied to other essential and trace elements. Excess quantities of nutrients can contribute to water quality problems and eutrophication.

Open space. Any undeveloped area, and includes natural habitat as well as parks, pastures, and water.

Overbank flooding. (Also called "shallow floodplain" flooding). Occurs when the water level in stream or channel rises to a level higher than the channel bank, inundating the area adjacent to the channel.

Pervious cover. Groundcover, natural or manmade, that allows storm water runoff to infiltrate into the ground.

Pheophytin-A. One of many photosynthetic pigments. Measured as an indicator of water quality.

Phospohorus (Total P). Phosphorus is an essential nutrient in plant growth.

Total phosphorus is a measure of all the various forms of phosphorus that are found in a water sample. Excess phosphorus can contribute to algal blooms and eutrophication.

Photosynthesis. The process by which many plants and algae convert energy in sunlight to chemical forms of energy that can be used by biological systems.

Phytoplankton. Photosynthetic aquatic organisms carried about by water

motion. Phytoplankton are primary producers and form the foundation of the food chain in many ecosystems.

Pimple mound. (Also called "mima mound.") Circular to elliptical mounds up to 150 feet in diameter and two to four feet in height from the general ground level. Pimple mounds are often found in association with freshwater depressional wetlands in prairie pothole complexes.

Point source. Any discernible, confined and discrete conveyance, such as a pipe, ditch, channel, tunnel, conduit, discrete fissure, or container. It also includes vessels or other floating craft from which pollutants are or may be discharged. By law, the term "point source" also includes concentrated animal feeding operations, which are places where animals are confined and fed.

Point source pollution. Pollutants that come from a concentrated, discernable originating point, such as a pipe from a municipal wastewater treatment plant or factory or a large registered feedlot with a specific point of discharge.

Prairie pothole. Circular to irregular, undrained depressions scattered on the ground surface. These features are most often remnants of ancient river channels, partially filled with sediments, and abandoned by natural migration of the river channels. These potholes seasonally fill with water and are important in retaining water during rain events, processing pollutants and retaining sediments to improve the quality of water that eventually winds up in streams, and provides important habitat for a diversity of plant and animal species, notably waterfowl.

Rain Garden. A garden used to capture water during rainfall events. These gardens are usually planted with wetland or bog plants, which help in processing pollutants and trapping sediments, resulting in cleaner water runoff.

Respiration. In this document, reference is made to cellular respiration. Cellular respiration is the use of oxygen by living organisms during metabolic processes that generate energy.

Riparian. Pertaining to the banks of a stream.

Runoff. See Stormwater Runoff.

Salinity. The concentration of dissolved salts in water.

Secci Depth. The depth at which a standard black-and-white disc is indistinguishable from the surrounding water. Secci depth is used as a measure of water clarity, or turbidity (see definition below).

Sediment. Particles of sand, clay, silt, and plant matter deposited in slow moving areas of streams and rivers and in reservoirs and estuaries.

Storm surge flooding. (Also called "coastal floodplain" flooding.). Occurs when the storm surge associated with a hurricane or tropical disturbance pushed water onshore and inundates low lying coastal areas.

Shallow floodplain flooding. (Also called "overbank" flooding.)

Occurs when water level in stream or channel rises to a level higher than the channel bank, inundating the area adjacent to the channel.

Stormwater. Runoff from land and impervious areas such as paved streets, parking lots, and building rooftops during rainfall and snow events.

Stormwater runoff. (Also called "runoff.") Rainfall that does not evaporate or infiltrate into the gound but instead flows across land and into waterbodies

Total Maximum Daily Load (TMDL). Maximum amount of pollutant loading that a waterbody segment can receive and still support water quality standards/designated uses.


Toxicity. The degree to which a substance is harmful to the health of humans or other organisms.

Trophic. Trophic state of a waterbody refers to its nutritional status.

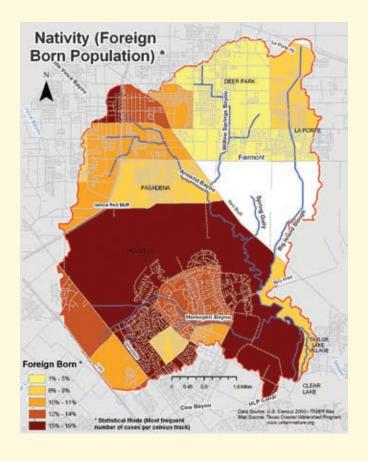
Various classification schemes exist that group waterbodies into discrete trophic (quality) states along a continuum from oligotrophic (poorly nourished) to mesotrophic to eutrophic to hypereutrophic (overnourished).

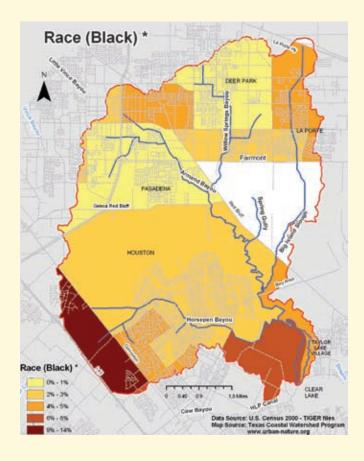
Turbidity. A measure of the cloudiness of water, which is a function of the amount of suspended material, both organic and inorganic. Typically turbidity is measured by determining the extent to which light is attenuated in passing through water.

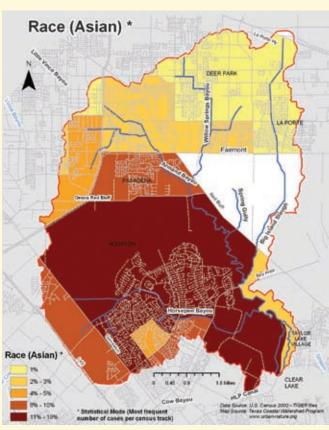
Water column. Refers to the vertical region in a water body anywhere between the surface and the bottom, but not inclusive of the surface or bottom.

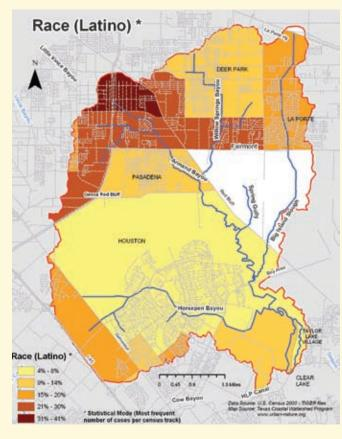


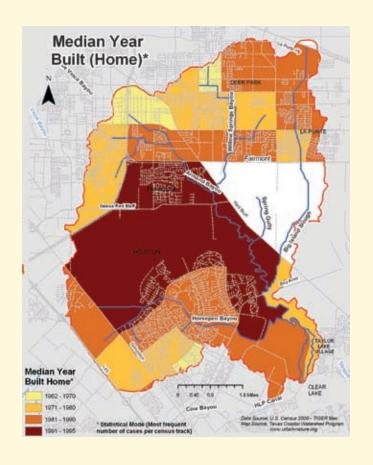
Appendix C. Demographics

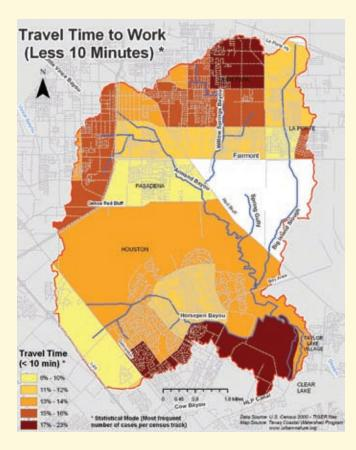


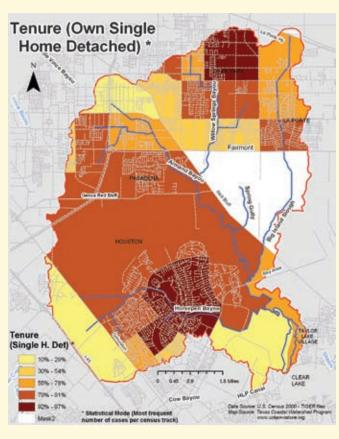












Appendix D. Armand Bayou Watershed Partnership Membership

Latrice Babin Harris County Pollution Control Bill Baker Reliant Energy

Carol Baker Harris-Galveston Coastal Subsidence

Charles Bayer Texas Commission on Environmental

Quality

Peter Bowman University of Houston-Clear Lake Linda Broach Texas Commission on Environmental

Quality

Joe Broadus U.S. Geological Survey

Erwin Burden City of Pasadena

Texas Commission on Environmental Robert Burgess

Texas Parks and Wildlife Department David Buzan James Byrd Clear Lake City Water Authority

Jim Callan Shell Oil Company

Del Cannon Natural Resources Conservation Service

Katie Chimenti Galveston Bay Conservation and

Preservation Assocation

Ben Connelley City of Deer Park

Cindy Contreras Texas Parks and Wildlife Department

Jeff DallaRosa Galveston Bay Estuary Program Jeanetta Daly Syngenta (Bayport Industries)

Wendell Daniel Sam Houston Resource Conservation

and Development

Rachel Decker Harris County Flood Control District Winston Denton

Texas Parks and Wildlife Department

Helen Drummond Galveston Bay Estuary Program

Annette Dwyer Middle Basin Citizens' Representative

Jeff East U.S. Geological Survey

Alecya Gallaway University of Houston-Clear Lake

Theo Glanton City of Houston

Lisa Gonzalez Houston Advanced Research Center

Myron Hess National Wildlife Federation

Helen Hodges SSCI Environmental

Diane Humes Lower Basin Citizens' Representative

Michael Isermann City of Pasadena

John Jacob Texas Coastal Watershed Program

Buddy Jacobs City of La Porte

Ric Jensen Texas Water Resources Institute

Daniel Johnson Pasadena Chamber of Commerce Ron Jones

U.S. Fish and Wildlife Service

Scott Jones Galveston Bay Estuary Program

Kathy "KD" Dean Natural Resources Conservation Service

Larry Koenia Texas Commission on Environmental

Quality

Christine Kolbe Texas Commission on Environmental

Quality

Mark Kramer Armand Bayou Nature Center Glen Laird Harris County Flood Control District Jim Lester Houston Advanced Research Center

Texas Coastal Watershed Program

Legacy Land Trust

John Machol U.S. Army Corps of Engineers Julie Massey Texas Marine Advisory Service

Galveston County Agent

Carl Masterson Houston-Galveston Area Council Robert McCarty Engineering Consultant, PBS & J Cathy McCoy

National Association of Conservation

Districts

Texas General Land Office Garry McMahan

Cliff Meinhardt Legacy Land Trust Sara Metzger City of Pasadena

Courtney Miller Galveston Bay Foundation

Natalie O'Neill Taylor Lake Village

Randy Palachek Parsons

Ricardo López

Jennifer Lorenz

Donna Phillips Texas Commission on Environmental

Patricia Radloff Texas Parks and Wildlife Department Suz Rosenberg Galveston Bay Estuary Program

Gene Rushing Harris County Flood Control District

Breck Sacra Reliant Energy

Theron Sage University of Houston-Clear Lake Colin Shackelford Texas Cooperative Extenstion Linda Shead The Trust for Public Land

Mona Shoup Friends of Clear Creek

Andy Sipocz Texas Parks and Wildlife Department Gilbert Smith

Harris County Precinct Two

Steve Smith Texas Commission on Environmental

Quality

Steve Speer City of La Porte

Ralph Taylor Harris County Flood Control District

Tim Tietjens City of Pasadena

Bill Toth Syngenta (Bayport Industries)

Texas General Land Office Blake Traudt Raul Villareal Natural Resources Conservation Service Michi Vojta Texas Coastal Watershed Program Kelly Jo Waldo Texas Coastal Watershed Program Brenda Weiser University of Houston-Clear Lake Natalie Wiest Galveston Bay Information Center Houston Sierra Club Page Williams Terry Woodfin Harris County Flood Control District Woody Woodrow Texas Parks and Wildlife Department



Steering Committee of the Armand Bayou Watershed Working Group

Linda Shead	(Committee Chair)	The Trust for Public Land	Non-profit
Michi Vojta	(Facilitator)	Texas Coastal Watershed Program	
James Byrd		Clear Lake City Water Authority	
Ben Connelley		City of Deer Park	
Jeanetta Daly		Bayport Industries (Syngenta)	
Annette Dwyer		Armand Bayou Watershed Citizen Representative	
Theo Glanton		City of Houston	
Diane Humes		Armand Bayou Watershed Citizen Representative	
John Jacob		Texas Coastal Watershed Program	
Daniel Johnson		Pasadena Chamber of Commerce	
Scott Jones		Galveston Bay Estuary Program	Agency
Mark Kramer		Armand Bayou Nature Center	Non-profit
Courtney Miller		Galveston Bay Foundation	Non-profit
Steve Speer		City of La Porte	
Tim Tietjens		City of Pasadena	
Blake Traudt		General Land Office	Agency
Terry Woodfin		Harris County Flood Control District	Agency
Woody Woodrow		Texas Parks & Wildlife Department	Agency

PHOTO BY STEPHAN MYERS 67

Appendix E. Species Lists

The species lists contained herein are as complete as possible given the information available at the time of writing of this document. Please note that the ABWWG makes no claims that the list is completely comprehensive. When reviewing the species lists, the following should be considered:

- While the list is large, most of the animals and plants contained in Appendix F have been greatly reduced in abundance
- and distribution, with individuals now restricted to relatively small land areas,
- 2. The status of most of the listed species is unknown and the chance for long-term existence of their populations in the Armand Bayou Watershed is unknown, and
- 3. That many species listed in Appendix F may already have been extirpated from the watershed.

Species of birds observed in the Armand Bayou Watershed and Armand Bayou Coastal Preserve. Source: Armand Bayou Nature Center staff observations. Birds Common Name Notes Genus Species Family Anhinga Anhinga anhinga Anhingidae Ani, Groove-Billed Crotophaga sulcirostris Cuculidae Bittern, American Ardeidae Botaurus lentiginosus Ardeidae Bittern, Least Ixobrychus exilis Blackbird, Brewer's Icteridae Euphagus cyanocephalus Blackbird, Red-Winged Icteridae Agelaius phoeniceus Bluebird, Eastern Turdidae Sialia sialis **Bobolink** Dolichonyx oryzivorus Icteridae Bobwhite, Northern Odontophoridae Colinus virginianus Bunting, Indigo Cardinalidae Passerina cyanea Emberizidae Bunting, Lark Calamospiza melanocorys Bunting, Painted Cardinalidae Passerina ciris Caracara, Crested Accipitridae Caracara plancus Cardinal, Northern Cardinalidae Cardinalis cardinalis Cathird, Gray Dumetella carolinensis Mimidae Chat, Yellow-Breasted Icteria virens Parulidae Chickadee, Carolina Poecile carolinensis Paridae Chicken, Attwater's Prairie Phasianidae Tympanuchus cupido attwateri Endangered; extirpated from watershed Chuck-Will's-Widow Caprimulgidae Caprimulgus carolinesis Coot, American Fulica americana Rallidae Cormorant, Double-Crested Phalacrocorax auritus Phalacrocoracidae Cormorant, Neotropic Phalacrocorax brasilianus Phalacrocoracidae Cormorant, Olivaceous Phalacrocorax olivaceus Phalacrocoracidae Cowbird, Brown-Headed Icteridae Molothrus ater Crane, Sandhill Grus canadensis Gruidae Creeper, Brown Certhia americana Certhiidae Crow, American Corvus brachyrhynchos Corvidae Cuckoo, Black-Billed Coccyzus erythropthalmus Cuculidae Cuckoo, Yellow-Billed Coccyzus americanus Cuculidae Dickcissel Cardinalidae Spiza americana Dove, Common Ground Columbidae Columbina passerina

Birds	Common Name	Genus Species	Family	Notes
	Dove, Inca	Columbina inca	Columbidae	
	Dove, Mourning	Zenaida macroura	Columbidae	
	Dove, Rock	Columba livia	Columbidae	
	Dowitcher, Long-Billed	Limnodromus griseus	Scolopacidae	
	Duck, Black-Bellied Whistling	Dendrocynga autumnalis	Anatidae	
	Duck, Mottled	Anas fulvigula	Anatidae	
	Duck, Ruddy	Oxyura jamaicensis	Anatidae	
	Duck, Wood	Aix sponsa	Anatidae	
	Eagle, Bald	Haliaeetus leucocephalus	Accipitriidae	
	Egret, Cattle	Bubulcus ibis	Ardeidae	
	Egret, Great	Ardea alba	Ardeidae	
	Falcon, Peregrine	Falco peregrinus	Falconidae	
	Finch, Purple	Carpodacus purpureus	Fringillidae	
	Flicker, Northern	Colaptes auratus	Picidae	
	Flycatcher, Acadian	Empidonax virescens	Tyrannidae	
	Flycatcher, Great Crested	Myiarchus crinitus	Tyrannidae	
	Flycatcher, Least	Empidonax minimus	Tyrannidae	
	Flycatcher, Scissor-Tailed	Tryannus forticatus	Tyrannidae	
	Flycatcher, Vermillion	Pyrocephalus rubinus	Tyrannidae	
	Frigatebird, Magnificent	Fregata magnificens	Fregatidae	
	Gallinule, Purple	Porphyrula martinica	Rallidae	
	Gnatcatcher, Blue-Gray	Polioptila caerulea	Sylviidae	
	Goldeneye, Common	Bucephala clangula	Anatidae	
	Goldfinch, American	Carduelis tristis	Fringillidae	
	Goose, Canada	Branta canadensis	Anatidae	
	Goose, Greater White-Fronted	Anser albifrons	Anatidae	
	Goose, Snow	Chen caerulescens	Anatidae	
	Grackle, Common	Quiscalus quiscula	Icteridae	
	Grackle, Great-Tailed	Quiscalus mexicanus	Icteridae	
	Grebe, Eared	Podiceps nigricollis	Podicipedidae	
	Grebe, Pied-Billed	Podilymbus podiceps	Podicipedidae	
	Grosbeak, Blue	Guiraca caerulea	Cardinalidae	
	Grosbeak, Rose-Breasted	Pheucticus ludovicianus	Cardinalidae	
	Gull, Herring	Larus argentatus	Laridae	
	Gull, Laughing	Larus atricilla	Laridae	
	Gull, Ring-Billed	Larus delawarensis	Laridae	
	Harrier, Northern	Circus cyaneus	Accipitridae	
	Hawk, Broad-Winged	Buteo platypterus	Accipitridae	
	Hawk, Common Night-	Chordeiles minor	Caprimulgidae	
	Hawk, Cooper's	Accipiter cooperi	Accipitridae	
	Hawk, Red-Shouldered	Buteo lineatus	Accipitridae	
	Hawk, Red-Tailed	Buteo jamaicensis	Accipitridae	
	Hawk, Sharp-Shinned	Accipiter striatus	Accipitridae	
	Hawk, Swainson's	Buteo swainsoni	Accipitridae	
	Hawk, White-Tailed	Buteo albicaudatus	Accipitridae	

Birds	Common Name	Genus Species	Family	Notes
	Heron, Black-Crowned Night-	Nycticorax nycticorax	Ardeidae	
	Heron, Great Blue	Ardea herodias	Ardeidae	
	Heron, Green	Butorides virenscens	Ardeidae	
	Heron, Green-Backed	Butorides striatus	Ardeidae	
	Heron, Little Blue	Egretta caerulea	Ardeidae	
	Heron, Tricolored	Egretta tricolor	Ardeidae	
	Heron, Yellow-Crowned Night-	Nyctanassa violacea	Ardeidae	
	Hummingbird, Black-Chinned	Archilochus alexandri	Trochilidae	
	Hummingbird, Ruby-Throated	Archilochus colubris	Trochilidae	
	Hummingbird, Rufous	Selasphorus rufus	Trochilidae	
	lbis, White	Eudocimus albus	Threskiornithidae	
	lbis, White-Faced	Plegadis chihi	Threskiornithidae	
	Jay, Blue	Cynocitta cristata	Corvidae	
	Junco, Dark-Eyed	Junco hyemalis	Emberizidae	
	Kestrel, American	Falco spaverius	Falconidae	
	Killdeer	Charadrius vociferus	Charadriiae	
	Kingbird, Eastern	Tryannus tryannus	Tyrannidae	
	Kingfisher, Belted	Ceryle alcyon	Alcedinidae	
	Kinglet, Golden-Crowned	Regulus satrapa	Regulidae	
	Kinglet, Ruby-Crowned	Regulus calendula	Regulidae	
	Kite, American Swallow-Tailed	Elanoides forficatus	Accipitridae	
	Kite, Black-Shouldered	Elanus axillaris	Accipitridae	
	Kite, Mississippi	Ictinia mississippiensis	Accipitridae	
	Kite, White-Tailed	Elanus leucurus	Accipitridae	
	Loon, Common	Gavia immer	Gaviidae	
	Mallard	Anas platyrhynchos	Anatidae	
	Martin, Purple	Progne subis	Hirundinidae	
	Meadowlark, Eastern	Sturnella magna	Icteridae	
	Merganser, Hooded	Lophodytes cucullatus	Anatidae	
	Merlin	Falco columbarius	Falconidae	
	Mockingbird, Northern	Mimus polyglottos	Mimidae	
	Moorhen, Common	Gallinula chloropus	Rallidae	
	Nuthatch, Red-Breasted	Sitta canadensis	Sittidae	
	Oriole, Baltimore / Northern	Icterus galbula	Icteridae	
	Oriole, Orchard	Icterus spurius	Icteridae	
	Osprey	Pandion haliaetus	Accipitridae	
	Ovenbird	Seiurus aurocapillus	Parulidae	
	Owl, Barred	Strix varia	Strigidae	
	Owl, Common Barn	Tyto alba	Tytonidae	
	Owl, Eastern Screech-	Otus asio	Strigidae	
	Owl, Great Horned	Bubo virginianus	Strigidae	
	Parula, Northern	Parula americana	Parulidae	
	Pelican, American White	Pelecanus erythrorhynchos	Pelecanidae	
	Pelican, Brown	Pelecanus occidentalis	Pelecanidae	
	Pewee, Eastern Wood- / Eastern	Contopus virens	Tyrannidae	

Birds	Common Name	Genus Species	Family	Notes
	Phoebe, Eastern	Sayornis phoebe	Tyrannidae	
	Pintail, Northern	Anas acuta	Anatidae	
	Pipit, American	Anthus rubescens	Motacillidae	
	Pipit, Sprague's	Anthus spragueii	Motacillidae	
	Pipit, Water	Anthus spinoletta	Motacillidae	
	Rail, Virginia	Rallus limicola	Rallidae	
	Redstart, American	Setophaga ruticilla	Parulidae	
	Robin, American	Turdus migratorius	Turdidae	
	Sandpiper, Least	Calidris minutilla	Scolopacidae	
	Sandpiper, Solitary	Tringa solitaria	Scolopacidae	
	Sandpiper, Spotted	Actitus macularia	Scolopacidae	
	Sandpiper, Western	Calidris mauri	Scolopacidae	
	Sapsucker, Yellow-Bellied	Sphyrapicus varius	Picidae	
	Scaup, Lesser	Aythya affinis	Anatidae	
	Shrike, Loggerhead	Lanius ludovicianus	Laniidae	
	Siskin, Pine	Carduelis pinus	Fringillidae	
	Snipe, Common	Gallinago gallinago	Scolopacidae	
	Snowy Egret	Egretta thula	Ardeidae	
	Sora	Porzana carolina	Rallidae	
	Sparrow, Chipping	Spizella passerina	Emberizidae	
	Sparrow, Field	Spizella pusilla	Emberizidae	
	Sparrow, Fox	Passerella iliaca	Emberizidae	
	Sparrow, Grasshopper	Ammodramus savannarum	Emberizidae	
	Sparrow, Harris's	Zonotrichia querula	Emberizidae	
	Sparrow, House	Passer domesticus	Passeridae	
	Sparrow, LeConte's	Ammodramus leconteii	Emberizidae	
	Sparrow, Lincoln's	Melospiza lincolnii	Emberizidae	
	Sparrow, Savannah	Passerculus sandwichensis	Emberizidae	
	Sparrow, Song	Melospiza melodia	Emberizidae	
	Sparrow, Swamp	Melospiza georgiana	Emberizidae	
	Sparrow, Vesper	Pooecetes gramineus	Emberizidae	
	Sparrow, White-Crowned	Zonotrichia leucophrys	Emberizidae	
	Sparrow, White-Throated	Zonotrichia albicollis	Emberizidae	
	Spoonbill, Roseate	Ajaia ajaja	Threskiornithidae	
	Starling, European	Sturnus vulgaris	Sturnidae	
	Stilt, Black-Necked	Himantropus mexicanus	Recurvirostridae	
	Stork, Wood	Mycteria americana	Ciconiidae	
	Swallow, Bank	Riparia riparia	Hirundinidae	
	Swallow, Barn	Hirundo rustica	Hirundinidae	
	Swallow, Cliff	Petrochelidon pyrrhonota	Hirundinidae	
	Swallow, Northern Rough-Winged	Stelgidopteryx serripennis	Hirundinidae	
	Swallow, Tree	Tachycineta bicolor	Hirundinidae	
	Swift, Chimney	Chaetura pelagica	Apodidae	
	Tanager, Scarlet	Piranga olivacea	Thraupidae	
	Tanager, Summer	Piranga rubra	Thraupidae	

Birds	Common Name	Genus Species	Family	Notes
	Teal, Blue-Winged	Anas discors	Anatidae	
	Teal, Cinnamon	Anas cyanoptera	Anatidae	
	Teal, Green-Winged	Anas crecca	Anatidae	
	Tern,	Sterna foresteri	Laridae	
	Tern, Caspian	Sterna caspia	Laridae	
	Tern, Least	Sterna antillarum	Laridae	
	Tern, Royal	Sterna maxima	Laridae	
	Thrasher, Brown	Toxostoma rufum	Mimidae	
	Thrush, Hermit	Catharus guttatus	Turdidae	
	Thrush, Louisiana Water-	Seiurus motacilla	Parulidae	
	Thrush, Northern Water-	Seiurus noveboracensis	Parulidae	
	Thrush, Swainson's	Catharus ustulatus	Turdidae	
	Thrush, Wood	Hylocichla mustelina	Turdidae	
	Titmouse, Tufted	Baeolophus griseus	Paridae	
	Towhee, Eastern	Pipilo erythrophthalmus	Emberizidae	
	Turkey, Eastern Wild	Meleagis gallopavo silvertris	Phasianidae	
	Veery	Catharus fuscescens	Turdidae	
	Vireo, Blue-Headed / Solitary vireo	Vireo solitarius	Vireonidae	
	Vireo, Red-Eyed	Vireo olivaceus	Vireonidae	
	Vireo, Warbling	Vireo gilvus	Vireonidae	
	Vireo, White-Eyed	Vireo griseus	Vireonidae	
	Vireo, Yellow-Throated	Vireo flavifrons	Vireonidae	
	Vulture, Black	Coragyps atratus	Cathartidae	
	Vulture, Turkey	Cathartes aura	Cathartidae	
	Warbler, Bay-Breasted	Dendroica castanea	Parulidae	
	Warbler, Black-and-White	Mniotilta varia	Parulidae	
	Warbler, Blackburnian	Dendroica fusca	Parulidae	
	Warbler, Blackpoll	Dendroica striata	Parulidae	
	Warbler, Black-Throated Gray	Dendroica nigrescens	Parulidae	
	Warbler, Black-Throated Green	Dendroica virens	Parulidae	
	Warbler, Blue-Winged	Vermivora pinus	Parulidae	
	Warbler, Canada	Wilsonia canadensis	Parulidae	
	Warbler, Cerulean	Dendroica cerulea	Parulidae	
	Warbler, Chestnut-Sided	Dendroica pensylvanica	Parulidae	
	Warbler, Golden-Winged	Vermivora chrysoptera	Parulidae	
	Warbler, Hooded	Wilsonia citrina	Parulidae	
	Warbler, Kentucky	Oporornis formosus	Parulidae	
	Warbler, Magnolia	Dendroica magnolia	Parulidae	
	Warbler, Mourning	Oporornis philadelphia	Parulidae	
	Warbler, Nashville	Vermivora ruficapilla	Parulidae	
	Warbler, Orange-Crowned	Vermivora rujicapilia Vermivora celata	Parulidae	
	Warbler, Palm	Dendroica palmarum	Parulidae Parulidae	
	Warbler, Pine	Dendroica pinus	Parulidae	
		Protonaria citrea	Parulidae	
	Warbler, Prothonotary Warbler, Swainson's	Limnothlypis swainsonii	Parulidae Parulidae	

Birds	Common Name	Genus Species	Family	Notes
	Warbler, Tennessee	Vermivora peregrina	Parulidae	
	Warbler, Wilson's	Wilsonia pusilla	Parulidae	
	Warbler, Worm-Eating	Helmitheros vermivorus	Parulidae	
	Warbler, Yellow	Dendroica petechia	Parulidae	
	Warbler, Yellow-Rumped	Dendroica coronata	Parulidae	
	Warbler, Yellow-Throated	Dendroica dominica	Parulidae	
	Waxwing, Cedar	Bombycilla cedrorum	Bombycillidae	
	Whip-Poor-Will	Caprimulgus vociferus	Caprimulgidae	
	Willet/Semipalated Snip / Semipalmated Snipe	Catoptrophorus semipalmatus	Scolopacine	
	Woodcock, American	Scolopax minor	Scolopacidae	
	Woodpecker, Downy	Picoides pubescen	Picidae	
	Woodpecker, Hairy	Picoides villosus	Picidae	
	Woodpecker, Pileated	Dryocopus pileatus	Picidae	
	Woodpecker, Red-Bellied	Melanerpes carolinus	Picidae	
	Woodpecker, Red-Headed	Melanerpes erythrocephalus	Picidae	
	Wren, Carolina	Thryothorus ludocicianus	Troglodytidae	
	Wren, House	Troglodytes aedon	Troglodytidae	
	Wren, Marsh	Cistothorus palustris	Troglodytidae	
	Wren, Sedge	Cistothorus platensis	Troglodytidae	
	Wren, Winter	Troglodytes troglodytes	Troglodytidae	
	Yellowlegs, Greater	Tringa melanoleuca	Scolopacidae	
	Yellowlegs, Lesser	Tringa flavipes	Scolopacidae	
	Yellowthroat, Common	Geothlypis trichas	Parulidae	

Species of finfish observed in the Armand Bayou Watershed and Armand Bayou Coastal Preserve.

Source: 1) Armand Bayou Nature Center staff observations; 2) Meyers, Doug. May 1995. Relative Abundance of Finfishes in the Armand Bayou Coastal Preserve, Texas. University of Houston-Clear Lake, Masters Thesis.

Finfish	Common Name	Genus Species	Family	Notes
	Anchovy, Bay	Anchoa mitchilli	Engraulidae	
	Bass, Largemouth	Micropterus salmoides	Centrarchidae	
	Bass, Yellow	Morone mississippiensis	Centrarchidae	
	Bluegill / Bluegill Sunfish	Lepomis macrochirus	Centrarchidae	
	Bowfin	Amia calva	Amiidae	
	Buffalo, Smallmouth	Ictiobus bubalus	Catastomidae	
	Bullhead, Black	Ictalurus melas	lctaluridae	
	Bullhead, Yellow	Ictalurus natalia	lctaluridae	
	Carp, Common	Cyprinus carpio	Cyprinidae	
	Carp, Grass	Ctenopharyngodon idella	Cyprinidae	Non-native, invasive
	Carpsucker, River	Carpiodes carpio	Catastomidae	
	Catfish, Blue	Ictalurus furcatus	lctaluridae	
	Catfish, Channel	Ictalurus punctatus	lctaluridae	
	Catfish, Flathead	Pylodictis olivaris	lctaluridae	
	Catfish, Gafftopsail	Bagre marinus	Ariidae	
	Catfish, Sea	Arius felis	Ariidae	

Finfish	Common Name	Genus Species	Family	Notes
	Chubsucker, Creek	Erimyzon oblongus	Catastomidae	
	Crappie, Black	Pomoxis nigromaculatus	Centrarchidae	
	Crappie, White	Pomoxis annularis	Centrarchidae	
	Croaker, Atlantic	Micropogonias undulatus	Sciaenidae	
	Drum, Black	Pogonias cromis	Sciaenidae	
	Drum, Freshwater	Aplodinotus grunniens	Sciaenidae	
	Drum, Red	Sciaenops ocellatus	Sciaenidae	
	Flounder, Southern	Paralichthys lethostigma	Bothidae	
	Gar, Alligator	Lepisosteus spatula	Lepisosteidae	
	Gar, Longnose	Lepisosteus osseus	Lepisosteidae	
	Gar, Shortnosed	Lepisosteus platostomus	Lepisosteidae	
	Gar, Spotted	Lepisosteus oculatus	Lepisosteidae	
	Goby, Clown	Microgobius gulosus	Gobiidae	
	Goby, Naked	Gobiosoma bosc	Gobiidae	
	Goby, Violet	Gobioides broussonetti	Gobiidae	
	Hogchoker	Trinectes maculatus	Soleidae	
	Killifish, Bayou	Fundulus pulverous	Cyprinodontidae	
	Killifish, Diamond	Adinia xenica	Fundulidae	
	Killifish, Gulf	Fundulus grandis	Cyprinodontidae	
	Killifish, Rainwater	Lucania parva	Cyprinodontidae	
	Ladyfish	Elops saurus	Elopidae	
	Leatherjack	Oligoplites saurus	Carangidae	
	Menhaden, Gulf	Brevoortia patronus	Clupeidae	
	Minnow, Sheepshead	Cyprinodon variegatus	Cyprinodontidae	
	Molly, Sailfin	Poecilia latipinna	Poeciliidae	
	Mosquitofish	Gambusia affinis	Poecilidae	
	Mullet, Striped	Mugil cephalus	Mugilidae	
	Mullet, White	Mugil curema	Mugilidae	
	Pinfish	Lagodon rhomboides	Sparidae	
	Pipefish, Gulf	Syngnathus scovelli	Synganthidae	
	Puffer, Southern	Sphoeroides nephelus	Tetraodontidae	
	Redhorse, Blacktail	Moxostoma poecilurum	Catastomidae	
	Runner, Blue	Caranx crysos	Carangidae	
	Searobin, Bighead	Prionotus tribulus	Triglidae	
	Seatrout, Sand	Cynoscion arenarius	Sciaenidae	
	Seatrout, Spotted / Speckled	Cynoscion nebulosus	Sciaenidae	
	Shad, Gizzard	Dorosoma cepedianum	Clupeidae	
	Shad, Threadfin	Dorosoma petenense	Clupeidae	
	Sheepshead	Archosargus probactocephalus	Sparidae	
	Shiner, Golden	Notemigonus crysoleucas	Cyprinidae	
	Silversides, Inland	Menidia beryllina	Atherinidae	
	Silversides, Tidewater	Menidia peninsulae	Atherinidae	
	Sole, Lined	Achirus lineatus	Achiridae	
	Spot	Leiostomus xanthurus	Sciaenidae	
	Sunfish, Dollar	Lepomis marginatus	Centrarchidae	

Finfish	Common Name	Genus Species	Family	Notes
	Sunfish, Green	Lepomis cyanellus	Centrarchidae	
	Sunfish, Longear	Lepomis megalotis	Centrarchidae	
	Sunfish, Orangespotted	Lepomis humilis	Centrarchidae	
	Sunfish, Redear	Lepomis microlophus	Centrarchidae	
	Tonguefish, Blackcheek	Symphurus plagiusa	Cynoglossidae	
	Warmouth	Lepomis gulosus	Centrarchidae	
	Whiff, Bay	Citharichthys spilopterus	Bothidae	

Species of herptofauna observed in the Armand Bayou Watershed and Armand Bayou Coastal Preserve. Source: Armand Bayou Nature Center staff observations.

na			
Alligator, American	Alligator mississippiensis	Crocodylidae	
Amphiuma, Three-toed	Amphiuma tridactylum	Amphiumidae	
Anole, Green	Anolis carolinensis	Iguanidae	
Coachwhip, Eastern	Masticophis flagellum	Colubridae	
Cooter, Texas	Pseudemys texana	Emydidae	
Copperhead, Southern	Agkistrodon contortix	Viperidae	
Cottonmouth, Western	Agkistrodon piscivorus	Viperidae	
Frog, Blanchard's Cricket	Acris crepitans creptians	Hylidae	
Frog, Bull-	Rana catesbeiana	Ranidae	
Frog, Cope's Gray Tree-	Hyla chrysoscelis	Hylidae	
Frog, Cricket	Acris crepitans	Hylidae	
Frog, Gray Tree-	Hyla versicolor	Hylidae	
Frog, Green Tree-	Hyla cinerea	Hylidae	
Frog, Leopard	Rana sphenocephala	Ranidae	
Frog, Sheep	Hypopachus variolosus	Microhylidae	
Frog, Squirrel Tree-	Hyla squirella	Hylidae	
Frog, Upland Chorus	Pseudacris triseriata feriarum	Hylidae	
Gekko, Mediterranean	Hemidactylus turcicus	Gekkonidae	Non-native
Lizard, Texas Horned	Phrynosoma cornutum	lguanidae	Extirpated from watershed; fed C2 / threatene Texas
Lizard, Western Slender Glass	Ophisaurus attenuatus attenuatus	Anguidae	
Peeper, Northern Spring	Pseudacris crucifer crucifer	Hylidae	
Racer, Eastern Yellow-Bellied	Coluber constrictor	Colubridae	
Salamander, Smallmouth	Ambystoma texanum	Ambystomatidae	
Siren, Western Lesser	Siren intermedia nettingi	Sirenidae	
Skink, Broadhead	Eumeces laticeps	Scincidae	
Skink, Five-Lined	Eumeces fasciatus	Scincidae	
Skink, Ground	Scincella lateras	Scincidae	
Slider, Red-eared	Chysemys scripta elegans	Emydidae	
Snake, Blotched Water	Nerodia erythrogaster transversa	Colubridae	
Snake, Broad-banded Water	Nerodia fasciata confluens	Colubridae	
Snake, Diamondback Water	Nerodia rhombifer rhombifer	Colubridae	
Snake, Eastern Hognose	Heterdon platyrhinos	Colubridae	

Herptofauna	Common Name	Genus Species	Family	Notes
	Snake, Flathead	Tantilla gracilis	Colubridae	
	Snake, Graham's Crayfish	Regina grahamii	Colubridae	
	Snake, Great Plains Rat	Elaphe guttata emoryi	Colubridae	
	Snake, Marsh Brown	Storeria dekayi limnetes	Colubridae	
	Snake, Prairie King-	Lampropeltis calligaster	Colubridae	
	Snake, Rough Earth	Virginia striatula	Colubridae	
	Snake, Rough Green	Ophyodrys aestivus	Colubridae	
	Snake, Speckled King-	Lampropeltis getulus	Colubridae	
	Snake, Texas Brown	Storeria dekayi texana	Colubridae	
	Snake, Texas Coral	Micrurus fulvius	Elapidae	
	Snake, Texas Rat	Elaphe obsoleta	Colubridae	
	Snake, Western Mud	Farancia abacura reinwardtii	Colubridae	
	Snake, Western Pygmy Rattle-	Sistrurus miliarus	Viperidae	
	Snake, Western Ribbon	Thamnophis proximus proximus	Colubridae	
	Snake, Yellowbelly Water	Nerodia erythrogaster favigaster	Colubridae	
	Softshell, Pallid Spiny	Trionyx spiniferus pallidus	Trionychidae	
	Toad, Eastern Narrow-Mouth	Gastrophryne carolinensis	Microhylidae	
	Toad, Gulf Coast	Bufo valliceps vaiilcpes	Bufonidae	
	Turtle, Alligator Snapping	Macroclemys temminckii	Chelydridae	
	Turtle, Common Musk	Sternotherus odoratus	Kinosternidae	
	Turtle, Common Snapping	Chelydra serpentina serpentina	Chelydridae	
	Turtle, Mississippi Mud	Kinosternon subrubrum hippocrepis	Kinosternidae	
	Turtle, Ornate Box	Terrapene ornata ornata	Emydidae	
	Turtle, Three-Toed Box	Terrapene carolina triunguis	Emydidae	
	Turtle, Western Chicken	Deirochelys reticularia miaria	Emydidae	
	Waterdog, Gulf Coast	Necturus beyeri	Proteidae	

Species of mammals with known ranges in the Armand Bayou Watershed and Armand Bayou Coastal Preserve.

Source: Davis, William B. and David J. Schmidly. 1994. The Mammals of Texas. Texas Parks & Wildlife Press, Austin, Texas.

Mammals	Common Name	Genus Species	Family	Notes
	Armadillo, Nine Banded	Dasypus novemcinctus	Dasypodidae	
	Bat, Big Brown	Eptesicus fuscus	Phyllostomidae	
	Bat, Big Free-Tailed	Nyctinomops macrotis	Molossidae	
	Bat, Brazilian Free-tailed	Tadarida brasiliensis	Molossidae	
	Bat, Evening	Nycticeius humeralis	Vespertilionidae	
	Bat, Hoary	Lasiurus cinereus	Vespertilionidae	
	Bat, Northern Yellow	Lasiurus intermedius	Vespertilionidae	
	Bat, Seminole	Lasiurus seminolus	Vespertilionidae	
	Bat, Silver-Haired	Lasionycteris noctivagans	Vespertilionidae	
	Bear, Black	Ursus americanus	Ursidae	Endangered in Texas; proposed to be listed in federal register as Threatened. — Now extinct in Texas except for remnant popula- tions in the Trans Pecos

Mammals	Common Name	Genus Species	Family	Notes
	Beaver, American	Castor Canadensis	Castoridae	May be extirpated from watershed
	Bison	Bos bison	Bovidae	Now extinct in the wild in Texas
	Bobcat	Lynx rufus	Felidae	
	Cattle (wild)	Bos taurus	Bovidae	Non-native; (had) escaped from introduced populations
	Cougar / Mountain Lion / Puma	Felis concolor	Felidae	Now gone from much of the range except south Texas and the Trans Pecos
	Coyote	Canis latrans	Canidae	
	Deer Mouse	Peromyscus maniculatus	Muridae	
	Deer, White-Tailed	Odocoileus virginianus	Cervinae	
	Fox, Red	Vulpes fulva	Canidae	Non-native; Introduced in eastern and central parts of Texas
	Gopher, Baird's Pocket	Geomys breviceps	Geomyidae	
	Hog, Feral / Pig	Sus scrofa	Suidae	Non-native; escaped from introduced populations; invasive
	Horse, (Wild)	Equus caballus	Equidae	Non-native; escaped from introduced populations; extirpated from the watershed
	Jackrabbit, Black-Tailed	Lepus californicus	Leporidae	May be extirpated from watershed
	Jaguar	Panthera onca	Felidae	Now extinct in Texas
	Mink	Mustela vison	Mustelidae	
	Mole, Eastern	Scalopus aquaticus	Talpidae	
	Mouse, Eastern Harvest	Reithrodontomys humulis	Muridae	
	Mouse, Fulous Harvest	Reithrodontomys fulvescens	Muridae	
	Mouse, Hispid Pocket	Chaetodipus hispidus	Heteromyidae	
	Mouse, House	Mus musculus	Muridae	Non-native
	Mouse, Northern Pymgy	Baiomys taylori	Muridae	
	Mouse, White-Footed	Peromyscus leucopus	Cricetidae	
	Muskrat, Common	Ondatra zibethicus	Muridae	
	Myotis, Southeastern	Myotis austroriparius	Vespertilionidae	Threatened; listed in federal register as Category 2 species
	Nutria / Coypu	Myocaster coypus	Myocastoridae	Non-native, invasive
	Ocelot	Felis pardalis	Felidae	Extirpated from watershed
	Opossum	Didelphis marsupialis	Didelphidae	
	Opossum, Virginia	Didelphis virginiana	Didelphidae	
	Otter, River	Lutra canadensis	Mustelidae	

Mammals	Common Name	Genus Species	Family	Notes
	Pipistrelle, Eastern	Pipistrellus subflavus	Vespertilionidae	
	Rabbit, Eastern Cottontail	Sylvilagus floridanus	Leporidae	
	Rabbit, Swamp	Sylvilagus aquaticus	Leporidae	
	Raccoon	Procyon lotor	Procyonidae	
	Rat, Hispid Cotton	Sigmodon hispidus	Cricetidae	
	Rat, Marsh Rice	Oryzomys palustris	Muridae	
	Rat, Norway / Brown	Rattus norvegicus	Muridae	
	Shrew, Least	Cryptotis parva	Soricidae	
	Shrew, Southern Short-Tailed	Blarina brevicauda	Soricidae	
	Skunk, Eastern Spotted	Spilogale putorius	Mustelidae	
	Skunk, Striped	Mephitis mehitis	Mustelidae	
	Squirrel, Eastern Flying	Glaucomys volans	Anomaluridae	
	Squirrel, Eastern Fox	Sciurus niger	Sciuridae	
	Squirrel, Eastern Gray	Sciurus carolinensis	Sciuridae	
	Squirrel, Thirteen-Lined Ground	Didelphidae	Sciuridae	May be extirpated from watershed
	Weasel, Long-Tailed	Mustela frenata	Mustelidae	May be extirpated from watershed
	Wolf, Gray	Canis lupus	Canidae	Now extinct in Texas
	Wolf, Red	Canis rufus	Canidae	Endangered; now extinct in Texas
	Woodrat, Eastern	Neotoma floridana	Murida	

Species of plants observed in the Armand Bayou Watershed and Armand Bayou Coastal Preserve.

Source: 1) Armand Bayou Nature Center (ABNC) staff observations; 2) Brown, Larry E. January 2001. A Plant Checklist of a Harris County Flood Control Detention Basin. 3) Oliver, Mary E. Prairie and forest vegetation of the Armand Bayou Nature Center, Harris County, Texas. University of Houston-Clear Lake, Masters Thesis

Plants	Common Name	Genus Species	Family	Notes
	Agalinis, Prairie/Rough	Agalinis heterophylla	Scrophulariaceae	ABNC observation
	Agalinis, Rough	Agalinis fasiculata	Scrophulariaceae	ABNC observation
	Aloe, False	Manfreda virginica	Amaryllidaceae	Brown (2001)
	Amaranth, Water	Amaranthus rudis	Amaranthaceae	Brown (2001)
	Antelope Horn / Green Milkweed	Asclepias viridis	Asclepiadaceae	Brown (2001)
	Arrowhead	Sagittaria papillosa	Alismataceae	Brown (2001)
	Arrowhead	Sagittaria platyphylla	Alismataceae	Brown (2001)
	Arrowhead / Bulltongue	Sagittaria lancifolia	Alismataceae	ABNC observation
	Arrowroot, Grassy / Duck Potato	Sagittaria graminea	Alismataceae	ABNC observation
	Arrowwood	Virbunum dentatum	Caprifoliaceae	ABNC observation
	Ash, Green	Fraxinus pennsylvanica	Oleaceae	ABNC observation
	Ash, White	Fraxinus americana	Oleaceae	ABNC observation
	Aster, Bushy	Aster dumosus	Asteraceae	ABNC observation
	Aster, Calico/White Woodland	Aster lateriflorus	Asteraceae	ABNC observation
	Aster, Low	Helastrum hemisphericum	Asteraceae	ABNC observation
	Aster, Soft Golden-	Chrysopsis pilosa	Asteraceae	Brown (2001)
	Aster, White Prairie	Aster ericoides	Asteraceae	Brown (2001)
	Barley, Little	Hordeum pusillum	Poaceae	Brown (2001)

Plants	Common Name	Genus Species	Family	Notes
	Basket Flower	Centauria americana	Asteraceae	ABNC observation
	Basswood	Tilia caroliniana	Tiliaceae	ABNC observation
	Beakrush	Rhynchospora harveyi	Cyperaceae	Brown (2001)
	Beakrush, Anglestem	Rhynchospora caduca	Cyperaceae	ABNC observation
	Beakrush, Globe	Rhynchospora globularis	Cyperaceae	ABNC observation
	Beakrush, Horned	Rhynchospora corniculata	Cyperaceae	ABNC observation
	Bean, Coffee	Sesbania exaltata	Fabaceae	Brown (2001)
	Bean, Coral	Eythrina herbacea	Fabaceae	ABNC observation
	Bean, Trailing Wild-	Strophostyles helvula	Fabaceae	Brown (2001)
	Beauty-Berry, American	Callicarpa americana	Verbenaceae	ABNC observation
	Bedstraw	Galium aparine	Roseaceae	Brown (2001)
	Bedstraw, Bluntleaf	Galium obtusum	Roseaceae	Brown (2001)
	Bedstraw, Marsh/Dye	Galium tinctorium	Rubiaceae	ABNC observation
	Bedstraw, Southwestern	Galium virgatum	Roseaceae	Brown (2001)
	Beebalm, Lemon	Monarda citriodora	Lamiacieae	ABNC observation
	Bentgrass, Winter	Agrostis hyemalis	Poaceae	Brown (2001)
	Berry, Black-	Rubus argutus	Roseaceae	Brown (2001)
	Berry, Farkle-	Vaccinium arboreum	Ericaceae	ABNC observation
	Berry, Louisiana Dew-	Rubus louisianus	Rosaceae	ABNC observation
	Berry, Southern Dew-	Rubus trivialis	Rosaceae	ABNC observation
	Birch, River	Betula nigra	Betulaceae	ABNC observation
	Black Medic	Medicago lupulina	Fabaceae	Brown (2001); non-native
	Black-Eyed Susan	Rudbeckia hirta	Asteraceae	ABNC observation
	Bladderpod	Sesbania vesicaria	Fabaceae	Brown (2001)
	Blanketflower, Lanceleaf	Gaillardia aestivalis	Asteraceae	Brown (2001)
	Blazing Star / (Kansas) Gayfeather	Liatris pycnostachya	Asteraceae	ABNC observation
	Blazing Star, Slender / Sharp Gayfeather	Liatris acidota	Asteraceae	ABNC observation
	Blue Star	Amsonia tabernaemontana	Apocynaceae	Brown (2001)
	Bluehearts	Buchnera americana	Scrophulariaceae	Brown (2001)
	Blue-Star	Amsonia glaberrima	Apcynaceae	ABNC observation
	Bluestem, Angleton	Dichanthium aristatum	Poaceae	Brown (2001); Non-native
	Bluestem, Awnless/ Awnless Beardgrass	Bothriochloa exaristata	Poaceae	ABNC observation
	Bluestem, Big	Andropogon gerardii	Poaceae	ABNC observation
	Bluestem, Broomsedge	Andropogon virginicus	Poaceae	ABNC observation
	Bluestem, Bushy	Andropogon glomeratus	Poaceae	ABNC observation
	Bluestem, King Ranch	Bothriochloa ischaemum var. songarica	Poaceae	Brown (2001); Non- native
	Bluestem, Kleberg	Dichanthium annulatum	Poaceae	Brown (2001); Non-native
	Bluestem, Little	Schizachyrium scoparium	Poaceae	ABNC observation
	Bluestem, Silver	Bothriochloa laguroides	Poaceae	Brown (2001)
	Bluets	Hedyotis nigricans	Rubiaceae	ABNC observation
	Boltonia, White	Boltonia asteroides	Asteraceae	ABNC observation
	Briar, Sensitive	Schrankia hystricina	Fabaceae	ABNC observation; Syn. Mimosa quadrivalvis var. hystricina

Plants	Common Name	Genus Species	Family	Notes
	Brome, Rye	Bromus secalinus	Poaceae	Brown (2001)
	Buckthorn, Carolina	Rhamnus caroliniana	Rhamnaceae	ABNC observation
	Bulrush, California	Scirpus californicus	Cyperaceae	ABNC observation
	Bundleflower	Desmanthus virgatus	Fabaceae	Brown (2001)
	Bundleflower, Upright	Desmanthus illinoensis	Fabaceae	Brown (2001)
	Bur, Grass	Cenchrus spinifex	Poaceae	Brown (2001)
	Buttercup, Carolina	Ranunculus carolinianus	Ranunculaceae	ABNC observation
	Butterweed	Senecio tampicanus	Asteraceae	Brown (2001)
	Button-Bush	Cephalanthus occidentalis	Rosaceae	ABNC observation
	Cat's Ear	Hypochaeris microcephala	Asteraceae	Brown (2001); Non-native
	Cattail	Typha domingensis	Typhaceae	Brown (2001)
	Cattail	Typha latifolia	Typhaceae	Brown (2001)
	Cedar, (Eastern) Red	Juniperus virginiana	Cupressaceae	ABNC observation
	Celery, Wild	Apium leptophyllum	Apiaceae	Non-native
	Centaury, Branched	Centaurium pulchellum	Gentianaceae	Brown (2001)
	Cherry, False Jerusalem	Solanum capsicastrum	Solanaceae	ABNC observation
	Cherry, Ground-	Physalis cinerascens	Solanaceae	Brown (2001)
	Chervil	Chaerophyllum tainturieri	Apiaceae	Brown (2001)
	Clover, Bur	Medicago polymorpha	Fabaceae	Brown (2001); non-native
	Clover, Crimson	Trifolium incarnatum	Fabaceae	Brown (2001); Non-nativ
	Clover, Littleleaf Tick-	Desmodium ciliare	Fabaceae	Brown (2001)
	Clover, Persian	Trifolium resupinatum	Fabaceae	Brown (2001); Non-nativ
	Clover, Red	Trifolium pratense	Fabaceae	Brown (2001); Non-nativ
	Clover, White	Trifolium repens	Fabaceae	Brown (2001); Non-nativ
	Clover, White Prairie	$Dalea\ candida$	Fabaceae	Brown (2001)
	Clover, White Sweet	Melilotus alba	Fabaceae	Brown (2001); non-native
	`Clover, Yellow Sweet	Melilotus indicus	Fabaceae	Brown (2001); non-native
	Coneflower, Shiny	Rudbeckia nitida	Asteraceae	ABNC observation
	Coneflower, Shiny Leaf	Rudbeckia texana	Asteraceae	Brown (2001)
	Copperleaf, Slender	Acalypha gracilens	Euphorbiaceae	ABNC observation
	Cordgrass, Gulf / Sacahuista	Spartina spartinae	Poaceae	ABNC observation
	Cordgrass, Marshhay	Spartina patens	Poaceae	ABNC observation
	Cordgrass, Prairie	Spartina pectinata	Poaceae	ABNC observation
	Cordgrass, Smooth	Spartina alterniflora	Poaceae	ABNC observation
	Corn Salad	Valerianella woodsiana	Valerianaceae	Brown (2001)
	Cottonwood	Populus deltoides	Salicaceae	Brown (2001)
	Creeper, Trumpet	Campsis radicans	Bignoniaceae	ABNC observation
	Creeper, Virginia	Parthenocissus quinquefolia	Vitaceae	ABNC observation
	Croton, False-	Caperonia palustris	Euphorbiaceae	Brown (2001)
	Croton, One-Seeded	Croton monanthogynus	Euphorbiaceae	Brown (2001)
	Crowfoot, Common	Ranunculus sardous	Ranunculaceae	Brown (2001); non-native
	Cypress, Bald	Taxodium distichum	Taxodiaceae	ABNC observation
	Daisy, Sea-Ox-Eye	Borrichia frutescens	Asteraceae	ABNC observation
	Daisy, Smallhead Doll's-	Boltonia diffusa	Asteraceae	Brown (2001)

Plants	Common Name	Genus Species	Family	Notes
	Daisy, Stagger	Calyptocarpus vialis	Asteraceae	Brown (2001)
	Dandelion, Dwarf	Krigia cespitosa	Asteraceae	Brown (2001)
	Dandelion, False	Pyrrhopappus pauciflorus	Asteraceae	Brown (2001): Syn. Pyrrhopappus multicaulis
	Dandelion, False	Pyrrhopappus carolinianus	Asteraceae	ABNC observation
	Dayflower, Erect	Commelina erecta	Commelinaceae	ABNC observation
	Dichanthelium, Scribner's	Dichanthelium oligosanthes	Poaceae	ABNC observation
	Dichanthelium, Variable	Dichanthelium sp. (broadleaf)	Poaceae	ABNC observation
	Dichanthelium, Variable	Dichanthelium commutatum	Poaceae	ABNC observation
	Dichanthelium, Wooly	Dichanthelium acuminatum	Poaceae	ABNC observation
	Dock, Curly-Leaf	Rumex crispus	Polygonaceae	ABNC observation; non- native
	Dock, Fiddle	Rumex pulcher	Polygonaceae	Brown (2001); Non-native
	Dock, Mexican	Rumex chrysocarpus	Polygonaceae	Brown (2001)
	Dodder, Showy	Cuscuta indecora	Cuscutaceae	ABNC observation
	Dogbane, Climbing	Trachelospermum difforme	Apocynaceae	Brown (2001)
	Dogshade, Finger	Cynoscidium digitatum	Apiaceae	Brown (2001)
	Dogwood, Rough-Leaved	Cornus drummondii	Corneaceae	Brown (2001)
	Dropseed, Hidden	Sporobulus compositus	Poaceae	Brown (2001)
	Dropseed, Tall	Sporobolus asper	Poaceae	ABNC observation
	Duckweed	Lemna polyrhiza	Lemnaceae	ABNC observation
	Elderberry	Sambucus canadensis	Caprifoliaceae	Brown (2001)
	Elephant Ear	Colocasia esculenta	Araceae	ABNC observation; non- native; invasive
	Elm, American	Ulmus americana	Ulmaceae	ABNC observation
	Elm, Cedar	Ulmus crassifolia	Ulmaceae	ABNC observation
	Elm, Winged	Ulmus alata	Ulmaceae	ABNC observation
	Eryngo, Hooker	Eryngium hookeri	Apiaceae	ABNC observation
	Eupatorium, Mohr's	Eupatorium mohrii	Asteraceae	ABNC observation
	Evolvulus, Silky	Evolvulus sericeus	Convolvulaceae	ABNC observation
	Eyebane	Euphorbia nutans	Euphorbiaceae	Brown (2001)
	False Goldenrod / Euthamia	Euthamia leptocephala	Asteraceae	ABNC observation
	Fennel, Dog	Eupatorium capillifolium	Asteraceae	ABNC observation
	Fern, Resurrection	Pleopeltis polypodioides	Polypodiaceae	ABNC observation
	Fescue, Tall	Festuca arundinacea	Poaceae	Brown (2001); Non-native
	Feverfew	Parthenium hysterophorus	Asteraceae	Brown (2001)
	Fimbry, Hairy / Common	Fimbristylis puberula	Cyperaceae	ABNC observation
	Flatsedge, Buttonbush	Cyperus cephalanthus	Cyperaceae	Brown (2001)
	Flatsedge, Fragrant /Large-Head	Cyperus odoratus	Cyperaceae	Brown (2001)
	Flatsedge, Green	Cyperaceae virens	Cyperaceae	ABNC observation
	Flatsedge, Pond	Cyperus ochraceus	Cyperaceae	Brown (2001); non-native
	Flatsedge, Sheadhead	Cyperus haspan	Cyperaceae	Brown (2001)
	Flatsedge, Sticky	Cyperus elegans	Cyperaceae	Brown (2001)
	Flatsedge, Tall	Cyperus eragrostis	Cyperaceae	Brown (2001); non-native

Plants	Common Name	Genus Species	Family	Notes
	Flatsedge, Taperleaf	Cyperus acuminatus	Cyperaceae	Brown (2001)
	Flax	Limun berlandieri	Linaceae	Brown (2001)
	Flax, Sucker	Linum medium	Linaceae	ABNC observation
	Fleabane, Philadelphia	Erigeron philadelphicus	Asteraceae	ABNC observation
	Fringe Tree	Chionanthus virginicus	Oleaceae	ABNC observation
	Frogfruit	Phyla lanceolata	Verbenaceae	Brown (2001)
	Frogfruit	Phyla nodiflora	Verbenaceae	Brown (2001)
	Garlic, False / False Onion	Nothoscordum bivalve	Liliaceae	ABNC observation
	Gaura, Tall/Biennial	Gaura longiflora	Onagraceae	ABNC observation
	Gaura, White/Prairie	Gaura lindheimeri	Onagraceae	ABNC observation
	Geranium	Geranium carolinianum	Geraniaceae	Brown (2001)
	Germander, Coastal	Teucrium cubense	Lamiacieae	Brown (2001)
	Goldenrod	Solidago altissima	Asteraceae	ABNC observation
	Goldenrod, Common	Solidago candensis	Asteraceae	ABNC observation
	Goldenrod, False / Texas Goldentop	Euthamia gymnospermoides	Asteraceae	Syn. Euthamia pulverulenta
	Goldenrod, Seaside	Solidago sempervirens	Asteraceae	ABNC observation
	Goldenrod, Seaside	Solidago stricta	Asteraceae	ABNC observation
	Goldenrod, Twistleaf	Solidago tortifolia	Asteraceae	ABNC observation
	Goldenwave / Plains Coreopsis	Coreopsis tinctoria	Asteraceae	ABNC observation
	Grama, Sideoats	Bouteloua curtipendula	Poaceae	Brown (2001)
	Grape, Muscadine	Vitis rotundifolia	Vitaceae	ABNC observation
	Grape, Mustang	Vitis candicans	Vitaceae	ABNC observation
	Grass Love/Lace	Eragrostis capillaris	Poaceae	ABNC observation
	Grass, Annual Blue-	Poa annua	Poaceae	Brown (2001); Non-native
	Grass, Bahia-	Paspalum notatum	Poaceae	ABNC observation
	Grass, Barnyard	Echinochloa crus-pavonis var. macer	Poaceae	Brown (2001)
	Grass, Barnyard / Marsh Millet	Echinochloa walteri	Poaceae	Brown (2001)
	Grass, Bermuda	Cynodon dactylon	Poaceae	ABNC observation
	Grass, Blue-Eyed-	Sisyrinchium langloisii	Iridaceae	Brown (2001)
	Grass, Blue-Eyed-	Sisyrinchium sagittiferum	Iridaceae	Brown (2001)
	Grass, Carolina Jointtail-	Coelorachis cylindrica	Poaceae	Brown (2001)
	Grass, Carpet	Axonopus affinis	Poaceae	ABNC observation
	Grass, Dallis-	Paspalum dilatatum	Poaceae	Non-native
	Grass, Eastern Gama	Tripsacum dactyloides	Poaceae	ABNC observation
	Grass, Goose-	Eleusine indica	Poaceae	Brown (2001); Non-native
	Grass, Indian	Sorghastrum nutans	Poaceae	ABNC observation
	Grass, Johnson	Sorghum halepense	Sorghastrum	Non-native; invasive
	Grass, Jungle Rice-	Echinochloa colona	Poaceae	Brown (2001)
	Grass, Knotroot Bristle	Seteria parviflora	Poaceae	ABNC observation
	Grass, Little Blue-Eyed-	Sisyrinchium minus	Iridaceae	Brown (2001)
	Grass, Monkey	Ophiopogon japonicus	Liliaceae	Non-native
	Grass, Narrowleaf Silk-	Pityopsis graminifolia	Asteraceae	Brown (2001)
	Grass, Narrow-Leafed Blue-Eyed	Sisyrinchium angustifolium	Iridaceae	ABNC observation
	Grass, Needle Leaf Rosette	Dichanthelium aciculare	Poaceae	ABNC observation

Plants	Common Name	Genus Species	Family	Notes
	Grass, Rescue-	Bromus catharticus	Poaceae	Brown (2001); Non-native
	Grass, Rye-	Loluym perenne	Poaceae	Brown (2001); Non-native
	Grass, Silk	Heterotheca graminifolia	Asteraceae	ABNC observation
	Grass, Smut-	Sporobulus indicus	Poaceae	Brown (2001); Non-native
	Grass, Southern Crab-	Digitaria ciliaris	Poaceae	Brown (2001); Non-native
	Grass, Southern Cut-	Leersia hexandra	Poaceae	Brown (2001)
	Grass, St. Augustine	Stenotaphrum secundatum	Poaceae	Brown (2001); Non-native
	Grass, Sugarcane Plume	Saccharum giganteum	Poaceae	ABNC observation
	Grass, Switch-	Panicum virgatum	Poaceae	
	Grass, Texas Windmill	Chloris texensis	Poaceae	Listed in federal register as Category 2
	Grass, Variable Witch-	Panicum divergens	Poaceae	Brown (2001)
	Grass, Vasey	Paspalum urvillei	Poaceae	Non-native; invasive
	Grass, White-Eyed-	Sisyrinchium rosulatum	Iridaceae	Brown (2001); Non-native
	Grass, Whorled Panic	Panicum pilocomayense	Poaceae	Brown (2001)
	Grass, Widgeon	Ruppia maritima	Ruppiaceae	ABNC observation
	Grass, Windmill	Chloris canterai	Poaceae	Brown (2001)
	Greenbriar, Saw	Smilax bona-nox	Liliaceae	ABNC observation
	Hackberry, Sugar	Celtis levigata	Ulmaceae	ABNC observation
	Hawthorn, Parsley	Crataegus marshallii	Rosaceae	ABNC observation
	Heartseed	Cardiospermum halicacabum	Sapindaceae	Brown (2001); Non-native
	Hedeoma, Rough	Hedeoma hispida	Lamiacieae	Brown (2001)
	Hempvine / Climbing Hempweed	Mikania scandens	Asteraceae	ABNC observation
	Herbertia	Herbertia lahue caerulea	Iridaceae	ABNC observation
	Hercules Club / Tickle Tongue	Zanthoxylum clava-herculis	Rutaceae	ABNC observation
	Hickory, Bitternut	Carya cordiformis	Juglandaceae	Brown (2001)
	Hickory, Black	Carya texana	Juglandaceae	ABNC observation
	High Tide Bush / Iva	Iva frutescens	Asteraceae	ABNC observation
	Hogwort / Wooly Croton	Croton capitatus	Euphorbiaceae	ABNC observation
	Holly, Deciduous / Possum-Haw	Ilex decidua	Aquifoliaceae	ABNC observation
	Honeysuckle, Japanese	Lonicera japonica	Caprifoliaceae	Non-native; invasive
	Huisache	Acacia farnesiana	Fabaceae	
	Hyacinth, Water	Eichornia crassipes	Pontederiaceae	Non-native; invasive
	Hydrilla	Hydrilla verticillata	Hydrocharitaceae	Non-native; invasive
	Hyssop, Water	Bacopa monnieri	Scrophulariaceae	Brown (2001)
	Indian Paintbrush	Castilleja indivisa	Scrophulariaceae	Brown (2001)
	Indigo, Nodding Wild	Baptisia bracteata	Fabaceae	Brown (2001)
	Indigo, Yellow Wild/Erect Wild	Baptisia sphaerocarpa	Fabaceae	ABNC observation
	Ivy, Poison	Toxicodendron radicans	Anacardiaceae	ABNC observation; Syn. Rhus toxicodendron; Irritant
	Jessamine, Carolina	Gelsemium sempervirens	Loganiaceae	ABNC observation
	Larkspur	Delphinium carolinianum	Ranunculaceae	Brown (2001)
	Laurel, Carolina Cherry	Prunus caroliniana	Rosaceae	ABNC observation
	Lead Plant	Amorph fruticosa	Fabaceae	ABNC observation
	Leather-Flower	Clematis crispa	Ranunculaceae	Brown (2001)

Plants	Common Name	Genus Species	Family	Notes
	Lettuce, Water	Pistia stratiotes	Araceae	Non-native; invasive
	Ligustrum, Wax-Leaf	Ligustrum licidum	Oleaceae	Brown (2001); Non- native, invasive
	Lily, Canna	Canna x generalis Bailey (pro sp.)	Cannaceae	Non-native
	Lily, Rain	Cooperia drummondii	Amaryllidaceae	Brown (2001)
	Lily, Southern Swamp-	Crinum americanum	Amaryllidaceae	ABNC observation
	Lily, Spider	Hymenocallis liriosme	Amaryllidaceae	ABNC observation
	Lizard-Tail	Saururus cernuus	Saururaceae	ABNC observation
	Lobelia, Downy	Lobelia puberula	Campanulaceae	ABNC observation
	Lobelia, Flower	Lobeia appendiculata	Campanulaceae	Brown (2001)
	Locust, Honey	Gleditsia triacanthos	Fabaceae	
	Longtom	Paspalum lividum	Poaceae	Brown (2001)
	Loosestrife, Purple	Lythrum lancelolatum	Lythraceae	ABNC observation; Syn. Lythrum alatum; Non-native, invasive
	Lovegrass, Bigtop	Eragrostis hirsuta	Poaceae	ABNC observation
	Lovegrass, Elliott	Eragrostis elliottii	Poaceae	ABNC observation
	Lovegrass, Plains	Eragrostis intermedia	Poaceae	ABNC observation
	Lovegrass, Purple	Eragrostis spectabilis	Poaceae	ABNC observation
	Madder, Field	Sherardia arvensis	Roseaceae	Brown (2001); Non-nativ
	Marsh Elder / Seacoast Sumpweed	Iva annua	Asteraceae	ABNC observation
	Meadow Beauty	Rhexia mariana	Melastomataceae	ABNC observation
	Meadow Pink	Sabatia campestris	Gentianaceae	ABNC observation
	Melochia, Anglepod	Melochia pyramidata	Sterculaceae	Brown (2001)
	Melon, Musk-	Cucumis melo	Cucurbitaceae	Brown (2001); Non- native, invasive
	Mercardonia, Whiteflower	Mecardonia acuminata	Scrophulariaceae	ABNC observation
	Mexican Hat	Ratibida columnifera	Asteraceae	Brown (2001)
	Micromeria, Texas	Micromeria brownei	Lamiacieae	Brown (2001)
	Milfoil, Water-	Myriophyllum spicatum	Haloragaceae	ABNC observation
	Milk-Pea, Downy	Galactia volubilis	Fabaceae	ABNC observation
	Milkweed, Butterfly	Asclepias tuberosa	Asclepiadaceae	ABNC observation
	Milkweed, Whorled	Asclepias verticillata	Acelepiadaceae	Brown (2001)
	Milkwort, Whorled	Polygala verticilata	Polygalaceae	ABNC observation
	Mint, Mountain	Pycnanthemum tenuifolium	Lamiacieae	Brown (2001)
	Mint, Pink	Stachys drummondii	Lamiacieae	ABNC observation
	Mist Flower	Eupatorium coelestinum	Asteraceae	ABNC observation
	Moonseed, Carolina	Cocculus carolinus	Menispemaceae	ABNC observation
	Morning Glory, Common	Ipomoea cordatotriloba	Convolvulaceae	Brown (2001)
	Morning Glory, Salt-Marsh	Ipomoea sagittata	Convolvulaceae	ABNC observation
	Muhly, Gulf	Muhlenbergia capillaris	Poaceae	ABNC observation
	Mulberry, Red	Morus rubra	Moraceae	ABNC observation
	Mulberry, White	Morus alba	Moraceae	Brown (2001); Non-nativ
	Naiad	Najas guadalupensis	Najadaceae	ABNC observation
	Needlerush, Black	Juncus roemarianus	Juncaceae	ABNC observation

Plants	Common Name	Genus Species	Family	Notes
	Neptunia, Common / Yellow Puff	Neptunia pubescens	Fabaceae	ABNC observation
	Nettle, Carolina Horse-	Solanum carolinense	Solanaceae	ABNC observation
	Nightshade, Black	Solanum ptychanthum	Solanaceae	Brown (2001)
	Nits-and-Lice	Hypericum drummondii	Hypericaceae	ABNC observation
	Noseburn	Tragia bentonicifolia	Euphorbiaceae	ABNC observation
	Nutrush	Scleria oligantha	Cyperaceae	Brown (2001)
	Nutrush, Fewflower	Scleria pauciflora	Cyperaceae	ABNC observation
	Nutrush, Fringed	Scleria ciliata	Cyperaceae	ABNC observation
	Oak, Cherrybark	Quercus falcata	Fagaceae	ABNC observation
	Oak, Live	Quercus virginiana	Fagaceae	ABNC observation
	Oak, Post	Quercus stellata	Fagaceae	ABNC observation
	Oak, Water	Quercus nigra	Fagaceae	ABNC observation
	Oak, Willow	Quercus phellos	Fagaceae	ABNC observation
	Onion, Wild	Allium canadense	Liliaceae	Brown (2001)
	Orange, Trifoliate	Citrus trifoliata	Rutaceae	ABNC observation
	Osage Orange	Maclura pomifera	Moraceae	ABNC observation
	Palmetto, Dwarf	Sabal minor	Palmae	ABNC observation
	Panicgrass, Berg's	Panicum pilcomayense	Poaceae	ABNC observation
	Panicum, Beaked	Panicum anceps	Poaceae	ABNC observation
	Panicum, Fall	Panicum dichotomiflorum	Poaceae	Brown (2001)
	Panicum, Gaping	Panicum hians	Poaceae	ABNC observation
	Panicum, Texas	Panicum texanum	Poaceae	ABNC observation
	Parkinsonia / Retama	Parkinsonia aculeata	Fabaceae	ABNC observation
	Parsley, Hedge-	Torilis arvensis	Apiaceae	Brown (2001); Non-native
	Parsley, Knotted Hedge-	Torilis nodosa	Apiaceae	Brown (2001); Non-native
	Parsley, Prairie	Polytaenia nuttalli	Apiaceae	ABNC observation
	Parsley, Sand-	Amnoselinum butleri	Apiaceae	Brown (2001)
	Parsley, Swamp	Trepocarpus aethusae	Apiaceae	ABNC observation
	Paspalum, Brownseed	Paspalum plicatulum	Poaceae	ABNC observation
	Paspalum, Florida	Paspalum floridanum	Poaceae	ABNC observation
	Passionflower / (White) Maypop	Plassiflora incarnata	Passifloraceae	ABNC observation
	Pea, Butterfly	Centrosema virginianum	Fabaceae	ABNC observation
	Pea, Deer	Vigna luteola	Fabaceae	ABNC observation
	Pea, Hoary	Tephrosia onobrychoides	Fabaceae	Brown (2001)
	Pea, Partridge	Cassia fasciculata	Fabaceae	ABNC observation
	Pear, Callery	Pyrus calleryana	Roseaceae	Brown (2001)
	Pecan	Carya illinoensis	Juglandaceae	ABNC observation
	Pellitory	Parietaria pensylvanica	Urticaceae	Brown (2001)
	Pennywort, Round/Water	Hydrocotyle umbellata	Apiaceae	ABNC observation
	Peppergrass	Lepidium virginicum	Brassicaceae	Brown (2001)
	Pepper-Vine	Ampelopsis arborea	Vitaceae	ABNC observation
	Persimmon, Common	Diospyros virginiana	Ebenaceae	ABNC observation
	Petunia, Wild	Ruellia nudiflora	Acanthaceae	Brown (2001)
	Phragmites / Sea Cane	Phragmites australis	Poaceae	ABNC observation
	Pickerelweed	Ponterderia cordata	Pontederiaceae	ABNC observation

Plants	Common Name	Genus Species	Family	Notes
	Pimpernel, Scarlet	Anagallis arvensis	Primulaceae	Non-native
	Pine, Loblolly	Pinus taeda	Pinaceae	ABNC observation
	Pine, Slash	Pinus elliottii	Pinaceae	ABNC observation
	Plantain, Indian	Plantago lanceolata	Asteraceae	ABNC observation; Syn. Cacalia lancelolata; Brown (2001), non-native
	Plantain, Lanceleaf Indian	Arnoglossum ovatum	Asteraceae	Brown (2001)
	Plantain, Redseed	Plantago rhodosperma	Plantaginaceae	Brown (2001)
	Plantain, Southern	Plantago virginica	Plantaginaceae	Brown (2001)
	Pokeberry	Phytolacca americana	Phytolaccaceae	ABNC observation
	Pony Foot	Dichondra carolinensis	Convolvulaceae	ABNC observation
	Primrose, Showy Evening/Mexican	Oenothera speciosa	Onagraceae	ABNC observation
	Primrose, Smooth Water	Ludwigia peploides	Onagraceae	Brown (2001)
	Privet, Chinese	Ligustrum sinense	Oleaceae	Non-native; invasive
	Privet, Japanese	Ligustrum japonica	Oleaceae	Non-native; invasive
	Privet, Upland	Forestiera ligustrina	Oleaceae	ABNC observation
	Privet, Upland	Mimosa strigillosa	Fabaceae	Brown (2001)
	Puff, Yellow Powder-	Neptunia lutea	Fabaceae	Brown (2001)
	Ragweed	Ambrosia artemisiifolia	Asteraceae	Brown (2001)
	Ragweed, Giant	Ambrosia trifida	Asteraceae	ABNC observation
	Ragweed, Western	Ambrosia psilostachya	Asteraceae	ABNC observation; Syn. Ambrosia cumanensis
	Ratany, Trailing	Krameria lanceolata	Krameriaceae	Brown (2001)
	Rattlebox, Drummond	Sesbania drummondii	Fabaceae	ABNC observation
	Rattlesnake Master	Eryngium yuccifolium	Apiaceae	Brown (2001)
	Rose-Mallow, Halberd-Leaved	Hibiscus militaris	Malvaceae	ABNC observation
	Rosinweed, Simpson	Silphium gracile	Asteraceae	Brown (2001)
	Ruellia, Hairy	Ruellia humilis	Acanthaceae	ABNC observation
	Rush, Forked	Juncus dichotomus	Juncaceae	Brown (2001)
	Rush, Inland	Juncus interior	Juncaceae	Brown (2001)
	Rush, Knotleaf	Juncus acuminatus	Juncaceae	Brown (2001)
	Rush, Needle-	Juncus effusus	Juncaceae	ABNC observation
	Rush, Round-Head	Juncus validus	Juncaceae	ABNC observation
	Rush, Slimpod	Juncus diffusissimus	Juncaceae	Brown (2001)
	Rush, Stout	Juncus nodatus	Juncaceae	Brown (2001)
	Rush, Twoflower / Grassleaf	Juncus marginatus	Juncaceae	ABNC observation
	Rush, Whiteroot	Juncus brachycarpus	Juncaceae	ABNC observation
	Rye, Wild-	Elymus virginicus	Poaceae	Brown (2001)
	Sage, Blue	Salvia azurea	Lamiacieae	ABNC observation
	Sage, Lyre-Leaf	Salvia lyrata	Lamiacieae	ABNC observation
	Sage, Tropical	Salvia coccinea	Lamiacieae	ABNC observation
	Sage, Wood	Teucrium canadense	Lamiacieae	Brown (2001)
	Sandwort	Arenaria serpyllifolia	Caryophyllaceae	Brown (2001); Non-native
	Sea Myrtle / Baccharis	Baccharis halimifolia	Asteraceae	ABNC observation
	Sedge, Bladder	Carex intumescens	Cyperaceae	ABNC observation

Plants	Common Name	Genus Species	Family	Notes
	Sedge, Britton's	Carex tetrastachya	Cyperaceae	Brown (2001)
	Sedge, Bush's	Carex bushii	Cyperaceae	Brown (2001)
	Sedge, Carolina	Carex caroliniana	Cyperaceae	ABNC observation
	Sedge, Cherokee	Carex cherokeensis	Cyperaceae	ABNC observation
	Sedge, Crowfoot	Carex crus-corvii	Cyperaceae	Brown (2001)
	Sedge, Deeprooted	Cyperus entrerianus	Cyperaceae	ABNC observation; non- native; invasive
	Sedge, Flattened	Carex complanata	Cyperaceae	ABNC observation
	Sedge, Frank's	Carex frankii	Cyperaceae	ABNC observation
	Sedge, Hop-	Carex lupulina	Cyperaceae	Brown (2001)
	Sedge, Kidney-Shaped	Carex reniformis	Cyperaceae	Brown (2001)
	Sedge, Long's	Carex longii	Cyperaceae	Brown (2001)
	Sedge, Narrowleaf	Carex leavenworthii	Cyperaceae	Brown (2001)
	Sedge, Short Beak	Carex brevior	Cyperaceae	Brown (2001)
	Sedge, Sweet	Cyperus pseudovegetus	Cyperaceae	ABNC observation
	Sedge, Thinfruit	Carex flaccosperma	Cyperaceae	ABNC observation
	Sedge, White-Topped	Rhynchospora colorata	Cyperaceae	ABNC observation
	Sedge, Yellow Fruit	Carex annectens	Cyperaceae	Brown (2001)
	Seedbox, Creeping	Ludwigia glandulosa	Onagraceae	ABNC observation
	Seedbox, Marsh	Ludwigia palustris	Onagraceae	ABNC observation
	Seedbox, Narrowleaf	Ludwigia lineraris	Onagraceae	ABNC observation
	Seedbox, Shrubby	Ludwigia octovalvis	Onagraceae	Brown (2001)
	Selfheal	Purnella vulgaris	Lamiacieae	Brown (2001)
	Shepherds-Needle	Scandix pecten-vernis	Apiaceae	Brown (2001); Non-native
	Skullcap	Scutellaria racemosa	Lamiacieae	Brown (2001); Non-native
	Skullcap, Drummond	Scutellaria drummondii	Lamiacieae	Brown (2001)
	Smartweed, Water / Water Pepper	Polygonum hydopiperoids	Polygonaceae	ABNC observation
	Snakeroot, White	Eupatorium rugosum	Asteraceae	ABNC observation
	Sneezeweed, Purplehead	Helenium flexuosum	Asteraceae	Brown (2001)
	Snow-on-the-Prairie	Euphorbia bicolor	Euphorbiaceae	ABNC observation
	Soapberry, Western	Sapindus saponaria	Sapondaceae	ABNC observation
	Sorrel, Rose Wood	Oxalis debilis	Oxalidaceae	Brown (2001); Non-native
	Sorrel, Wood / Sour Grass	Oxalis dillenii	Oxalidaceae	ABNC observation
	Spadeleaf	Centella erecta	Apiaceae	Brown (2001)
	Spanish Moss	Tillandsia useneoides	Bromeliaceae	ABNC observation
	Speenwort, Ebony	Asplenium platyneuron	Aspleniaceae	ABNC observation
	Spiderwort, Hairy Flowered	Tradescantia hirsutiflora	Commelinaceae	ABNC observation
	Spiderwort, Ohio	Tradescantia ohiensis	Commelinaceae	Brown (2001)
	Spikerush	Eleocharis montevidensis	Cyperaceae	Brown (2001)
	Spikerush, Squarestem Spikesedge, Smallseed	Eleocharis quadrangulata Eleocharis microcarpa	Cyperaceae Cyperaceae	ABNC observation ABNC observation
	Spotflower, Creeping	Acmella oppositifolia	Asteraceae	ABNC observation
	Spot-Flower, Creeping	Spilanthes americana	Asteraceae	ABNC observation
	Spring Ladies-Tresses	Spiranthes vernalis	Orchidaceae	ABNC observation

Plants	Common Name	Genus Species	Family	Notes
	Spurge, Mat	Euphorbia serpens	Euphorbiaceae	Brown (2001)
	Spurge, Warty	Euphorbia spathulata	Euphorbiaceae	Brown (2001)
	St. Andrew's Cross	Ascyrum hypericoides	Hypericaceae	ABNC observation
	St. Peter's Wort	Hypericum crux-andreae	Hypericaceae	Brown (2001)
	Starwort, Chickweed	Stellaria media	Caryophyllaceae	Brown (2001); Non-native
	Sumpweed, Narrow-leaf	Iva angustifolia	Asteraceae	ABNC observation
	Sunflower, Annual	Helianthus annuus	Asteraceae	Brown (2001)
	Sunflower, Maximilian	Helianthus maximiliani	Asteraceae	ABNC observation
	Sunflower, Swamp/Narrowleaf	Helianthus angustifolia	Asteraceae	Brown (2001)
	Sunshade, Dog	Linmosciadium pumilum	Apiaceae	Brown (2001)
	Supple-Jack / Rattan Vine	Berchemia scandens	Rhamnaceae	ABNC observation
	Sweetgum	Liquidambar styraciflua	Hamamelidaceae	ABNC observation
	Sycamore, American	Platanus occidentalis	Platanaceae	ABNC observation
	Tallow, Chinese	Triadica sebifera	Euphorbiaceae	ABNC observation; non- native; invasive
	Texas Prairie Dawn	Hymenoxys texana	Asteraceae	ABNC observation; Endangered
	Thalia, Powdery	Thlia dealbata	Marantaceae	
	Thistle, Bull	Cirsium horridulum	Asteraceae	Brown (2001)
	Thistle, Sow	Sonchus asper	Asteraceae	Non-native
	Thoroughwort, Hyssopleaf	Eupatorium hyssopifolium	Asteraceae	Brown (2001)
	Thoroughwort, Late / Lateflowering	Eupatorium serotinum	Asteraceae	ABNC observation
	Three Awn, Old Field	Aristida oligantha	Poaceae	Brown (2001)
	Three Awn, Purple	Aristida purpurascens	Poaceae	ABNC observation
	Three Awn, Slimspike	Aristida longespica	Poaceae	Brown (2001)
	Three-Square, Leafy	Scirpus robustus	Cyperaceae	ABNC observation
	Tickseed, Lanceleaf	Coreopsis lanceolata	Asteraceae	Brown (2001)
	Tick-Trefoil / Clover	Desmonium sp.	Fabaceae	ABNC observation
	Tooth Cup	Ammannia coccinea	Lythraceae	Brown (2001)
	Tridens, Longspike	Tridens strictus	Poaceae	ABNC observation
	Turk's Cap	Malvaviscus arboreus drummondi	Malvaceae	ABNC observation
	Venus-Looking-Glass	Triodanis perfoliata var. perfoliata	Campanulaceae	Brown (2001)
	Venus-Looking-Glass	Triodanis perfoliata var. biflora	Campanulaceae	Brown (2001)
	Vervain, Brazilian	Verbena brasiliensis	Verbenaceae	ABNC observation; non-
	Vervain, Tuber	Verbena rigida	Verbenaceae	ABNC observation
	Vetch, Deer Pea	Vicia ludoviciana	Fabaceae	ABNC observation
	Vetch, Sessile Flowered	Vicia sativa	Fabaceae	Brown (2001); Non-native
	Vetch, Smallflowered	Vicia minutiflora	Fabaceae	Brown (2001)
	Wafer Ash / Hoptree	Ptelea trifoliata	Rutaceae	ABNC observation
	Waterhemp, Gulf Coast	Amaranthus australis	Amaranthaceae	ABNC observation
	Waterleaf, Blue	Hydrolea ovata	Hydrophyllaceae	ABNC observation
	Wax Myrtle	Myrica cerifera	Myricaceae	ABNC observation
	Weed, Alligator	Alternanthera philoxeroides	Amaranthaceae	ABNC observation; non- native, invasive

Plants	Common Name	Genus Species	Family	Notes
	Weed, Bitter-	Helenium amarum	Asteraceae	ABNC observation
	Weed, Blue-	Aster subulatus	Asteraceae	Brown (2001)
	Weed, Fringed Sneeze	Helenium drummondii	Asteraceae	ABNC observation
	Weed, Frost	Verbesnia virginica	Asteraceae	ABNC observation
	Weed, Horse-	Conyza canadensis	Asteraceae	Brown (2001)
	Weed, Long-leaf Pond-	Potamogenton nodosus	Potamogetonaceae	ABNC observation
	Weed, Missouri Iron	Vernonia missurica	Asteraceae	ABNC observation
	Weed, Mouse-Eared Chick-	Cerastium glomeratum	Caryophyllaceae	Brown (2001); Non-native
	Weed, Purple Cud-	Gnaphalium purpureum	Asteraceae	ABNC observation
	Weed, Rough Button-/Trailing Button-	Diodia teres	Rubiaceae	ABNC observation
	Weed, Spotted Smart-	Polygonum punctatum	Polygonaceae	Brown (2001)
	Weed, Virginia Button-	Diodia virginiana	Rubiaceae	ABNC observation
	Weed, Wax-	Cuphea glutinosa	Lythraceae	Brown (2001); Non-native
	Weed, Yankee	Eupatorium compositifolium	Asteraceae	ABNC observation
	Willow, Black	Salix nigra	Salicaceae	ABNC observation
	Willow, Lance-Leaved Water	Justicia ovata	Acanthaceae	Brown (2001)
	Wintergrass, Texas / Texas Speargrass	Stipa leucotricha	Poaceae	ABNC observation
	Wolfberry, Carolina	Lycium carolinianum	Solanaceae	ABNC observation
	Woodoats	Chasmanthium laxum	Poaceae	ABNC observation
	Woodoats, Narrowleaf	Chasmanthium sessiliflorum	Poaceae	ABNC observation
	Yaupon	Ilex vomitoria	Aquifoliaceae	ABNC observation



PHOTO BY STEPHAN MYERS 89

A Plant Checklist of a Harris County Flood Control Detention Basin, January 2001

Larry E. Brown, Houston Community College, 1300 Holman Avenue, Houston TX 77004

This checklist is dedicated to Ralph Taylor of the Harris County Flood Control District for his interest in the local flora, for encouraging the development of the checklist, and for his discovery of one of the rarest Texas plants (Cyperus cephalanthus) in this detention basin.

Introduction

The following is a checklist of all the vascular plants, native and introduced, that are present on the Harris Flood Control Basin located south of Spencer Highway in Pasadena. The checklist is based upon monthly trips beginning on March 21, 2000 and ending on September 23, 2000.

This site is a remnant native prairie positioned east of the Texas Chiropractic College and west of a trailer park housing site. It is north of Little Vince Bayou and southeast of the Beltway / Spencer Highway intersection. Prairie vegetation surrounds a detention basin that has been dug adjacent to the chiropractic college to alleviate downtown flooding along Little Vince Bayou, which flows southeast into Armand Bayou. The only other disturbance sites are a pipeline right of way across a section of the site and a deposit of dirt fill along a portion of the pipeline right of way.

Most of the plant species are typical of a prairie including species that are found in prairie pot hole wet habitats. Weedy species grow around and in the detention basin and on the deposit of dirt.

During the seven months of fieldwork, the following habitats were identified along with some species that are found only or mostly in these habitats.

Prairie: This is the largest plant community. The following are some of the plants of this habitat, Manfreda virginica, Eryngium uccifolium, Ascepias verticillata, Ambrosia psilostachya, Atser ericoides, Helianthus maximillani, Liatris pycnostachya, Pityopsis graminifolia, Sceleria ciliata, Dalea candida var. candida, Krameria lanceolata, Bouteloua curtipendula, Coelorachis cylindrical, Muhlenbergia capillaries, Schizachyrium scoparium, Salvia azure, Tridens strictus, Tripsacum dactyloides, and Andropogon gerardii.

Plants of disturbed areas: These plants are in the detention basin depression, on fill dirt and on the prairie margins. The typical plants are, Cynodon dactylon, Chloris canteria, Bothriochloa ischaemem, Torilis arvensis, Torilis nodosa, Aster subulatus, Helianthis annuus, Hypichaeris microcephala, Pyrrhopappus pauciflorus, Senecio tampicanus, Solidago Canadensis, Sonchis asper, Medicago lupulina, M. polymorpha, Trifolium repens, Alllim canadense, Ambrosia trifida, Paspalum urvillei, and Nothoscordium.

Plants of wet flood control ditches: Some plants here are,

Alternanthera philoxeroides, Ludwigia peploides and Amaranthus rudis.

Plants of the prairie wetlands: Some of the plants here are, Acmella oppositifolia, Panicum virgatum, Sagittaria (two species), Justicia ovata, Carex crus-ccorvii, Carew lupulina, Cyperis cephalanthus, Spartina pectinata, Cyperus haspan, Sesbania drummondii, Leersia hexandra, and Paspalum lividum.

The following are significant plant finds and some comments about their significance:

- Aster ericoides L. This is a rare species in the Houston area. It is usually found only in pristine prairies.
- Eupatoriom hyssopufolium L. This is another rare species in the Houston area. It is found only in high quality prairies.
- Cyperus cephalanthus T. & H. This is one of the rarest plants in Texas, if not the rarest. It was first discovered in Texas in 1835 near Galveston Bay with the exact locality unknown. It has not been seen since in Texas until Ralph Taylor discovered a population at this site in 1999. In 1993, Carter and McInnis published a status report on this species and reported 18 sites in the Louisiana coastal prairies. In Texas, they searched for it in the coastal prairies of Chambers and Harris counties but without success. Because of the construction pending at the detention basin, Ralph Taylor has transferred most of the plants of this species to the nursery at the Greens Bayou Mitigation Bank, where they are now growing. After the proposed construction is completed here, it may be possible to transfer some plants back to the original site.
- Trifolium pratense L. This is my first Harris County
 collection of this agronomic clover. In the northern states
 it is planted for pasture improvement. A few plants
 were growing along the detention basin and arrived here
 probably in a ground cover seed mixture.
- Krameria lanceolata Torr. In the Houston area this
 prostrate herb with orchid-like flowers has been found
 in Harris and Waller counties. This is the second Harris
 County collection.
- Cuphea glutinosa Cham & Schlecht. This is the first
 Harris County record for this prostrate herb that is native to
 South America.
- Bothriochloa Exaristata (Nash) Henr. This grass, endemic to coastal prairies in southeast Texas and southwest Louisiana, is on the watch list of Texas most endangered species list. This is one of the few Harris county sites.
- Coelorachis cylindrical (Michx.) Nash This is another

Table 1 Taxanomic Analysis of the Flo

Family	Genera	Species	Family	Genera	Species
Acanthaceae	2	3	Malvaceae	3	4
Alismataceae	1	2	Moraceae	1	1
Amaranthaceae	2	2	Myricaceae	1	1
Amaryllidaceae	2	2	Oleaceae	2	4
Anacardiaceae	1	1	Onegraceae	3	5
Apocynaceae	2	2	Orchidaceae	1	1
Asclepiadaceae	1	2	Oxalidaceae	1	2
Brassicaceae	1	1	Passifloraceae	1	1
Campanulaceae	2	2	Plantaginaceae	1	3
Caprifoliaceae	2	2	Poaceae	33	54
Caryophyllaceae	3	3	Polygonaceae	2	5
Commrlinaceae	2	2	Primulaceae	1	1
Convolvulaceae	3	4	Ranunculaceae	3	3
Cornaceae	1	1	Rhamnaceae	1	1
Cupressaceae	1	1	Rosaceae	2	3
Cyperaceae	6	30	Salicaceae	2	2
Ebenaceae	1	1	Sapindaceae	1	1
Euphorbiaceae	4	7	Scrophulariaceae	4	4
Fabaceae	14	27	Solanaceae	2	2
Gentianaceae	2	2	Sterculiaceae	1	1
Geraniaceae	1	1	Typhaceae	1	2
Hypericaceae	1	2	Ulmaceae	2	2
lidaceae	2	5	Urticaceae	1	1
Juglandaceae	1	1	Valerianaceae	1	1
Juncaceae	1	6	Verbenaceae	2	3
Krameriaceae	1	1	Vitaceae	1	1
Liliaceae	1	2	FAMILIES	GENERA	SPECIES
Lythraceae	3	3	Total 56	183	291

rare prairie grass species. This is the second Harris County record in the SBSC herbarium. The other collection is east of this site from a prairie along Spencer Highway near the intersection with Center Street.

• Spartina pectinata. This is an extremely rare prairie grass in Harris County and apparently in Texas. I surveyed the Tracy Herbarium at Texas A&M University and found only two 1930 collections from two counties in the Texas panhandle. In Harris County, this typical northern prairie pot hole species is found in the upper headwaters of the Armand Bayou drainage system. The other local records are to the southeast near the intersection of Beltway 8 and Fairmont Parkway. Here one plant shared a low moist area with Cyperus cephalanthus. The coordinates of the site are 29°39′39″N and 95°08′50″W.

The species list beginning on page six is arranged alphabetically

by family, genus and species. The first two columns indicates the origin, i.e. **N** for those plants that are native to the United States, I for the non-native usually woody taxa. The second two columns indicates the form, i.e. woody or herbaceous. The third three columns indicates the principal flowering season, i.e. **V** for vernal (from late February to June), **S** for summer (from June through August), **F** for fall (from September through November and **W** for winter (December through early February). None of our species have their principal flowering period in winter.

Table 1 indicates that 56 families, 183 genera and 291 species were found during the study period from March 2000 through September 2000. The five largest families are the Poaceae with 33 genera and 63 species, the Asteracea with 32 genera and 47 species, the Cyperacae with 6 genera and 30 species, the Fabacea with 14 genera and 27 species and the Apiaceanae with 11 genera and 12 species.

The number of families (56) and species (291) on this small site in southern Harris County are comparable to the 108 families and 599 species on the larger 256 acres Mercer Arboretum along Cypress Creek in the northern portion of the county. The smaller detention basin species is due to the small size of the detention basin, the dominance of the prairie habitat and the absence of any significant habitats.

Literature

The scientific names in this report are largely derived from one or more of the following publications.

Carter, R. and N. McInnes. 1993. A final status report for Cyper cephalanthus. Published by the U.S. Fish and Wildlife Service, Endangered Species Office. Jackson Mississippi.

Correll, D.S. and M.C. Johnston. 1970. Manual of the vascular plants of Texas. Texas Research Foundation. Renner, Texas.

Diggs, G.M., B.L. Lipscomb, and R.J. O'Kennon. 1999. Illustrated flora of north central Texas. Sida Botanical Miscellany, No. 16:1 – 1626.

Jones, S.D., J.K. Wipff, & P.M. Montomery. 1997. Vascular Plants of Texas. University of Texas Press. Austin, Texas.

Hatch, S.N., K.N. Gandhi, and L.E. Brown. 1989. Checklist of the Vascular Plants of Texas. The Texas Agricultural Experimental Station. Texas A&M University. College Station, Texas.

Kartesz, J.T. 1994 A Synonymized checklist of the vascular flora of United States, Greenland and Canada. Two vols. Timber Press. Portland, Oregon.

Wunderlin, R.P. 1998 Guide to the vascular plants of Florida. University Press of Florida. Gainesville, Florida.



92 PHOTO © CLIFF MEINHARDT

Appendix F. Water Quality Data

Assessment Methodology

To assess the current state of the watershed, 1998-2003 water quality data were analyzed, primarily from the Texas Commission on Environmental Quality (TCEQ) database, which includes data collected by state agencies, river authorities, county and local governments and volunteer citizen monitors. From the data set, the following key parameters were chosen for this watershed analysis:

- Salinity
- Dissolved oxygen
- Chlorophyll-a
- Nutrients
- Fecal coliform bacteria
- Water clarity (turbidity)
- Sediment chemistry
- Fish kill data

The water quality data were partitioned into seven distinct reaches of Armand Bayou. Four are on the mainstem:

- Mud Lake (the lower tidal reach downstream of the confluence with Horsepen Bayou to the Nasa Parkway bridge)
- Middle Tidal (from the confluence with Horsepen Bayou to the confluence with Big Island Slough, including Bay Area Boulevard and Bay Area Park)
- Upper Tidal (near Oil Field Road)
- Above Tidal (near Genoa-Red Bluff Road)
 The other three reaches represent major tributaries:
- Spring Gully
- Big Island Slough
- Horsepen Bayou

Because the data was not consistently collected in all reaches of the bayou or for all parameters of interest, the number of samples available for analysis is indicated for each parameter and reach. The only data available for Spring Gully since 1998 are a few samples from the special study in 1999, so it is not included

in the discussions. In addition to this compilation of current data, the entire period of record was analyzed to see if any discernable trends could be identified in the individual reaches for the parameters considered.

Salinity

Salinity is the measure of the amount of dissolved salts in a solution. Salinity is usually determined indirectly by measuring a physical property such as electrical conductivity, which is the ability of a solution to carry an electrical current, and is measured in µmhos/cm. The salt content of freshwater is generally described in terms of its conductivity, which is usually less than 1000 µmhos/cm. Salt water is usually described in terms of its salinity. Salinity is less than 1 part per thousand (ppt) in fresh water and about 35 ppt in the Gulf of Mexico.

The average surface salinity for Mud Lake was 6.7 ppt and it was 2.0 ppt for the Middle Tidal reach. Maximum surface salinities for these two areas reached 20.6 ppt and 12.2 ppt for Mud Lake and Middle Tidal, respectively. Surface waters in the Upper Tidal and above tidal areas had variable conductivity values below 800 µmhos/cm, which is normal for freshwater streams. Big Island Slough and Horsepen Bayou had conductivity values indicating periods of freshwater up to one sample in Horsepen Bayou with a conductivity of 9600 µmhos/cm, which corresponds to a salinity of 5.5 ppt. (Table 1) Essentially, the data show that Armand Bayou is a freshwater to low salinity system.

Dissolved Oxygen

At normal saturation levels, the concentration of dissolved oxygen in Galveston Bay is between 7 and 9 mg/L, depending on water temperature and salinity. Several factors can change the dissolved oxygen levels, however. If excess algal growth occurs, very high dissolved oxygen concentrations (up to 15 or even 20 mg/L) may result. This happens when a great deal of photosynthesis takes place in the water, typically in sunny, warm conditions with high concentrations of nutrients that will allow excess algal growth.

Table 1. Surface (0.3 m depth) conductivity and salinity data from Armand Bayou from 1998 to 2003, where n is the number of measurements

	Sp	ecific Conducta	nce (µmhos/cm	1)			Salinity ((ppt)	
	Reach	Avg	n	min	max	Avg	n	min	max
1	Mud Lake	11030	35	372	32800	6.7	34	0.8	20.6
2	Middle Tidal	2669	63	154	20300	2.0	33	0.2	12.2
3	Upper Tidal	424	6	327	544	0.4	5	0.2	1.0
4	Above Tidal	506	27	100	800				
6	Big Island Slough	987	3	503	1940				
7	Horsepen Bayou	1777	79	158	9600				

Conversely, much lower dissolved oxygen levels can occur if there is high oxygen demand (e.g. unusually high numbers of organisms and algae) in the water. If the dissolved oxygen becomes very low (e.g. < 2 mg/L), then many aquatic organisms will not be able to survive. One instance where dissolved oxygen levels may become very low in a water body is at night if an algal bloom occurs, because the algae and the fish that feed on them are still using oxygen at night when no photosynthesis takes place. With their high daytime production and high nighttime oxygen demand, algal blooms cause a large diurnal swing in dissolved oxygen. In some cases these dissolved oxygen swings can be extreme enough to cause large fish kills.

In estuarine tributaries, the water is generally stratified, or layered, meaning that the deeper waters and the shallow waters are not well mixed. Much of this stratification is due to salinity, because high salinity water is heavier than lower salinity water. When possible, dissolved oxygen is measured at the surface (0.3 meters) and at various depths in the water column because significant differences in dissolved oxygen levels may occur at different depths if the layers are not well mixed. If the water is very shallow or if a dissolved oxygen meter with a cable is not available, the dissolved oxygen will just be measured at the 0.3-meter depth. To present this data on Armand Bayou, the surface (0.3 m) samples were compiled separately because they were available for each sampling event and they can be compared directly to one another. The limited data available on the deeper layers of the water column was compiled separately and is shown in the following table in the row below the surface data. The deeper parts of the water column generally had lower dissolved oxygen levels than the surface.

Overall, dissolved oxygen was lowest in the Upper Tidal reach, averaging 4.4 mg/L at the surface and 3.5 mg/L in the

profile measurements (Table 2). Three of the six surface readings and nine of the 14 profile readings were below 4 mg/L, which is the TCEQ water quality standard for this segment. (Two of those nine profile readings would have been excluded from assessment based on temperature stratification.) The limited 24-hour monitoring (from continuously recording meters deployed overnight) also shows that this area has chronically low dissolved oxygen in the warmer months.

Oxygen levels in Mud Lake, Horsepen Bayou, and the Middle Tidal reaches were generally high, with only a few surface readings that fell below 4 mg/L (4% in Horsepen and Middle Tidal). The 24-hour monitoring also shows this pattern in the middle and lower tidal reaches.

Chlorophyll-a

Chlorophyll-a is typically used to measure the relative levels of phytoplankton in the water. Pheophytin-a is also sometimes measured, as it is "recently dead" chlorophyll. Sometimes the combination of these values is a better measure of the overall trophic condition (ability to support the food web) of a water body.

Average chlorophyll values were highest in Mud Lake, Middle Tidal, and Horsepen Bayou reaches, where the dissolved oxygen levels were also very high (Table 3). In the trend analysis, it appears that overall chlorophyll-a is decreasing, while pheophytin-a is increasing, however in the Mud Lake reach both chlorophyll and pheophytin may be increasing. Declines in chlorophyll-a are observed in many other areas of the Galveston Bay system as well. Effects of the declining chlorophyll-a concentrations on higher levels of the food chain are not yet known. Increases in chlorophyll-a appear to occur only in areas identified as eutrophic.

Reach		Dissolved	Oxygen (mg/	L)					
(depth of samples)	Avg	n	min	max	Below	Below 4 mg/L		Above 10 mg/L	
Mud Lake (0.3 m)	8.6	35	5.1	14.8	0	0%	7	20%	
Mud Lake (0.6 - 2.1 m)	7.2	16	4.9	10.0	0	0%			
Middle Tidal	8.8	82	3.0	21.6	3	4%	23	28%	
Bay Area Blvd (1.1 - 2.7 m)	6.1	33	0.2	13.1	7	21%	0	0%	
Upper Tidal	4.4	6	2.5	7.9	3	50%	0	0%	
Upper Tidal (0.6 - 3.0 m)	3.5	14	0.9	7.6	9	64%			
Above Tidal	6.2	38	3.3	9.1	7	18%	0	0%	
Big Island Slough	8.1	3	7.2	8.6	0	0%	0	0%	
Big Island Slough (0.6 - 1.5 m)	6.1	3	4.9	7.1	0	0%	0	0%	
Horsepen Bayou	7.8	99	2.5	15.0	4	4%	20	20%	
Horsepen Bayou (0.9 - 2.7 m)	6.0	9	0.5	12.2	3	33%	0	0%	

Nutrients

Total phosphorus and ammonia values tended to be highest in Horsepen Bayou, while Mud Lake and Middle Tidal had relatively high phosphorus concentrations (Table 4). Average ammonia was generally low in the other reaches.

Fecal Coliform Bacteria

Based upon the screening level, fecal coliform bacteria counts were high in about 20% of the samples considered here, with no obvious differences between the reaches (Table 5). Table 5 presents fecal coliform data from Armand Bayou (1998 - 2003) compared to the TCEQ water quality screening level. The current assessment guidance lists a waterbody as impaired for bacteria if >25% of the samples exceed the screening level.

Water Clarity (Turbidity)

Water clarity averaged a little lower in the Mud Lake and Middle Tidal reaches than the other reaches (Table 6). Total suspended solids were also highest in Mud Lake and Middle Tidal. The trend analysis indicated that water clarity (secchi depth) in Horsepen Bayou appears to have shown some improvement from 1990 to the present.

Sediment Contaminants

Sediment was sampled for metals only twice in 2002 by the TCEQ. Copper, cadmium, mercury, zinc, lead and arsenic did not exceed any state screening levels. However, chromium and nickel slightly exceeded the state 85th percentile at the Middle Tidal station in one of the two samples. Barium exceeded the state 85th percentile at the Upper Tidal station in both of the samples. The 85th percentile is a value computed from the TCEQ database that is higher than 85% of the samples collected from tidal streams. A sample that exceeds the this number is relatively high but will not necessarily cause adverse effects. While nickel, chromium and barium exceeded the 85th percentile, they did not exceed any effects-based screening levels.

Fish Kill Data

TPWD maintains an inventory of fish kills and pollution complaints in its Pollution Response Inventory and Species Mortality (PRISM), with records existing as early as the 1970's. (Records from the 1970's and early 1980's may be incomplete.) Fish Kill and pollution events in the Armand Bayou watershed are investigated by staff from TPWD's Dickinson office, often in collaboration with TCEQ staff.

TPWD records indicated that seven fish kills have been recorded in the Armand Bayou watershed since 1971.

Ta	ble 3.	. Ch	loropl	ոyII-	a and	pheo	ohytir	ı a valu	ıes fror	mΑ	rmand	Bayo	u (1998-2003), w	here n is t	he num	ber ol	f measurements.

Chlo	rophyll-a (µg/L) Chlorophy	ıll-a + Pheophyt	in a						
	Reach	Avg	n	min	max	Avg	n	min	max
1	Mud Lake	38.3	24	1	135	77.7	24	8.4	344.0
2	Middle Tidal	27.3	28	1	69.4	58.0	28	6.9	189.4
3	Upper Tidal	10.5	7	1	26	33.7	7	13.1	57.4
4	Above Tidal		0						
6	Big Island Slough	9.2	5	1	25.8	33.8	5	5.0	94.8
7	Horsepen Bayou	23.7	12	1	79.2	46.8	12	4.2	101.5

Table 4. Ammonia and phosphorus concentrations in Armand Bayou (1998 - 2003), where n is the number of measurements.

Ammo	onia (mg/L)						Phosphore	us (mg/L)	
	Reach	Avg	n	min	max	Avg	n	Min	max
1	Mud Lake	0.08	23	0.05	0.26	0.43	23	0.21	0.78
2	Middle Tidal	0.11	55	0.01	0.64	0.42	33	0.15	0.90
3	Upper Tidal	0.09	11	0.01	0.17	0.18	11	0.07	0.35
4	Above Tidal	0.12	11	0.01	0.35	0.19	5	0.10	0.40
5	Spring Gully	0.11	5	0.01	0.19	0.05	5	0.01	0.11
6	Big Island Slough	0.07	5	0.05	0.15	0.24	5	0.21	0.30
7	Horsepen Bayou	0.26	74	0.01	2.28	1.37	19	0.24	4.20

Table	5. Fecal Coliform values in	Armand Bayou (1	998 - 2003)									
	Fecal Coliform, cfu/100ml (Screening Level 400 cfu/100mL)											
	Reach	Average	N	Minimum	Maximum	# Exceeds	% Exceeds					
1	Mud Lake	1167	32	10	30500	5	16%					
2	Middle Tidal	1162	42	9	34000	9	21%					
3	Upper Tidal	226	4	18	490	1	25%					
4	Above Tidal	4023	2	45	8000	1	50%					
6	Big Island Slough	50	2	27	72	0	0%					
7	Horsepen Bayou	995	40	10	12000	10	25%					

			Secchi (meters	s)			TSS (mg	₃ /L)	
	Reach	Avg	n	min	max	Avg	n	min	max
1	Mud Lake	0.34	31	0.15	0.7	45	24	19	99
2	Middle Tidal	0.32	50	0.15	3.5	36	42	4	90
3	Upper Tidal	0.55	4	0.2	1.02	21	6	12	35
4	Above Tidal	0.52	32	0.2	0.8	11	7	4	22
6	Big Island Slough	0.48	3	0.4	0.52				
7	Horsepen Bayou	0.54	29	0.2	1.15	16	81	1	62

Start Date	Exact Location Name	Est. Total Killed	Cause	Event Description
4-20-71	Middle Bayou (Armand Bayou) from Bay Area Blvd. to Spring Gully.	500	Low Dissolved Oxygen	Approximately 500 fish were found dead in Middle Bayou (Armand Bayou).
7-30-79	Big Island Slough - One half mile East and one-half mile West of Red Bluff	352	Low Dissolved Oxygen	Fish kill in Big Island Slough, Harris County.
10-16-81	Drainage ditch in Brookforest subdivision — where ditch enters Horsepen Bayou	204	Low Dissolved Oxygen	Two hundred and four fish were killed in a drainage ditch in Brookforest subdivision.
01-25-97	Armand Bayou between Bay Area (above) and the golf course (below).	210	Cold front / freeze	An estimated 200 gar, less than 10 catfish, and some sunfish were observed dead in Armand Bayou, Harris County, Texas.
02-06-97	Drainage ditch that goes into Horsepen Bayou at Brook Forest Subdivision.	157	Unknown	
12-12-97	Spencer Highway and Big Island Slough	19,568	Gasoline	A spill of unleaded gasoline into Big Island Slough caused a fish kill of sunfish, largemouth bass, bullhead catfish, striped mullet, blue crab, crayfish, and minnows.
05-20-99	Willow Spring Creek downstream of Pasadena Blvd. to Canada Street.	182	Low Dissolved Oxygen	A fish kill occurred in Willow Spring creek due to low dissolved oxygen.

Appendix G. HCFCD Stream Designations

The Harris County Flood Control District uses a channel numbering system developed in 1945 to identify and catalog channels. The system utilizes a combination of letters and numbers, and does not reflect ownership by any public entity or identify property rights or maintenance responsibility.

Several channels and detention basins in the Armand Bayou watershed are known by local names. Some of these include:

Stream / Basin Name	HCFCD Number
Armand Bayou	B100-00-00
Horsepen Bayou	B104-00-00
Big Island Slough	B106-00-00
Spring Gully	B109-00-00
Willow Springs Bayou	B112-00-00
Spencer Highway Basin	B500-01-00
Fairmont Parkway Basin	B500-02-00
Red Bluff Road Basin	B500-04-00
Underwood Road Basin	B512-01-00
Baywood Basin	B513-02-00
Anthony Road Basin	B513-03-00



PHOTO BY STEPHAN MYERS 97

Appendix H. Basic Stream Facts

Reach/Location	Key Map	Description of Channel	Length (Ft.)	Detention Acreage
B100-00-00 (Armand Bayou)				
Clear Creek to NASA Partkway	619 QP	Natural Earthen Channel Section	2,521	
NASA Parkway to B101-00	619 PK	Natural Earthen Channel Section	2,950	
B101-00 to B104-00	619 KFB	Natural Earthen Channel Section	9,001	
B104-00 to Bay Area Blvd.	619 BA	Natural Earthen Channel Section	5,597	
Bay Area Blvd. to B106-00	619 A, 579 W	Natural Earthen Channel Section	1,172	
B106-00 to B105-00	579 W	Natural Earthen Channel Section	2,916	
B105-00 to B107-00	579 W	Natural Earthen Channel Section	3,147	
B107-00 to B108-00	579 WS, 578 V	Natural Earthen Channel Section	5,118	
B108-00 to B109-00	578 V	Natural Earthen Channel Section	2,859	
B109-00 to B110-00	578 R	Natural Earthen Channel Section	5,669	
B110-00 to B111-00	578 RQ	Natural Earthen Channel Section	6,199	
B111-00 to Genoa-Red Bluff Rd.	578 QL	Natural Earthen Channel Section	2,177	
Genoa-Red Bluff Rd. to B112-00	578 L	Natural Earthen Channel Section	2,098	
B112-00 to B113-00	578 L	Natural Earthen Channel Section	1,114	
B113-00 to B116-00	578 LGF	Natural Earthen Channel Section	3,763	
B116-00 to Fairmont Pkwy	578 F	Natural Earthen Channel Section	2,185	
Fairmont Pkwy to B115-00	578 FB	Natural Earthen Channel Section, Includes B500-02	3,684	
B115-00 to B114-00	578 FBA	Natural Earthen Channel Section, Includes B500-04	1,650	
B114-00 to Trebor Street	538 W, 578A	Natural Earthen Channel Section	1,281	
Trebor Street to B117-00	538 W	Natural Earthen Channel Section	1,641	
B117-00 to Spencer Highway	537 Z	Natural Earthen Channel Section, Includes B500-01	1,760	
Spencer Highway to Beltway 8	537 Z	Manmade Earthen Channel Section	2,092	
Beltway 8 to Pansy Street	537 ZY	Manmade Earthen Channel Section	2,566	
B100-00 to Space Center Blvd. B104-00-00 (Horsepen Bayou)	619 K	Manmade Earthen Channel Section	3,662	
B100-00 to B104-11	619 BAE	Natural Earthen Channel Section	2,989	
B104-11 to B104-01	619 E, 618 H	Natural Earthen Channel Section	4,811	
B104-01 to Bay Area Blvd	618 H	Natural Earthen Channel Section	3,076	
Bay Area Blvd. to B104-02	618 H	Natural Earthen Channel Section	1,062	
B104-02 to B104-08	618 HG	Natural Earthen Channel Section	1,376	
B104-08 to El Dorado Blvd.	618 G	Natural Earthen Channel Section	2,698	
El Dorado to B104-03	618 GF	Natural Earthen Channel Section	1,315	
B104-03 to B104-04	618 FB	Natural Earthen Channel Section	3,488	
B104-04 to B204-04	618 BA	Natural Earthen Channel Section	3,327	
B204-04 to B104-10	618 A	Natural Earthen Channel Section	1,541	
B104-10 to B104-05	618 A, 617 D	Natural Earthen Channel Section	1,457	
B104-05 to B104-06	617 D	Natural Earthen Channel Section, Adjacent to B504-04	2,412	

Reach/Location	Key Map	Description of Channel	Length (Ft.)	Detention Acreage
B104-06 to B104-09	617 DC	Natural Earthen Channel Section	4,599	
B104-09 to Upstream End	617 CB	Manmade Earthen Channel Section	4,208	
B104-01-00				
B104-00 to Space Center Blvd.	618 HM	Manmade Earthen Channel Section	2,186	
Space Center to Saturn Lane	618 MR	Manmade Earthen Channel Section	6,347	
B104-02-00				
B104-00 to Space Center Blvd.	618 HGL	Manmade Earthen Channel Section	4,909	
Space Center Blvd. to Neptune Lane	618 L	Manmade Earthen Channel Section	1,487	
Neptune Lane to Reseda Lane	618 L	Manmade Earthen Channel Section	2,242	
Reseda Lane to Upstream End	618 LQ	Manmade Earthen Channel Section	461	
B104-03-00				
B104-00 to B104-03-01	618 F	Natural Earthen Channel Section	1,279	
B104-03-01 to Space Center Blvd.	618 F	Manmade Earthen Channel Section	1,713	
Space Center Blvd. to Penn Hills Lane	618 F	Manmade Earthen Channel Section	1,138	
Penn Hills Lane to B104-03-02	618 FK	Manmade Earthen Channel Section	1,566	
B104-03-02 to El Dorado Blvd.	618 K	Manmade Earthen Channel Section	1,934	
El Dorado Blvd. to Reseda Drive	618 KP	No channelReplaced by storm sewer	2,793	
B104-03-01	0.0	. to chame, replaced by them terre	2,,,,	
B104-03 to Space Center Blvd.	618 F	Manmade Earthen Channel Section	1,657	
B104-03-02	0.0.1	Walling Countries Charmer Section	1,007	
B104-03 to El Camino Real	618 KJ	Manmade Earthen Channel Section	1,945	
El Camino Real to Pebbleshire Drive	618 J	Manmade Earthen Channel Section	2,091	
Pebbleshire Drive to B104-03-02.1	618 JN	Manmade Earthen Channel Section	961	
B104-03-02.1	010 01 1	Widilling Edither Charlie Section	701	
B104-03-02 to B104-03-02.1A	618 N	Manmade Earthen Channel Section	2,066	
B104-03-02 to B104-03-02-17 (618 N	Manmade Earthen Channel Section	2,008	
Buoy Rd. to El Toro Road	618 N	Manmade Earthen Channel Section	1,409	
El Toro to Elder Glen Dr.	618 NS	Manmade Earthen Channel Section	2,391	
B104-03-02.1A	016 143	Maninage Lattien Channel Section	2,391	
B104-03-02 to Barringer Lane	618 N, 617 RM	Manmade Concrete Lined Channel Se	ation 1760	
B104-04-00	OIO IN, OI/ KIVI	Manmade Concrete Lined Channel Se	Ction 1,709	
	618 B, 578 X	Manmade Earthen Channel Section	2 001	
B104-00 to Clear Lake City Blvd.	578 XWS		3,901	
Clear Lake City Blvd. to Private Road	3/8 AW3	Manmade Earthen Channel Section,	0.7/0	
D. D. I. Dia. 0.4.00	570 Ch l	Adjacent to B504-01 and B502-02	9,769	
Private Road to B104-04-02	578 SN	Manmade Earthen Channel Section	1,893	
B104-04-02 to B104-04-04	578 N, 577 R	Manmade Earthen Channel Section	4,527	
B104-04-04 to B111-05	577 RQ	Manmade Earthen Channel Section	1,777	
B111-05 to B111-04	577 Q	Manmade Earthen Channel Section	820	
B111-04 to B104-04-06	577 Q	Manmade Earthen Channel Section	1,987	
B104-04-02				
B104-04 to Genoa-Red Bluff	578 NJ	Manmade Earthen Channel Section	3,108	
B104-04-04				
B104-04 to Genoa-Red Bluff	577 RM	Manmade Earthen Channel Section	1,378	
B104-04-06				
		Manmade Earthen Channel Section		


Reach/Location	Key Map	Description of Channel	Length (Ft.)	Detention Acreage
B104-05-00				
B104-00 to B104-05-01	617 DH	Natural Earthen Channel Section	3,386	
B104-05-01 to GH&H Railroad	617 HG	Natural Earthen Channel Section	2,649	
B104-05-01				
B104-05 to Clear Lake City Blvd.	617 H	Manmade Earthen Channel Section	1,206	
Clear Lake City Blvd. to Crescent Landing	617 H	Natural Earthen Channel Section	1,515	
Crescent Landing to Upstream End	617 H	Manmade Earthen Channel Section	1,024	
B104-06-00				
B104-00 to u/s end	617 D, 577 Z	Manmade Earthen Channel Section	5,298	
B104-08-00				
B104-00 to Hickory Knoll Drive	618 GC	Manmade Earthen Channel Section	3,804	
Hickory Knoll to Upstream End	618 C, 578 Y	Manmade Earthen Channel Section	2,082	
B104-09-00				
B104-00 to u/s end	617 C	Manmade Earthen Channel Section	1,643	
B104-10-00				
B104-00 to Clear Lake City Blvd.	618 A	Manmade Earthen Channel Section	1,123	
Clear Lake City Blvd. to Upstream End	618 AE	Manmade Earthen Channel Section	3,369	
B104-11-00				
B104-00 to Middlebrook Dr.	619 A	Natural Earthen Channel Section	2,629	
B105-00-00				
B100-00 to upstream end	579 W, 578 Z	Manmade Earthen Channel Section	2,711	
B106-00-00 (Big Island Slough)				
B100-00 to Red Bluff Road	579 WS	Natural Earthen Channel Section	6,166	
Red Bluff Road to Fairmont Parkway	579 TPKF	Natural Earthen Channel Section	15,873	
Fairmont Parkway to B106-02	579 FB	Natural Earthen Channel Section	2,000	
B106-02 to Spencer Highway	579 B, 539X	Natural Earthen Channel Section	2,831	
Spencer Highway to North H Street	539 XT	Natural Earthen Channel Section	3,754	
North H Street to B106-05	359 T	Natural Earthen Channel Section	1,710	
B106-05 to B106-06	539 T	Natural Earthen Channel Section	513	
B106-06 to North P Street	539 TP	Natural Earthen Channel Section	2,099	
North P Street to Railroad	539 PK	Natural Earthen Channel Section	4,809	
B106-02-00				
B106-00 to Old Hickory Drive	579 BC	Manmade Earthen Channel Section	2,234	
Old Hickory Dr. to Driftwood Drive	579 C	Manmade Earthen Channel Section	2,659	
B106-05-00				
B106-00 to North P Street	539 TP	Manmade Earthen Channel Section	2,573	
North P Street to Upstream End	539 P	Manmade Earthen Channel Section	1,872	
B106-06-00				
B106-00 to North P Street	539 TP	Natural Earthen Channel Section	1,673	
North P Street to Upstream End	539 P	Manmade Earthen Channel Section	1,422	
B107-00-00				
B100-00 to Clear Lake City Blvd.	579 W, 578 Z	Natural Earthen Channel Section	4,994	
Clear Lake City Blvd. to Upstream End	578 ZV	Manmade Earthen Channel Section	1,753	

Reach/Location	Key Map	Description of Channel	Length (Ft.)	Detention Acrease
B108-00-00				
B100-00 to upstream end	578 VUT	Manmade Earthen Channel Section	10,086	
B109-00-00 (Spring Gully)				
B100-00 to Red Bluff Road	579 SN	Natural Earthen Channel Section	1,191	
Red Bluff Road to Fairmont Parkway	579 NJE	Natural Earthen Channel Section	11,393	
Fairmont Parkway to B109-03	579 EA	Natural Earthen Channel Section	2,577	
B109-03 to Carlow Street	579 A	Manmade Earthen Channel Section	2,272	
Carlow Street to Andricks	579 A	Manmade Earthen Channel Section	1,354	
3109-03-00				
B109-00 to confluence w/ B112-02	579 A, 578 D	Manmade Earthen Channel Section	1,754	
B110-00-00				
B100-00 to upstream end	578 RQP	Manmade Earthen Channel Section	6,945	
B111-00-00				
B100-00 to Spurgem	578 Q	Natural Earthen Channel Section	1,995	
Spurgem to B111-02	578 QP	Natural Earthen Channel Section	2,155	
B111-02 to Upstream End	578 PN, 577 RQ	Manmade Earthen Channel Section	6,865	
B111-06 to Beltway 8	577 QP	No channel-stormsewer outfalls `into realigned B104-04	4,275	
B111-01-00				
B111-00 to Private Road	578 Q	Manmade Earthen Channel Section	797	
Private Road to Upstream End	578 Q	Manmade Earthen Channel Section	921	
B111-02-00				
B111-00 to Genoa Red Bluff Road	578 K	Manmade Earthen Channel Section	1,749	
B111-04-00				
B104-04 to upstream end	577 Q	No channel-Replaced by storm sewer	873	
B111-05-00				
B104-04 to Genoa Red Bluff Road	577 Q	No channel–Replaced by storm sewer	1,348	
B111-06-00				
Beltway 8 to Upstream End	577 L	Manmade Concrete Lined Channel Section	1,774	
B112-00-00 (Willowsprings Bayou)				
B100-00 to B112-01	578 LG	Natural Earthen Channel Section	1,314	
B112-01 to B112-05	578 G	Natural Earthen Channel Section	4,160	
B115-05 to Chattanooga Street	578 GCD	Natural Earthen Channel Section	2,249	
Chattanooga Street to B112-02	578 D	Natural Earthen Channel Section	1,840	
B112-02 to Spencer Highway	578 D, 538 Z	Concrete Lined Natural Channel Section	1,315	
Spencer Highway to B112-03	538 Z	Manmade Concrete Lined Channel Section	4,304	
B112-03 to B112-04	538 ZV	Manmade Concrete Lined Channel Section	1,330	
B112-04 to Luella Avenue	538 U	Manmade Concrete Lined Channel Section	1,189	
Luella Ave. to Pasadena Blvd.	538 U	Manmade Concrete Lined Channel Section	1,403	
Pasadena Blvd. to Eileen Street	538 U	Manmade Concrete Lined Channel Section	1,570	
Eileen Street to B112-06	538 U	Manmade Concrete Lined Channel Section	686	
B112-06 to Center Street	538 UT	Manmade Concrete Lined Channel Section	1,230	

Reach/Location	Key Map	Description of Channel	Length (Ft.)	Detention Acreage
B112-01-00				
B112-00 to Fairmont Parkway	578 G	Manmade earthen roadside ditch in Red Bluff Road right-of-way.	3,709	
B112-02-00				
B112-00 to Plantation Street	578 D	Manmade Concrete Lined Channel Section	1,822	
Plantation to Canada Street	578 D	Manmade Earthen Channel Section	692	
Canada Street to Spencer Hwy	578 D, 538Z	Manmade Earthen Channel Section	1,529	
Spencer Hwy to south side B512-01	539 W	Manmade Earthen Channel Section	2,114	
Through B512-01	539 W	Manmade Earthen Channel Section	2,081	
North side B512-01 to Pasadena Blvd.	539 WS	Manmade Earthen Channel Section	1,910	
Pasadena Blvd. to North P Street	539 WSN	Manmade Earthen Channel Section	1,875	
North P Street to Upstream End	539 NJ	Manmade Earthen Channel Section	5,599	
B112-03-00				
B112-00 to B112-03-01	538 ZYX	Manmade Concrete Lined Channel Section	1,466	
B112-03-01 to Center Street	538 ZYX	Manmade Concrete Lined Channel Section	3,011	
B112-03-01				
B112-03 to East Lambuth Lane	538 Y	Manmade Concrete Lined Channel Section	1,330	
East Lambuth Lane to Upstream End	638 Y	Manmade Concrete Lined Channel Section	1,427	
B112-04-00				
B112-00 to West Pasadena Blvd.	538 V	Manmade Concrete Lined Channel Section	953	
West Pasadena Blvd. to East P Street	538 VU	Manmade Concrete Lined Channel Section	2,314	
East P Street to Upstream End	538 Q	Manmade Concrete Lined Channel Section	2,816	
B112-05-00				
B112-00 to Cunningham Dr.	578 G	Manmade earthen roadside ditch in Fairmont Parkway right-of-way.	2,071	
Cunningham Dr. to Center Street	578 CB	Manmade Earthen Channel Section	4,414	



Reach/Location	Key Map	Description of Channel	Length (Ft.)	Detention Acreage
B112-06-00				
B112-00 to Avenue P	538 U	Manmade Earthen Channel Section	984	
Avenue P to San Augustine	538 Q	Manmade Earthen Channel Section	1,869	
San Augustine to X Street	538 Q	Manmade Earthen Channel Section	2,272	
B113-00-00				
B100-00 to Jana Lane	578 LKE	Manmade Earthen Channel Section	8,671	
Jana to B113-01	578 E, 577 M	Manmade Earthen Channel Section	3,179	
B113-01 to Beltway 8	577 ML	Manmade Earthen Channel Section	4,474	
Beltway 8 to B113-03	577L	Manmade Earthen Channel Section	1,855	
B113-01-00				
B113-00 to upstream end	577 M	No channelReplaced by storm sewer	1,931	
B113-03-00				
B113-03 to upstream end	577 KF	No channelReplaced by storm sewer	4,871	
B114-00-00				
B100-00 to Spencer Highway	578 A, 538 W	Manmade Earthen Channel Section	1,043	
Spencer Highway to Red Bluff Road	538 W	Manmade Earthen Channel Section	2,025	
Red Bluff Road to Glenwood Avenue	538 X	Manmade Earthen Channel Section	914	
Glenwood Avenue to B114-02	538 XT	Manmade Earthen Channel Section	3,587	
B114-01-00				
B114-00 to Red Bluff Road	538 TS	Manmade Earthen Channel Section	3,329	
B114-02-00				
B114-00 to upstream end	538 T	Manmade Earthen Channel Section	682	
B115-00-00				
B100-00 to Jana Lane	578 A	Natural Earthen Channel Section	2,735	
Jana Lane to B115-01	578 A, 577 D		2,861	



Reach/Location	Key Map	Description of Channel	Length (Ft.)	Detention Acreage
B115-01 to B115-03	577 D		627	
B115-03 to Beltway 8	577 D		1,967	
Beltway 8 to B115-02	577 DC	Manmade Earthen Channel Section	1,913	
B115-02 to Upstream End	577 G	Concrete Lined Manmade Channel Section	758	
B115-01-00				
B115-00 to Beltway 8	577 D	Manmade Earthen Channel Section	1,929	
Beltway 8 to Pansy Street	577 DC	Concrete lined channel adjacent to Old Vista in roadway right-of-way	2,169	
Pansy to Crepe Myrtle Street	577 C	Manmade Earthen Channel Section	3,105	
Crepe Myrtle Street to Spencer Highwa	y 577 C	No channelReplaced by storm sewer	1,794	
B115-02-00				
B115-00 to Pansy Street	577 G	Manmade Earthen Channel Section	763	
Pansy Street to Colombia Drive	577 G	Manmade Earthen Channel Section	2,729	
Colombia Drive to Upstream End	577 C	Manmade Earthen Channel Section	2,713	
B115-03-00				
B115-00 to Pineneedle Street	577 D	Manmade Earthen Channel Section	869	
B116-00-00				
B100-00 to Heathfield Street	578 FE	Manmade Earthen Channel Section	3,290	
B117-00-00	577 D, 537 Z	No longer a ditch, within B500-01 basin.	1,473	
B204-04-00				
B104-00 to B104-04	618 A, 578 W	Manmade Earthen Channel Section	1,442	
B500-01-00 (Spencer Highway Basin)				
On B100-00 d/s of Spencer Highway	537 Z, 577 D			43 acre site
B500-02-00 (Fairmont Parkway Basin)				
On B100-00 u/s Fairmont Parkway	578 BF			45 acre site
B500-04-00 (Red Bluff Road Basin)				
On B100-00 at confluence w/ B114-00	538 W, 578 A			85 acre site
B504-01-00				
On B104-04 d/s Ellington Field	577 V, 578 S			36 acres
B504-02-00				
On B104-04 u/s Clear Lake City Blvd.	578 W			
B504-03-00				
On Clear Lake City Blvd at El Dorado	578 X			16 acres
B504-04-00	5			
On B104-00 near Space Center Blvd.	617 D			18 acres
B512-01-00 (Underwood Road Basin)				
On B112-02 u/s Spencer Highway	538 Z, 539 W			80 acre site
B513-01-00	570 II/			
On B113-00 at Baywood Subd.	578 JK	Developer basin in Baywood Subdivision.		
B513-02-00 (Baywood Basin)	570 117			
On B100 at confluence w/ B113-00	578 LK			135 acre site
B513-03-00 (Anthony Road Basin)				40-
On B113-00 d/s Beltway 8	577 LM			125 acre site
B516-01-00				

Appendix I. Existing Water Quality Outreach Efforts

Water Quality Promotional Materials

- Armand Bayou Watershed roadside signs
 Houston-Galveston Area Council will place roadside watershed signs in the area. The basic sign design approved, funds were made available and sites for sign placement were chosen.
- Armand Bayou Watershed brochure
 Tri-fold brochure highlighting the watershed and some of its more prominent features and threats. Online at: http://www.h-gac.com/ (Type "Armand Bayou" into search box at upper right, should be the first link that comes up, but check to make sure it has 8818 in name. Opens very slowly.)
- Loop trail brochure
 Self-guided driving trail in and around Galveston Bay. The
 Galveston Bay Foundation received a grant from the Galveston
 Bay Estuary Program to develop a brochure of a driving self-tour
 of the many wonders of the Galveston Bay Estuary. (http://
 galvbay.org/)
- "Clean Water Clear Choice"
 Extensive outreach campaign, complete with logo, canvas bags, folders with pamphlets, magnets, etc. (http://www.cleanwaterclearchoice.org/)
- "Pasadena, Coastal City"
 Series of 12 x 30 minute videos highlighting water quality and Armand Bayou, airing monthly on local access cable TV; available to other cities for use as well. (http://www.ci.pasadena.tx.us/news.htm#TV62)
- No Dumping video
 Ten-minute video, volunteers take to 3rd to 5th grade classes.
- Construction fact sheet (pending)
 One-page fact sheet, for building permit applicants.
- Construction Site Best Management Practices manual (pending)
 - Developed by a local Construction BMP Alliance. Being printed by Texas Cooperative Extension/Texas Sea Grant on a grant form the Galveston Bay Estuary Program (www.urbannature.org)
- Landscape regulation / education
 Code enforcement officers stop landscapers and yard maintenance personnel when they see them blowing grass clippings into the curb drains.
- WaterSmart Landscaping brochures
 Brochures that explain the benefits both environmental and personal of proper plant selection and maintenance.

- http://www.urban-nature.org/publications/pef/WS-organicLawnCare.pdf http://www.urban-nature.org/publications/pef/WS-WatersmartBrochure.pdf
- Children's art calendar
 Fifth graders artistically incorporate important Bay facts and dates in a popular calendar distributed to area residents, decision-makers and supporters.
- TCEQ water quality programs, efforts, and activities
 http://www.tceq.state.tx.us/AC/nav/eq/eq_water.html
 Refer to TCEQ publications list: http://www.tnrcc.state.tx.us/admin/topdoc/ or http://www.tnrcc.state.tx.us/cgi-bin/exec/publications.pl
- Websites, newsletters, etc.

 Most organizations have websites with a wealth of information available. Organizations with members (such as nonprofits and homeowners' associations), municipalities, and others, such as water districts, have newsletters that are mailed out and often
- Teacher Tool Kit http://www.tpwd.state.tx.us/edu/teacher. phtml

posted online.

 Wildlife Posters and Fact Sheets - http://www.tpwd.state.tx.us/ edu/posters.phtml

Workshops and Classroom Activities about Water Quality and Watersheds

- Master Naturalists
 Intensive several-month week training educates people about the ecology of the area and then creates a network of volunteers for various ecological restoration projects.

 http://www.tpwd.state.tx.us/nature/volunteer/txmasnat/
- Master Gardeners
 Intensive several-month training educates people about the proper planting and care of landscapes and yards. http://aggie-horticulture.tamu.edu/mastergd/mg.html
- Collaborative education workshop (pending)

 The groups are unalling to good instead and and are all a

The groups are working to coordinate awareness and distribution of water quality and stormwater educational materials.

Water-related eco-classes
 Classes for students from K-12 (depending on course): Water
 Water Everywhere, Night / dawn/ sunset boat rides, Night hikes,
 Pond Pal classes, Bayou Studies, EcoCamp, self-guided trail with
 activity packets, Nature Discovery Classes, etc.—may include
 dipnet, seine, microscope, talks from staff/volunteers, etc.

Bay Ambassadors

Galveston Bay Foundation trains volunteers speak to students at their schools to talk about water quality and relationship to Galveston Bay. (ww.gbf.org)

• "Estuaries Live"

25 September 2003, out of ABNC—Students and educators from around the country log in for live interaction with experts on estuaries, watersheds, and water quality. (http://www.estuarylive.org/)

WaterSmart Landscaping Workshop

One-day workshop and plant sale, offering a multitude of talks about various topics related to smart gardening. (http://www.watersmart.cc/)

Galveston Bay Yards and Neighbors Program

Community based education program educates homeowners on "Bay Friendly" home and lawn care practices which help reduce excess use of potential non-point source pollutants that may end up in Galveston Bay. (http://aggie-horticulture.tamu.edu/galveston/galveston_bay_yards_&_neighbors.htm)

San Jacinto Marsh Restoration Project

The San Jacinto Battleground State Historical Park preserve is the oldest and most visited state park in Texas and the site of the Marsh Restoration Project. It serves as a centerpiece of natural history training for teachers of K - 6 children. (http://www.eih.uh.edu/education/sjmp.htm)

Science of Galveston Bay

Interactive lesson plans show teachers and representatives of local parks and recreation departments how to integrate information about the Bay into their curricula and programs.

Brown bag lunch lectures

The Environmental Institute of Houston offers bring-your-own lunch lectures, by a variety of guest speakers, about local environmental issues.

 Citizens' Advisory Panels (CAPs) / Citizens' Advisory Councils (CACs)

Created to encourage dialogue between chemical plant owners/operators and local neighborhood representatives, CAPs and CACs generally discuss local issues of concern, including environmental threats.

• Hunter, Boater and Angler Education

Hunter education teaches hunting safety, skills and responsibility. The Texas Boater Education Program stresses boating safety and responsibility. Angling instructors provide several levels of angler training.

Outdoor Kids

Outdoor Kids is a self-paced program encouraging young people to experience firsthand the natural, cultural and recreational resources of Texas under the guidance of an adult leader-for instance, a Scout troop leader, a teacher, or a parent.

Project Wild

Project WILD/Aquatic WILD is 'Wildlife in Learning Design" - a Kindergarten - 12th grade environmental and conservation education program emphasizing awareness, appreciation and understanding of wildlife and natural resources.

Community Outdoor Outreach Program
 Builds relationships with non-traditional constituencies who have been underrepresented in Texas Parks & Wildlife activities

and programsMaster Naturalists

Intensive several-month training educates people about the ecology of the area and then creates a network of volunteers for various ecological restoration projects. (http://www.tpwd.state.tx.us/nature/volunteer/txmasnat/)

Texas Nature Trackers

Texas Nature Trackers, associated with the Texas Master Naturalist Program, is a citizen science monitoring effort designed to involve volunteers of all ages and interest levels in gathering scientific data on species of concern in Texas through experiential learning.

- Teacher Tool Kit (http://www.tpwd.state.tx.us/edu/teacher. phtml)
- Wildlife Posters and Fact Sheets (http://www.tpwd.state.tx.us/edu/posters.phtml)
- Becoming an Outdoors Woman

Provides an atmosphere where women feel comfortable learning new skills associated with hunting, fishing, and other outdoor activities, in a supportive and non-threatening environment.

Wildscapes

Texas Wildscapes is a habitat restoration plan for rural and urban areas. Texas Wildscapes are small habitats that provide the essential ingredients for a variety of wildlife-food, water, shelter, and space. This is done by planting and maintaining native vegetation, installing birdbaths and ponds and creating structure. http://www.tpwd.state.tx.us/nature/wildscapes/

Private Lands and Habitat Enhancement

The goal of the Private Lands and Habitat Program is to provide expertise to land managers in the preservation and development of wildlife habitat and the proper management of the various wildlife populations which utilize that habitat. (http://www.tpwd.state.tx.us/conserve/private_lands/)

- Landowner Incentive Program
- Incentive programs to assist private landowners in protecting and managing rare species can have a direct and positive impact on their conservation. It is the goal of this program to provide financial incentives that encourage landowners to help conserve rare species. (http://www.tpwd.state.tx.us/conserve/ lip/)

Appendix J. Water Quality Outreach Efforts, by Jurisdiction/Organization

This is a list of many, but not all, of the water-related outreach provided by organizations serving the Armand Bayou area.

TCEQ

 TCEQ water quality programs, efforts, and activities— Lead organization: TCEQ (http://www.tceq.state.tx.us/AC/nav/eq/eq_water.html)

GBEP

- Model Phase II Storm Water Management Program
 Manual containing a model storm water management
 program for use by entities subject to Phase II of the Storm
 Water regulations. (http://www.gbep.state.tx.us)
- "Estuary Live"
 25 September 2003—Students and educators from around the country log in for live interaction with experts on estuaries, watersheds, and water quality.
 (http://www.estuarylive.org)

GBIC

Records Collection

With funding from both TCEQ and TGLO, maintains a collection of documents, maps, and electronic records of activities within Galveston Bay.

Bibliography

Most documents in this appendix are held by GBIC, and can be located by using the Galveston Bay Bibliography (http://gbic.tamug.edu.icx.html), Materials are available for review in-house and by request for inter-library lending.

TPWD

- See http://www.tpwd.state.tx.us/edu/
- See http://www.tpwd.state.tx.us/conserve/
- See http://www.tpwd.state.tx.us/grants/

• Hunter, Boater and Angler Education

Hunter education teaches hunting safety, skills and responsibility. The Texas Boater Education Program stresses boating safety and responsibility. Angling instructors provide several levels of angler training.

Outdoor Kids

Outdoor Kids is a self-paced program encouraging young people to experience firsthand the natural, cultural and recreational resources of Texas under the guidance of an adult leader--for instance, a Scout troop leader, a teacher, or a parent.

Project Wild

Project WILD/Aquatic WILD is 'Wildlife in Learning Design" - a Kindergarten - 12th grade environmental and conservation education program emphasizing awareness, appreciation and understanding of wildlife and natural resources.

Community Outdoor Outreach Program

Builds relationships with non-traditional constituencies who have been underrepresented in Texas Parks & Wildlife activities and programs

Master Naturalists

Intensive several-month training educates people about the ecology of the area and then creates a network of volunteers for various ecological restoration projects. http://www.tpwd.state.tx.us/nature/volunteer/txmasnat/.

Texas Nature Trackers

Texas Nature Trackers, associated with the Texas Master Naturalist Program, is a citizen science monitoring effort designed to involve volunteers of all ages and interest levels in gathering scientific data on species of concern in Texas through experiential learning.

- Teacher Tool Kit (http://www.tpwd.state.tx.us/edu/ teacher.phtml)
- Wildlife Posters and Fact Sheets (http://www.tpwd.state. tx.us/edu/posters.phtml)

• Becoming an Outdoors Woman

Provides an atmosphere where women feel comfortable learning new skills associated with hunting, fishing, and other outdoor activities, in a supportive and non-threatening environment.

Wildscapes

Texas Wildscapes is a habitat restoration plan for rural and urban areas. Texas Wildscapes are small habitats that provide the essential ingredients for a variety of wildlife-food, water, shelter, and space. This is done by planting and maintaining native vegetation, installing birdbaths and ponds and creating structure. (http://www.tpwd.state.tx.us/nature/wildscapes/)

Private Lands and Habitat Enhancement

The goal of the Private Lands and Habitat Program is to provide expertise to land managers in the preservation and development of wildlife habitat and the proper management of the various wildlife populations that utilize

that habitat. (http://www.tpwd.state.tx.us/conserve/private_lands/)

Landowner Incentive Program

Incentive programs to assist private landowners in protecting and managing rare species can have a direct and positive impact on their conservation. It is the goal of this program to provide financial incentives that encourage landowners to help conserve rare species. (http://www.tpwd.state.tx.us/conserve/lip/)

HGAC

Armand Bayou watershed road signs

The basic sign design approved, funds were made available and sites for sign placement were chosen.

Armand Bayou watershed brochure

Tri-fold brochure highlighting the basin and its more prominent features and threats. (http://www.h-gac.com/NR/rdonlyres/e572zaazuvi2mxyfaltdrfzrqpq6evscrw5myyjdp5wdku5ry54dk5j6cui5lsxvkwnw2wkmb5blt3yclkzwmyic6ka/ArmBay WS08818.pdf)

Texas Watch

Volunteers trained to take water quality monitoring data and report it regularly; data compiled and available via online database.

TCE / TSG

Master Naturalists

Intensive several-month training educates people about the ecology of the area and then creates a network of volunteers for various ecological restoration projects. (http://www.tpwd.state.tx.us/nature/volunteer/txmasnat/)

• Master Gardeners

Intensive several-month training educates people about the proper planting and care of landscapes and yards.

(http://aggie-horticulture.tamu.edu/mastergd/mg.html)

Galveston Bay Yards and Neighbors Program

Community based education program educates homeowners on "Bay Friendly" home and lawn care practices which help reduce excess use of potential nonpoint source pollutants that may end up in Galveston Bay.

TCWP

Armand Bayou Watershed Working Group

Citizens, businesses, and governmental representatives are all invited to participate in the Working Group and its activities to improve and maintain the health of the Armand Bayou watershed. (http://www.ArmandBayou.org)

WaterSmart landscaping

Teaching, demonstrating, and encouraging landscaping plants selected for their water and maintenance requirements. Brochures that explain the benefits—both

environmental and personal—of proper plant selection and maintenance.

(http://www.urban-nature.org/publications/pdf/WS-organicLawnCare.pdf)

(http://www.urban-nature.org/publications/pdf/WS-WatersmartBrochure.pdf)

Harris County

"Clean Water Clear Choice"

Houston and Harris County, both Phase I entities, joined forces to create this extensive outreach campaign, through television, radio, and print media logo, canvas bags, folders with pamphlets, magnets, etc. (http://www.cleanwaterclearchoice.org/)

Collaborative education workshop (pending)

The groups are working to coordinate awareness and distribution of water quality and stormwater educational materials.

Deer Park

Interactive web site

Citizens can observe news worthy items and report anomalies for City investigation. (http://www.ci.deer-park.tx.us/)

Quarterly City newsletter

Activity opportunities, mailed to each residential address listed in the City Limits for a water meter; also available through City Hall and the Community Center.

• Phase II Stormwater Program (pending)

In process of developing Stormwater Management program.

Recycling program

Receptacles and/or regularly scheduled neighborhood collection are provided for residents for the disposal of waste oils, as well as recycling bins for plastic, glass, paper waste, etc.

• Household hazardous waste collection

Annual Household Hazardous Waste Day observance provides opportunities to properly dispose of / recycle these products.

Used motor oil collection

City provides neighborhood collection of used motor oil and filters for recycling twice a week.

• New construction regulation / education

Building Inspectors require silt fencing at all job sites to help prevent dirt, sand and other debris from entering storm drains.

Landscape regulation / education

Code enforcement officers stop landscapers and yard care people when they see them blowing grass clippings into the curb drains.

Houston

"Clean Water Clear Choice"

Houston and Harris County, both Phase I entities, joined forces to create this extensive outreach campaign, through television, radio, and print media logo, canvas bags, folders with pamphlets, magnets, etc. (http://www.cleanwaterclearchoice.org/)

Collaborative education workshop (pending)

The groups are working to coordinate awareness and distribution of water quality and stormwater educational materials.

WaterWise landscaping

Booklet on water-conserving techniques for the homeowner.

La Porte

• Phase II Stormwater Program (pending)

In process of developing Storm Water Management program.

Recycling program

Receptacles are provided for residents for the disposal of waste oils as well as recycling bins for plastic, glass, paper waste, etc.

Pretreatment program- commercial vehicle equipment washing

City does not allow unauthorized discharges to ditches and/or storm from washing activities at commercial facilities. Wash water is directed to sanitary sewer system.

• Interactive web site

Citizens can observe news worth items and report anomalies for City investigation. (http://www.ci.la-porte.tx.us)

New construction regulation / education

Building Inspectors require silt fencing at all job sites to help prevent dirt, sand and other debris from entering storm drains.

Landscaped regulation / education

Code Enforcement prevents landscapers and yard care crews from blowing grass clippings into the streets and drains if seen.

Community service

Community Service hours are used to clean streets, parks curbs, ditches, and the beach areas.

Ditch cleaning

City employees regularly mow and clean debris out of ditches to prevent solids and pollutants from entering waterways and to improve drainage.

Pasadena

"Pasadena, Coastal City"

Series of 12 x 30 minute videos highlighting water quality

and Armand Bayou, airing monthly on local access cable tv; available to other cities for use as well.

• Phase I Stormwater Program

Currently in its second iteration of the 5-year stormwater management plan.

No Dumping video

Ten-minute video, volunteers take to 3-5th grade classes.

Stormwater marker buttons

Students affix these markers to storm drains in neighborhood, alerting citizens that the water flows directly—untreated—to the bayous and bay.

• Ditch cleaning and associated outreach

In conjunction with the "ditch" clearing effort, city employees place door hangers on each house adjacent to a cleaned ditch, informing folks that the water flows to Galveston Bay, that they are the stewards, and asking them to look out for pollutants.

• Construction fact sheet (pending)

One-page fact sheet, for building permit applicants.

Landscape regulation / education

Code enforcement officers stop landscapers and yard care people when they see them blowing grass clippings into the curb drains.

Household hazardous waste (HHW) pick-up

City curb-side pick-up of HHW; residents call city to schedule pick-up. Keeps HHW out of landfills and waterways.

• Clean Streets (community service)

Community service hours are used to clean streets, curbs, and roadside ditches of "floatables" and other trash.

• City newsletter

Newsletter, providing activity opporunities, is distributed to residents. Copies are available through City Hall and the Community Center.

Recycling

Receptacles and scheduled pick-up provided by the city. By collecting and reusing used materials, the amount of waste materials that go into the landfills, streets, sewers, and waterways.

GBF

Armand Bayou watershed road signs

Basic sign design approved, funds were available, sites for sign placement chosen.

Drive and Discover Trail

Self-guided driving trail in and around Galveston Bay.

Marsh Mania

Volunteers replant native marsh plants to reclaim lost marsh lands in the Galveston Bay region.

Trash Bash

Volunteer opportunity to get out and clean the rivers/bayous/bay/lakes and floodways of trash and debris. (http://www.trashbash.org/)

Science of Galveston Bay

Interactive workshops show teachers and representatives of local parks and recreation departments how to integrate information about the Bay into their curricula and programs.

Bay Ambassadors

Volunteers speak to students at their schools to talk about water quality.

Armand Bayou monitors (pending)

Group wants to watch Armand Bayou specifically, monitor survival and growth of Marsh Mania replanting efforts.

· Children's art calendar

Fifth graders artistically incorporate important Bay facts and dates in a popular calendar distributed to area residents, decision-makers. and supporters.

Galveston Bay Expeditions

Participants walk, paddle in canoes, or ride aboard Bay Ranger to explore one of several sites around the Bay, learning about habitat, uses and history.

Newsletter

Quarterly newsletter, providing activity opportunities, is mailed to members, supporters, and local decision-makers.

ABNC

Water-related eco-classes

Classes for students from K-12 (depending on course):

- Water Water Everywhere
- Nature Discovery Classes
- Night / dawn / sunset boat rides
- Night hikes
- Pond Pal classes
- Bayou Studies
- EcoCamp
- Self-guided trail with activity packets

May include dipnet, seine, microscope, talks from staff/volunteers, etc.

Marsh Mania

Volunteers replant native marsh plants to reclaim lost marsh lands in the Galveston Bay region.

Trash Bash

Volunteer opportunity to get out and clean the rivers/bayous/bay/lakes and floodways of trash and debris.

EIH

110

Texas State Envirothon

The Envirothon is the largest high school environmental

competition, open to any high school student (grades 9 - 12). The Envirothon is an integrated educational experience that will enhance your students' knowledge and environmental literacy.

(http://www.envirothon.org)

Schoolyard habitats

Schools build backyard habitat sites and learn how the various animals use them. These experiences also provide many resources to teachers who want to use the outdoors as a context for learning.

Brown bag lunch lectures

Bring-your-own lunch lectures, by a variety of guest speakers, about local environmental issues.

San Jacinto marsh project

The San Jacinto Battleground State Historical Park preserve is the oldest and most visited state park in Texas and the site of the Marsh Restoration Project. It serves as a centerpiece of natural history training for teachers of K - 6 children.

(http://www.eih.uh.edu/education/workshops.htm)

Other

Community Advisory Panels (CAPs) / Citizens' Advisory Councils (CACs)

Created to encourage dialogue between chemical plant owners/operators and local neighborhood representatives, CAPs and CACs generally discuss local issues of concern, including environmental threats.



Appendix K. Public Parks in the Watershed

Parks	Park Name	Map No.	Jurisdiction	Address	City	Acres
Special Use	Armand Bayou Nature Preserve	1	Harris Co.	8500 Bay Area Blvd.	Pasadena	2293
Linear	Bay Area Hike & Bike Trail	2	Harris Co.			
Community	Bay Area Park	3	Harris Co.	7500 Bay Area Blvd.	Pasadena	53
N/A	Bayou Bend Park	4	Deer Park		Deer Park	8
Neighborhood	Bliss Meadows Park	5	Pasadena	5900 S. Meadow Dr.	Pasadena	4
Pocket	Bramley Park	6	Pasadena	6500 Bramley	Pasadena	2
Community	Brookglen Park	7	LaPorte	3324 Somerton	LaPorte	4
N/A	Brownwind Park	8	Deer Park	3901 Brownwind	Deer Park	3
Linear	Clear Lake Hike & Bike Trail	9	Houston	Bay Area Blvd./ El Dorado	Houston	
Regional	Clear Lake (Sylvan Rodriquez)	10	Houston	1201 Clear Lake Blvd.	Houston	112
Community	Clear Lake Park North	11	Harris Co.	5000 NASA Pkwy	Taylor Lake Village	43
Neighborhood	Clear Lake Park South	12	Harris Co.	5001 NASA Pkwy	Taylor Lake Village	16
Neighborhood	Creekmont	13	LaPorte	700 Willow Creek	LaPorte	3
Community	Dads Club Sports Park	14	Harris Co.	14500 Village Evergreen	Houston	35
N/A	Dow Park	15	Deer Park	610 E. San Augustine	Deer Park	40
Regional	Fairmont Park	16	LaPorte	3540 Farrington	LaPorte	15
Pocket	Ghana Play Lot	17	Pasadena	6146 Ghana	Pasadena	1
Neighborhood	Glen Meadows Park	18	LaPorte	801 Valley Brook	LaPorte	8
Neighborhood	Holly Bay Court	19	Pasadena	7102 Crenshaw	Pasadena	11
Regional	Lomax Park	20	LaPorte	1508 Lomax School Rd.	LaPorte	9
N/A	Monroe Park	21	Deer Park	1560 Monroe St.	Deer Park	2
Regional	Northwest Park	22	LaPorte	10210 N. P St.	LaPorte	20
Pocket	Olson Park	23	Pasadena	7300 Olson Rd.	Pasadena	<1
N/A	Park Meadows	24	Deer Park	1414 S. Parkway	Deer Park	6
Pocket	Parkgate North Park	25	Pasadena	3900 Zuni Trail	Pasadena	1
Undeveloped	Parkside Park	26	Deer Park	Somerset Ln.	Deer Park	1
N/A	Parkview Park	27	Deer Park	1109 Brookhollow	Deer Park	1
Regional	Roy D. "Kipper" Mease Park	28	Harris Co.	10700 Red Bluff Rd.	Pasadena	297
Undeveloped	Space Center Blvd. Wetlands	29	Harris Co.			24
Undeveloped	Spenwick Park	30	LaPorte	19225 Carlow	LaPorte	0.32
Undeveloped	Westside Park	31	LaPorte	3600 Canado Rd.	LaPorte	34
Neighborhood	Williams Park	32	Houston	15000 McConn St.	Houston	1
Undeveloped	Yellowstone Park	33	Pasadena	4800 Yellowstone Dr.	Pasadena	4
						3051.32



Not Available

undeveloped undeveloped undeveloped

undeveloped

restrooms, 3 softball fields

indoor pool, rec. center

Appendix L. Planning Criteria Matrix

				Policy	Policy and Flood Plain Management	in Manager	nent
County	Flood Plain	Design Manual Used	Flood Plain	Flood	Storm	NFIP	Detention
	Administrator /		Resolutions/Ordinances	Control Master Plan	Sewer Master Plan		Policy
(1)	(2)	(3)	(4)	(5)	(9)	<u>E</u>	(8)
Harris	City of Houston	City of Houston	Code of Ordinances: Ch. 19	Ž	Yes	Yes	Yes
Fort Bend & Brazoria & Harris	City of Pearland	City of Pearland Criteria Manual / Brazoria Drainage District #4	Ordinance 532-2; Resolution R2003-49	Xes		Yes	Yes
Brazoria	City of Brookside Village	Brazoria Drainage District #4	Ordinance 90-3-99	ž		Yes	Yes
Galveston & Harris	City of Friendswood	City of Friendswood /Galveston County Consolidation Drainage District	Code of Ordinances: Ch. 34	Š	Yes	Xes	Yes
Galveston	City of League City	City of League City	Code of Ordinances: Ch. 50; Ordinance 99-61	Yes	Yes	Yes	No Impact
Harris	City of Webster	City of Houston	Code of Ordinances: Ch. 42	Yes		Yes	Yes
Harris	City of Nassau Bay	City of Houston	Code of Ordinances: Ch. 8	Yes		Yes	ž
Harris	City of El Lago		Code of Ordinances: Ch. 7	ž		Yes	Ž
Harris	City of Taylor Lake Village		Ordinances 89-293, 87-260, & 97-386	Ž		Yes	ž
Galveston	City of Clear Lake Shores		Code of Ordinances: Ch. 15.36 & Ch. 15.28	ž		yes	ž
Galveston	City of Kemah		Ordinance 11-99	Ž		Yes	ž
Harris	City of Seabrook	Harris County Flood Control District	Code of Ordinances: Ch. 38	ž		Yes	ž
Harris	City of Shore Acres		Ordinance 2001-18	Yes		Yes	ž
Harris	City of Deer Park		Code of Ordinances: Ch. 10; Ordinance No. 2459			Yes	Yes
Harris	City of LaPorte	Public Improvements Criteria Manual (Resolution 99-31) / Harris County Flood Control District	Resolution 99-31; Code of Ordinances: Ch. 94	Xes		Yes	Yes
Harris	City of Pasadena	City of Pasadena (in progress)	Code of Ordinances: Ch. 9; Ordinance 2000-58; Ordinance 95-253; Emergency Management Plan	Yes		Yes	Yes
Fort Bend	Fort Bend County	Fort Bend County Drainage District	Regulations for Floodplain Management	Yes		Yes	Yes
Brazoria	Brazoria County	Brazoria Drainage District No. 4	Building Regulations	Yes		Yes	Yes
Galveston	Galveston County	Subdivision Design Manual	Hood Plain Regulations	Yes		Yes	Yes (1)
Harris	Harris County	Harris County Flood Control District	Regulations for Floodplain Management	Yes		Yes	%
(1) if impacts tributary to Clear Creek watershed	r Creek watershed						

		0		i	(ı	
Detention Outfall Storm Frequency	Regional Detention	CRS Rating	Minimum Slab Elev. above 100- yr Flood Levels	Flood Plain Storage Compensation	Conveyance Mitigation	Frequency	Rainfall Source
6)	(10)	(11)	(12)	(13)	(14)	(15)	(16)
100-YR / Storm Sewer Capacity	°Z	∞	12″	Yes	Yes	2-YR	City of Houston
3-, 10-, 100-YR	Yes (2)		12″	Yes	Yes	3-yR	City of Pearland
10- & 100-YR	Ŷ		12″	Yes	Yes	3-YR	BDD4
5-, 25-, 100-YR	Ŷ	2	24"	Yes	Yes	5-YR	TxDOT
≨	Ŷ	0	18″	Yes	Yes	2-YR	City of Houston
100-YR	2		12"	Yes	Yes	2-YR	City of Houston
₹Z	Ž	∞	24"	Yes	Yes	2-YR	City of Houston
_	2		,,0	ž	/es	₹	
_	2	∞	14' (above sea level)	ž	/es	₹	
_	2		,,0	Yes	Yes	₹	
₹Z	2	2	18″	Yes	Yes	₹	
_	2	6	,,0	Yes	Yes	2-YR	City of Houston
_	2		12″	Yes	Yes	₹	
100-YR		0	,,0	Yes	/es		
100-YR	2	∞	12″	Yes	Yes	3-YR	City of La Porte
100-YR	2		12″	Yes	Yes	3-YR	City of Pasadena
100-YR	Ž		12"	Yes	Yes	2-YR	Fort Bend Co.
10- & 100- YR	yes		,,0	Yes	Yes	3-YR	BDD4
100-YR	ž		,,0	Yes	Yes	2-YR	Galveston Co.
10-, 100-YR	Yes	8 (3)	18″	Yes	\ Ses	9.YR	City of Houston

⁽²⁾ City of Pearland sells detention capacity for \$7,500/ac-ft. (3) Unofficial rating

	Detention	Policy			(8)	Yes	Yes	Yes		Yes
+	원				()					
ain Managemen	Storm	Sewer	Master	Plan	9					
Policy and Flood Plain Management	Flood	Control	Master	Plan	(5)	Yes	Yes	Yes	Yes	Ž
	Flood Plain	Resolutions/Ordinances			(4)					
	Design Manual Used				(3)	Fort Bend County Drainage District	Brazoria Drainage District No. 4	Brazoria County Conservation and Reclamation District No. 3	Galveston County Consolidation Yes Drainage District	Hamis County Rood Control District
	Drainage District				(2)	Fort Bend County Drainage District	Brazonia Drainage District No. 4	Brazoria County Conservation and Reclamation District No. 3	Galveston County Consolidation Drainage District	Hamis County Flood Control District
	County				Ξ	Fort Bend	Brazoria	Brazoria	Galveston	Hamis

r Design	Rainfall	Source	(16)			BDD4					
Storm Sewer Design	Frequency		(15)	2-YR	3-YR	5-YR		5-YR		2-YR	
	Hood Plain Conveyance	Mitigation	(14)	Yes	Yes	Yes		Yes		Yes	
	Flood Plain	Storage	(13)	Yes	Yes	Yes		Yes		Yes	
Policy and Flood Plain Management, cont'd.	Minimum Slab	above 100-yr	100d Levels (12)	12" (above pending)	Ž	₹		,,0		₹	
d Flood Plain Mai	CRS Rating		(11)								
Policy and	Regional	Detention	(10)	Ž	Ŝ	yes		Yes		Yes	
	Detention Outfall	Storm Frequency	(6)	100-YR	10- & 100-YR	100-YR		25- & 100-YR		100-YR	
	Drainage District		(2)	Fort Bend County Drainage District	Brazoria Drainage District No. 4	Brazoria County Conservation	and Reclamation District No. 3	Galveston County Consolidation	Drainage District	Harris County Rood Control District	
	County		(1)	Fort Bend	Brazoria	Brazoria		Galveston		Harris	

Appendix M. Other Resources

A. Habitat

Wetlands Web. Texas Parks and Wildlife Department Website. (http://www.tpwd.state.tx.us/wetlands/)

B. Water Quality

Environmental Inventory of the Armand Bayou Coastal Preserve, March 1991 (Galveston Bay National Estuary Program Publication GBNEP-8) (http://gbep.tamug.edu/gbeppubs/8/gbnep-8.html)

Regulatory Survey for the Armand Bayou Coastal Preserve, March 1991 (Galveston Bay National Estuary Program Publication GBNEP-10) (http://gbep.tamug.edu/gbeppubs/10/gbnep-10.html)

GBNEP-13 (http://gbep.tamug.edu/gbeppubs/13/gbnep-13.html)

Galveston Bay

State of the Bay, 1994 (GBEP) (http://gbep.tamug.edu/gbeppubs/44/gbnep-44.html)

State of the Bay, 2002 (GBEP) (http://gbep.tamug.edu/sobdoc/sob2/sob2page.html)

Galveston Bay Plan (GBEP) (http://gbep.tamug.edu/gbeppubs/49/gbnep-49.html)

The State of Galveston Bay (TCEQ), Fall 2002 (http://www.tnrcc.state.tx.us/admin/topdoc/pd/020/02-04/galvestonbay.html)

Galveston Bay Wetland Inventory Map (USGS) (http://gulfsci.usgs.gov/galveston/index.html)

Harris County

Watershed Bioassessment Project, including links to raw data (HGAC) (http://tx.usgs.gov/hgac/index.html)

Texas

Water Data for Texas (http://tx.waterdata.usgs.gov/nwis)

Draft: Texas 303(d) list, 2002 (TCEQ) (http://www.tnrcc.state.tx.us/water/quality/02_twqmar/02_categories/02_303d.pdf) scroll down to Sections 1113 and 1113A (pg. 30) for Armand Bayou

C. Flooding and Stormwater Management

Harris County Flood Control district: (http://www.hcfcd.org)

D. Public Outreach

Environmental Education Curricula

- Project WET (http://www.projectwet.org/)
- Project Learning Tree (http://www.plt.org/)
- Project WILD, especially Advanced WILD (Aquatics) (http://www.projectwild.org/)

- WET in the City (http://www.wetcity.org/)
- Programs such as North Carolina's Environmental Education Learning Experience (EELE), where each state park develops, produces, and implements its own environmental education curriculum based on the natural resources in and around the park itself.

Selected list of organizations and resources for materials, lessons, and information

EPA's watershed resources: (http://www.epa.gov/owow/) watershed/ (within the EPA's Office of Wetlands, Oceans, and Watersheds: (http://www.epa.gov/owow/); and (http://www.epa.gov/owow/nps/kids/)

OWOW not only provides a network of watershed groups from throughout the nation, but it also contains information on individual watersheds and river basins, establishing collaborative planning groups, upcoming or past events, grants and funding opportunities, and its watershed academy.

Know Your Watershed: (http://www.ctic.purdue.edu/KYW)

Housed at Purdue University, KYW has an extensive website that provides quizzes, fact sheets, basic talking points, technical manuals, a calendar of events, and more for watershed-based education and outreach. In addition it provides extensive networks to other, more established groups.

American Clean Water Foundation: (http://www.acwf.org/)
"Not-for-profit, Washington, DC, based organization that
specializes in outreach and education services on clean water
issues"

Water Education Federation: (http://www.wef.org/)
WEF provides lesson papers, plans, brochures, pamphlets,
sliding informational wheels, and more about water and waterrelated issues.

American Rivers: (http://www.americanrivers.org/)
"nonprofit conservation organization dedicated to protecting and restoring rivers nationwide."

Rivers Network: (http://www.rivernetwork.org/)

"Helping people understand, preserve, and restore rivers and their watersheds."

Center for Watershed Protection: (http://www.cwp.org/)

A non-profit 501(c)3 corporation, The Center, drawing from its broad experience with watershed groups throughout the country, has services ranging from case studies to consulting services and partnering opportunities, to its own watershed institute.

Envirothon: (http://envirothon.org/)
Shepherded by the National Association of Conservation

Districts in League City, TX, Envirothon highlight aquatics as one of the 5 topics taught to and mastered by middle and high school students.

North American Association of Environmental Educators: (http://www.naaee.org)

"Promoting a healthy, sustainable environment through education."

Council on Environmental Education: (http://www.c-ee.org/)

Based here in Houston, CEE is a 501(c)3 non-profit educational organization "to provide environmental education programs and services that promote stewardship of the environment and further the capacity of learners to make informed decisions."

Water Stormwater Habitat Education Development (WaterSHED):

(http://fcgov.com/utilities/watershed.php)

This environmental education curriculum in Fort Collins County, Colorado, is funded by 1% of the stormwater utility fee, annual budget ranging from \$50-70,000. These funds support a full-time educator/coordinator, produce and distribute materials, and otherwise provide information to the general public.

Know your Watershed Address: (http://www.ee.enr.state. nc.us/EEdocs/ecoadr/ecoadr.htm)

North Carolina established a comprehensive, statewide watershed awareness effort several years ago, combining efforts of the state's Office of Environmental Education, Wildlife Resources Commission, Department of Transportation to increase the citizens' awareness about the watershed in which they live.









