HOUSTON-GALVESTON AREA COUNCIL



Temporary Pedestrian/Bicycle Counters Data Summary

Deployment Summary					
	Buffalo Bayou Partnership				
Sponsoring Agency	Houston-Galveston Area Council				
	Texas Transportation Institute				
Deployment Period	Friday, September 30, 2016 – Monday, October 10, 2016				
Number of Counters Deployed	20				
Facility Description	Shared-Use Paths and Pedestrians Pathways in Buffalo Bayou Park				
racinty Description	Sidewalks along Major Thoroughfares near Buffalo Bayou Park				
Locations Deployed					
Counter H1	Buffalo Bayou North Bank: St. Thomas High School (Pedestrian Path)				
Counter H2	Buffalo Bayou North Bank: St. Thomas High School				
Counter H3	Buffalo Bayou South Bank: Lost Lake				
Counter H4	Buffalo Bayou South Bank: Johnny Steele Dog Park (Pedestrian Path)				
Counter H5	Buffalo Bayou South Bank: Johnny Steele Dog Park (Main Shared-Use Path)				
Counter H6	Buffalo Bayou South Bank: Johnny Steele Dog Park (Roadside Shared-Use Path)				
Counter H7	Buffalo Bayou North Bank: Green Tree Nature Area				
Counter T1	Buffalo Bayou North Bank: Police Memorial				
Counter T2	Buffalo Bayou North Bank: Nature Play Area (Sabine Street Access)				
Counter T3	Buffalo Bayou North Bank: Nature Play Area (Main Shared-Use Path)				
Counter T4	Buffalo Bayou North Bank: Nature Play Area (Pedestrian Path)				
Counter T5	Buffalo Bayou South Bank: Eleanor Tinsley Park				
Counter T7	Memorial Drive Westbound: West of Shepherd Drive				
Counter T8	Memorial Drive Eastbound: West of Shepherd Drive				
Counter T9	Memorial Drive Eastbound at East Terrace Drive				
Counter T10	er T10 Kirby Drive Southbound: West of Shepherd Drive				
Counter T11	Kirby Drive Northbound: West of Shepherd Drive				
Counter T12	Shepherd Drive Southbound: South of Kirby Drive/Allen Parkway				
Counter T13	Shepherd Drive Northbound: South of Kirby Drive/Allen Parkway				
Counter T14	Pedestrian/Bicycle Bridge at Shepherd Drive				

About the Temporary Pedestrian/Bicycle Counters

The Houston-Galveston Area Council (H-GAC) has temporary counters (TRAFx Infrared Trail Counters: Generation III) that can be borrowed by local governments and transportation agencies to count the number of people using off-street pedestrian and bicycle facilities. Infrared technology is used to count the number of people passing the counter. The counters do not differentiate between pedestrians and bicyclists, but count the total number of users.

The Texas Transportation Institute (TTI) owns additional temporary counters that it deploys along off-street pedestrian and bicycle facilities statewide.

Counter Locations

Shared-Use Paths and Pedestrian Pathways in Buffalo Bayou Park near Downtown Houston (Shepherd Drive to Montrose Boulevard/Studemont Street)

Sidewalks West of Buffalo Bayou Park along Shepherd Drive/Kirby Drive/Memorial Drive



Counter	Location	Avg. Daily Usage	Total Users	Page Number
H1	Buffalo Bayou North Bank: St. Thomas High School (Pedestrian Path)	139	1,529	7
H2	Buffalo Bayou North Bank: St. Thomas High School	1,172*	7,032*	12
Н3	Buffalo Bayou South Bank: Lost Lake	1,180	12,984	17
H4	Buffalo Bayou South Bank: Johnny Steele Dog Park (Pedestrian Path)	N/A**	N/A**	22
H5	Buffalo Bayou South Bank: Johnny Steele Dog Park (Main Shared-Use Path)	1,121	12,327	24
Н6	Buffalo Bayou South Bank: Johnny Steele Dog Park (Roadside Shared-Use Path)	676	7,431	29
H7	Buffalo Bayou North Bank: Green Tree Nature Area	1,529	16,814	34
T7	Memorial Drive Westbound: West of Shepherd Drive	133	1,462	64
T8	Memorial Drive Eastbound: West of Shepherd Drive	387	4,260	68
Т9	Memorial Drive Eastbound at East Terrace Drive	171	1,882	72
T10	Kirby Drive Southbound: West of Shepherd Drive	237	2,608	76
T11	Kirby Drive Northbound: West of Shepherd Drive	64	705	80
T12	Shepherd Drive Southbound: South of Kirby Drive/Allen Parkway	104	1,149	84
T13	Shepherd Drive Northbound: South of Kirby Drive/Allen Parkway	88	963	88
T14	Pedestrian/Bicycle Bridge at Shepherd Drive	952	10,470	92

^{*}Counter H2 stopped collecting data prior to the end of the deployment period (around 12:00 a.m. on Thursday, October 6, 2016).

^{**}Counter H4 malfunctioned and did not collect data during the deployment period.

Counter Locations

Shared-Use Paths and Pedestrian Pathways in Buffalo Bayou Park near Downtown Houston (Montrose Boulevard/Studemont Street to Interstate 45)



Counter	Location	Avg. Daily Usage	Total Users	Page Number
T1	Buffalo Bayou North Bank: Police Memorial	1,681	18,490	39
T2	Buffalo Bayou North Bank: Nature Play Area (Sabine Street Access)	966	10,626	44
Т3	Buffalo Bayou North Bank: Nature Play Area (Main Shared-Use Path)	598	6,577	49
T4	Buffalo Bayou North Bank: Nature Play Area (Pedestrian Path)	380	4,183	54
T5	Buffalo Bayou South Bank: Eleanor Tinsley Park	1,539	16,924	59

Overall Trends and Notes

Busiest Locations

The following locations had the highest average daily usage during the deployment period:

Top 3 Locations: Highest Average Daily Usage						
Location	Total Usage	Avg. Daily Usage	Avg. Daily Usage (Weekdays)	Avg. Daily Usage (Weekends)		
Buffalo Bayou North Bank: Police Memorial	18,490	1,681	1,218	2,491		
Buffalo Bayou South Bank: Eleanor Tinsley Park	16,924	1,539	1,195	2,140		
Buffalo Bayou North Bank: Green Tree Nature Area	16,814	1,529	1,057	2,354		

Higher Weekend Usage

At all locations, average daily usage was higher during weekends than on weekdays.

• Increased Usage Since Previous Deployments

At most locations where pedestrian/bicycle counters have been deployed multiple times, average daily usage during this deployment was higher than that recorded during previous deployments.

• Events along Allen Parkway

Events along Allen Parkway may have impacted usage. For example, the Komen Race for the Cure was held the morning of Saturday, October 1, 2016 along Allen Parkway adjacent to Buffalo Bayou Park. More than 15,000 people participated in the event.

• Allen Parkway Reconstruction

A reconstruction project along Allen Parkway was almost complete during the deployment period. The project is intended to improve access to Buffalo Bayou Park by providing safer pedestrian/bicycle crossings along Allen Parkway and increasing the amount of parking available.

Comparing Usage along Shared-Use Paths to Parallel Pedestrian Pathways

A shared-use path runs along each bank of Buffalo Bayou between Shepherd Drive and Interstate 45. At some locations, pathways exclusively for pedestrians parallel the main shared-use paths. To compare usage of these different facilities, temporary pedestrian/bicycle counters were placed on shared-use paths and pedestrian pathways near each other to create a *screen line*.

Buffalo Ba	Buffalo Bayou North Bank: St. Thomas High School						
Counter	Location	Total Usage	Avg. Daily Usage	Avg. Daily Usage (Weekdays)	Avg. Daily Usage (Weekends)		
H1	Pedestrian Pathway	1,529	139	105	198		
H2	Main Shared-Use Path	7,032*	1,172	949	1,619		

^{*}Counter H2 stopped collecting data prior to the end of the deployment period (around 12:00 a.m. on Thursday, October 6, 2016).

East of Shepherd Drive near St. Thomas High School, users can travel along the pedestrians-only pathway next to Memorial Drive or the main shared-use path closer to Buffalo Bayou. Unfortunately, Counter H2 (along the main shared-use path) stopped collecting data prior to the end of the deployment period, making it more difficult to compare usage. On average, the main shared-use path has significantly more usage than the parallel pedestrian pathway.

Buffalo B	Buffalo Bayou South Bank: Johnny Steele Dog Park						
Counter	Location	Total Usage	Avg. Daily Usage	Avg. Daily Usage (Weekdays)	Avg. Daily Usage (Weekends)		
H4	Pedestrian Pathway	Counter H4 malfunctioned and did not collect data.					
H5	Main Shared-Use Path	12,327	1,121	784	1,710		
H6	Roadside Shared-Use Path	7,431	676	444	1,082		

Near Johnny Steele Dog Park, users can travel along the pedestrians-only pathway adjacent to Buffalo Bayou, the main shared-use path, or the shared-use path adjacent to Allen Parkway. Unfortunately, Counter H4 (along the pedestrians-only pathway) malfunctioned and did not collect data during the deployment period. On average, the main shared-use path near Johnny Steele Dog Park has approximately 66% higher usage than the parallel shared-use path adjacent to Allen Parkway.

Counter H7 (Buffalo Bayou North Bank: Green Tree Natural Area) was located on the opposite side of Buffalo Bayou, across from the Johnny Steele Dog Park. On average, 1,529 users passed Counter H7 each day (16,814 total during the deployment period).

Buffalo B	Buffalo Bayou North Bank: Nature Play Area							
Counter	Location	Total Usage	Avg. Daily Usage	Avg. Daily Usage (Weekdays)	Avg. Daily Usage (Weekends)			
T2	Sabine Street Access	10,626	966	671	1,483			
T3	Main Shared-Use Path	6,577	598	379	982			
T4	Pedestrian Pathway	4,183	380	268	577			

During the deployment period, 21,386 pedestrians and cyclists passed the Nature Play Area using one of three facilities: the main shared-use path, the pedestrians-only pathway adjacent to Buffalo Bayou, or the shared-use path that passes between the Lee and Joe Jamail Skatepark and the Nature Play Area. 30.8% of pedestrian/bicycle traffic through the

area was along the main shared-use path, while 19.5% was along the pedestrians-only pathway. 49.7% of pedestrian/bicycle traffic in the area was along the shared-use path that provides access to Sabine Street.

Counter T5 (Buffalo Bayou South Bank: Eleanor Tinsley Park) was located on the opposite side of Buffalo Bayou, across from the Nature Play Area. On average, 1,539 users passed Counter T5 each day (16,924 total during the deployment period).

Buffalo Bayou North Bank: St. Thomas High School (Pedestrian Path)

Location Information				
Location Name	Buffalo B	Buffalo Bayou North Bank: St. Thomas High School (Pedestrian Path)		
Location Description		ns-Only Pathway Adjacent to Memorial Drive near as High School		
Jurisdiction	City of H	ouston		
Agency Deployed		ayou Partnership, Houston-Galveston Area Council, ansportation Institute		
GPS Coordinates	29°45'41	.42"N, 95°24'22.46"W		
Surrounding Land Uses	North	Institutional (St. Thomas High School), Commercial/Retail, Multi-Family Residential		
	South	Park, Institutional (The Center)		
	East	Park, Multi-Family Residential		
	West	Institutional (St. Thomas High School), Park		
What object was device secured to?		t #207120 with End of Acceleration Lane from Shepherd Drive to Memorial Drive)		
Sidewalk Width	5'			
Buffer Width	3'			
Street Width	Four-Lan	e Divided Roadway with Entrance/Exit Ramp on Each Side		
Parallel Parking	No			
Landscaping or Trees	Yes			
Sidewalk Pavement Type	Asphalt			
ADA Ramps	Yes			
Sidewalk Condition	Good			
Speed Limit	50 miles	per hour		
Street Lighting	Yes			
Street Traffic Volume	37,922 (4400 Memorial Drive: City of Houston 2011)			
Transit	Nearby (METRO Bus Stop 650' West at Shepherd Drive/Memorial Drive Intersection)			
Shade	Yes			
Have counts been collected by H-GAC at this location before?	Yes (February 2016)			

- Average daily usage is 139 users/day.
- Usage tends to be significantly higher during weekends (198 users/day) than on weekdays (105 users/day).
- On weekdays, usage tends to be highest in the morning (6:00 a.m. 7:00 a.m.) and the evening (6:00 p.m. 8:00 p.m.).
- During weekends, usage is highest in the mornings (8:00 a.m. 11:00 a.m.).
- Average daily usage during this deployment (139 users/day) was 4.1% lower than average daily usage recorded in February 2016 (145 users/day).

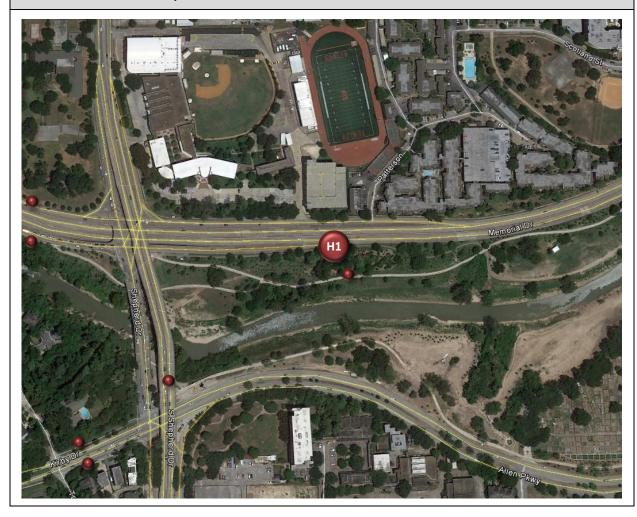




Image 1: Pedestrian Pathway Adjacent to Memorial Drive Facing East



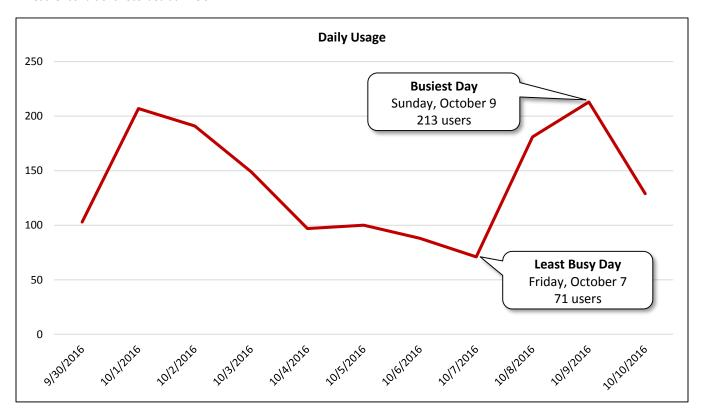
Image 2: Pedestrian Pathway Adjacent to Memorial Drive Facing West

Daily UsageBuffalo Bayou North Bank: St. Thomas High School (Pedestrian Path)

		Select Weather Data*		
Date	Users	High Temperature (°F)	Low Temperature (°F)	Precipitation (inches)
Friday, September 30, 2016	103	81	58	0
Saturday, October 1, 2016	207	82	60	Т
Sunday, October 2, 2016	191	86	65	0
Monday, October 3, 2016	149	87	62	0
Tuesday, October 4, 2016	97	90	66	0
Wednesday, October 5, 2016	100	91	73	Т
Thursday, October 6, 2016	88	90	72	0.01
Friday, October 7, 2016	71	91	70	0
Saturday, October 8, 2016	181	89	67	0
Sunday, October 9, 2016	213	82	59	0
Monday, October 10, 2016	129	85	53	0

Total	1,529
Average Daily Usage	139
Average Daily Usage (Weekday)	105
Average Daily Usage (Weekend)	198

^{*}Weather conditions recorded at KHOU.



Hourly Usage Buffalo Bayou North Bank: St. Thomas High School (Pedestrian Path)					
Time of Day	Average Users Per Hour	Average Users Per Hour (Weekdays)	Average Users Per Hour (Weekends)		
12:00 a.m.	0.2	0.1	0.3		
1:00 a.m.	0.0	0.0	0.0		
2:00 a.m.	0.3	0.4	0.0		
3:00 a.m.	0.0	0.0	0.0		
4:00 a.m.	0.4	0.6	0.0		
5:00 a.m.	4.2	4.4	3.8		
6:00 a.m.	12.2	13.1	10.5		
7:00 a.m.	13.5	8.1	22.8		
8:00 a.m.	16.7	7.4	33.0		
9:00 a.m.	14.4	6.9	27.5		
10:00 a.m.	13.6	4.0	30.5		
11:00 a.m.	9.3	6.3	14.5		
12:00 p.m.	3.9	3.3	5.0		
1:00 p.m.	1.8	0.7	3.8		
2:00 p.m.	2.8	2.3	3.8		
3:00 p.m.	3.4	2.4	5.0		
4:00 p.m.	3.6	3.4	4.0		
5:00 p.m.	7.5	6.3	9.8		
6:00 p.m.	14.4	14.0	15.0		

13.1

4.7

1.4

1.0

1.1

7.0

1.8

0.0

0.3

0.0

10.9

3.6

0.9

0.7

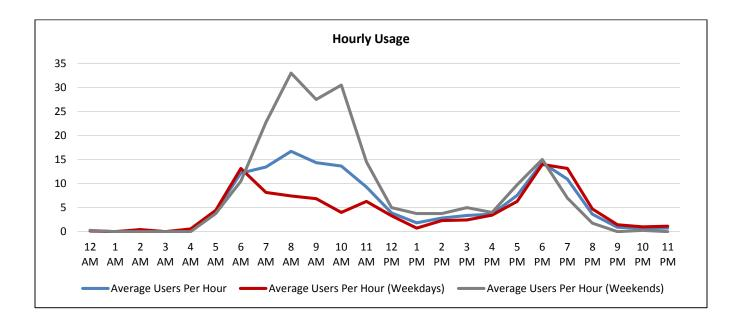
7:00 p.m.

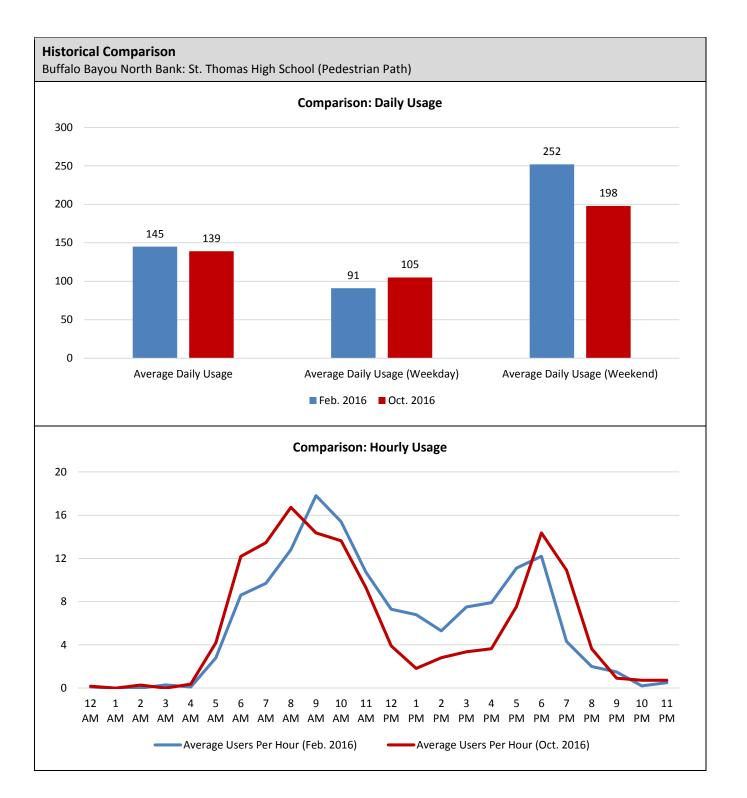
8:00 p.m.

9:00 p.m.

10:00 p.m.

11:00 p.m.





Buffalo Bayou North Bank: St. Thomas High School

Location Information					
Location Name	Buffalo Ba	Buffalo Bayou North Bank: St. Thomas High School			
Location Description	Shared-Use Path along Buffalo Bayou: North Bank east of Memorial Drive/Shepherd Drive Intersection near St. Thomas High School				
Jurisdiction	City of Ho	uston			
Agency Deployed		you Partnership, Houston-Galveston Area Council, nsportation Institute			
GPS Coordinates	29°45'40.3	32"N, 95°24'22.42"W			
Surrounding Land Uses	North	Institutional (St. Thomas High School), Commercial/Retail, Multi-Family Residential			
	South	Park, Institutional (The Center)			
	East	Park, Multi-Family Residential			
	West	Institutional (St. Thomas High School), Park			
What object was device secured to?	Light Post	#84			
Sidewalk Width	10'				
Buffer Width	N/A (Off-F	Road Shared-Use Path)			
Street Width	N/A (Off-	Road Shared-Use Path)			
Parallel Parking	N/A (Off-Road Shared-Use Path)				
Landscaping or Trees	Yes				
Sidewalk Pavement Type	Concrete				
ADA Ramps	Yes				
Sidewalk Condition	Good				
Speed Limit	N/A (Off-F	Road Shared-Use Path)			
Street Lighting	Yes				
Street Traffic Volume	N/A (Off-F	Road Shared-Use Path)			
Transit	Nearby (METRO Bus Stop 680' Northwest at Shepherd Drive/Memorial Drive Intersection)				
Shade	Yes				
Have counts been collected by H-GAC at this location before?	Yes (October 2014 and February 2016)				
Notes	Counter H2 stopped collecting data prior to the end of the deployment period (around 12:00 a.m. on Thursday, October 6, 2016).				

- Average daily usage is 1,172 users/day.
- Usage tends to be significantly higher during weekends (1,619 users/day) than on weekdays (949 users/day).
- On weekdays, usage is highest in the evening (6:00 p.m. 7:00 p.m.).
- During weekends, usage is highest in the morning (7:00 a.m. 11:00 a.m.).
- Average daily usage during this deployment period (1,172 users/day) was 52.6% higher than average daily usage recorded in February 2016 (768 users/day) and 97.6% higher than October 2014 (593 users/day).

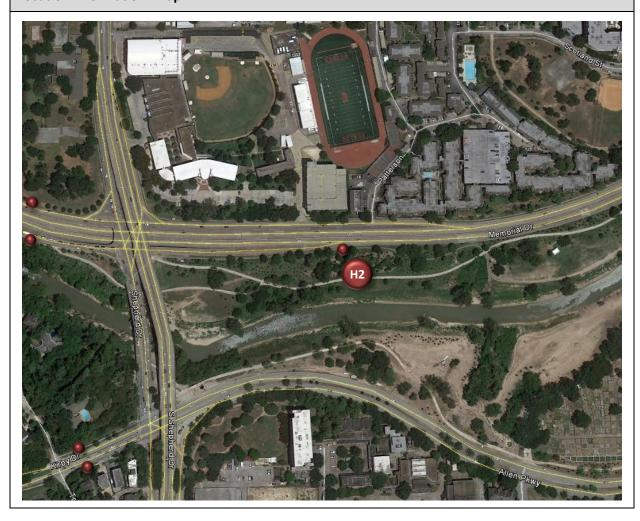




Image 3: Buffalo Bayou Trail near St. Thomas High School Facing East




Image 4: Buffalo Bayou Trail near St. Thomas High School Facing West

Daily Usage

Buffalo Bayou North Bank: St. Thomas High School

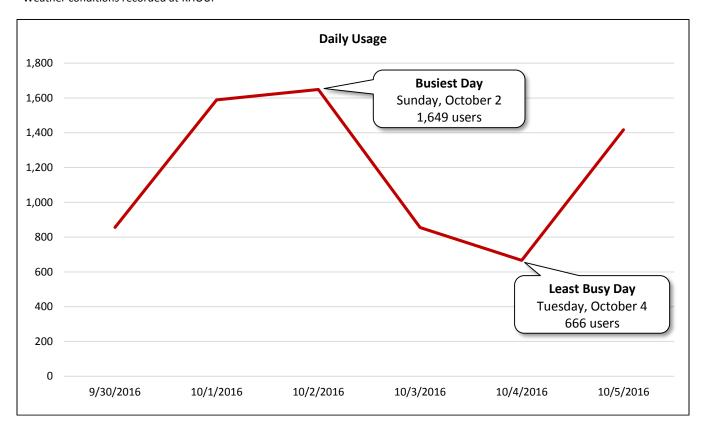
		Select Weather Data*		
Date	Users	High Temperature (°F)	Low Temperature (°F)	Precipitation (inches)
Friday, September 30, 2016	856	81	58	0
Saturday, October 1, 2016	1,589	82	60	Т
Sunday, October 2, 2016	1,649	86	65	0
Monday, October 3, 2016	855	87	62	0
Tuesday, October 4, 2016	666	90	66	0
Wednesday, October 5, 2016	1,417	91	73	Т

Total	7,032
Average Daily Usage	1,172
Average Daily Usage (Weekday)	949
Average Daily Usage (Weekend)	1,619

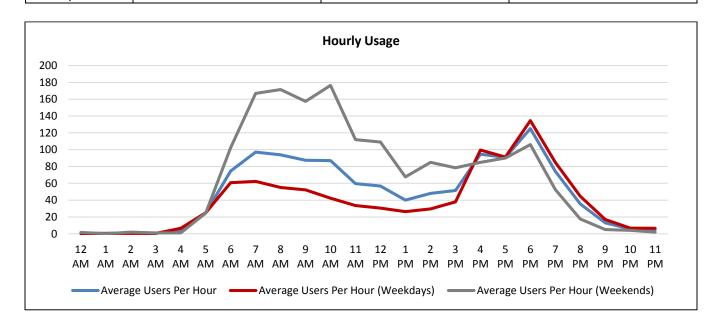
Notes

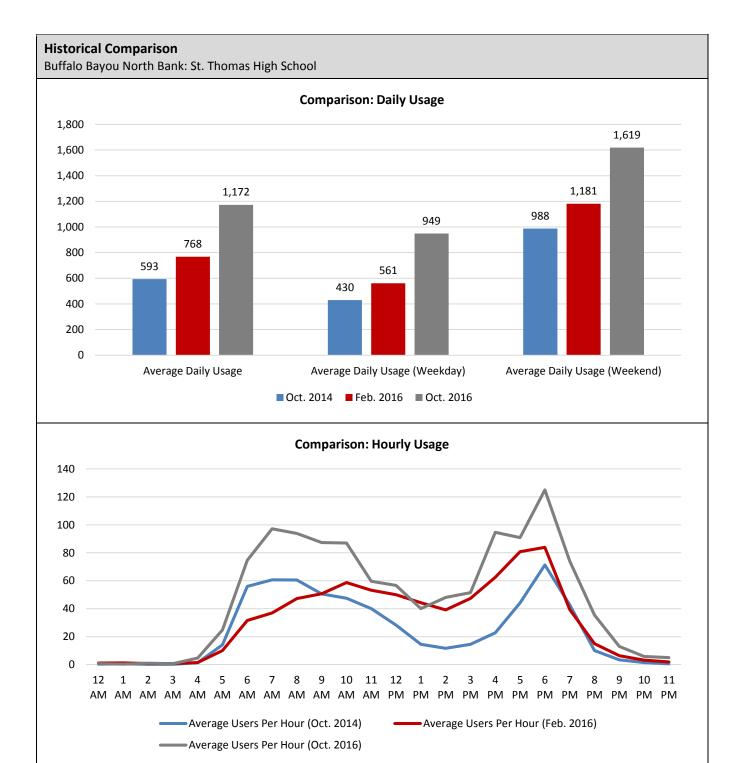
Counter H2 stopped collecting data prior to the end of the deployment period (around 12:00 a.m. on Thursday, October 6, 2016).

^{*}Weather conditions recorded at KHOU.



Hourly Usage Buffalo Bayou North Bank: St. Thomas High School					
Time of Day	Average Users Per Hour	Average Users Per Hour (Weekdays)	Average Users Per Hour (Weekends)		
12:00 a.m.	0.7	0.3	1.5		
1:00 a.m.	0.3	0.5	0.0		
2:00 a.m.	1.0	0.5	2.0		
3:00 a.m.	0.7	0.5	1.0		
4:00 a.m.	4.7	6.5	1.0		
5:00 a.m.	24.8	25.0	24.5		
6:00 a.m.	74.7	60.8	102.5		
7:00 a.m.	97.2	62.3	167.0		
8:00 a.m.	93.8	55.0	171.5		
9:00 a.m.	87.3	52.3	157.5		
10:00 a.m.	87.0	42.3	176.5		
11:00 a.m.	59.7	33.5	112.0		
12:00 p.m.	56.7	30.5	109.0		
1:00 p.m.	40.0	26.3	67.5		
2:00 p.m.	48.0	29.5	85.0		
3:00 p.m.	51.5	38.0	78.5		
4:00 p.m.	94.7	99.5	85.0		
5:00 p.m.	90.8	91.3	90.0		
6:00 p.m.	125.0	134.5	106.0		
7:00 p.m.	74.2	85.0	52.5		
8:00 p.m.	35.5	44.5	17.5		
9:00 p.m.	13.0	17.0	5.0		
10:00 p.m.	5.8	6.8	4.0		
11:00 p.m.	5.0	6.5	2.0		





Buffalo Bayou South Bank: Lost Lake

Location Information				
Location Name	Buffalo Ba	Buffalo Bayou South Bank: Lost Lake		
Location Description	Shared-Use Path along Buffalo Bayou: South Bank near Lost Lake (Parallel to Allen Parkway)			
Jurisdiction	City of Ho	uston		
Agency Deployed		Buffalo Bayou Partnership, Houston-Galveston Area Council, Texas Transportation Institute		
GPS Coordinates	29°45'38.0	07"N, 95°24'5.66"W		
Surrounding Land Uses	North	Park, Recreational Facility/Restaurant (The Dunlavy), Multi-Family Residential		
	South	Multi-Family Residential, Office		
	East	Multi-Family Residential, Commercial/Retail, Office		
	West Park, Cemetery, Multi-Family Residential, Vacant Land			
What object was device secured to?	Light Post #51			
Sidewalk Width	10'	10'		
Buffer Width	30' (Varies)			
Street Width	Six-Lane Divided Roadway			
Parallel Parking	No	No		
Landscaping or Trees	Yes			
Sidewalk Pavement Type	Concrete			
ADA Ramps	Yes			
Sidewalk Condition	Good			
Speed Limit	40 miles per hour			
Street Lighting	Yes			
Street Traffic Volume	25,876 (3601 Allen Parkway: City of Houston – 2013)			
Transit	No	No		
Shade	No	No		
Have counts been collected by H-GAC at this location before?	Yes (February 2016)			
Notes	pedestria	Since the previous deployment (February 2016), a traffic signal and pedestrian crossing have been installed just west of Counter H3 at Dunlavy Street and Allen Parkway.		

- Average daily usage is 1,180 users/day.
- On weekdays, usage is highest in the evening (6:00 p.m. 8:00 p.m.).
- During weekends, usage is highest in the late morning (10:00 a.m. 11:00 a.m.).
- Average daily usage recorded during the deployment period (1,180 users/day) was 23.8% higher than average daily usage recorded in February 2016 (953 users/day).

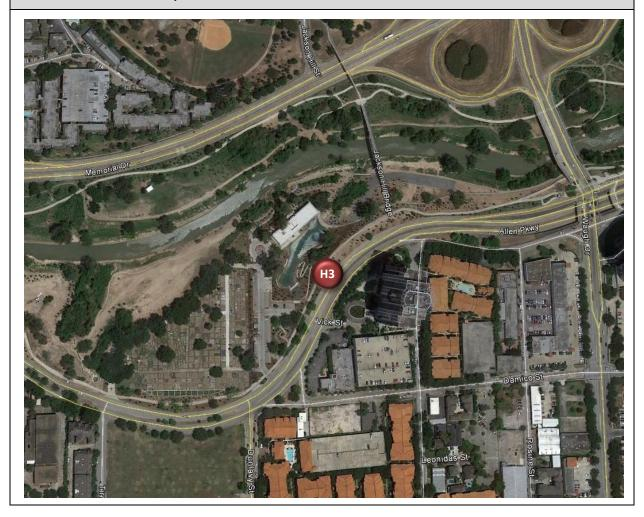




Image 5: Buffalo Bayou Trail near Lost Lake Facing East



Image 6: Buffalo Bayou Trail near Lost Lake Facing West

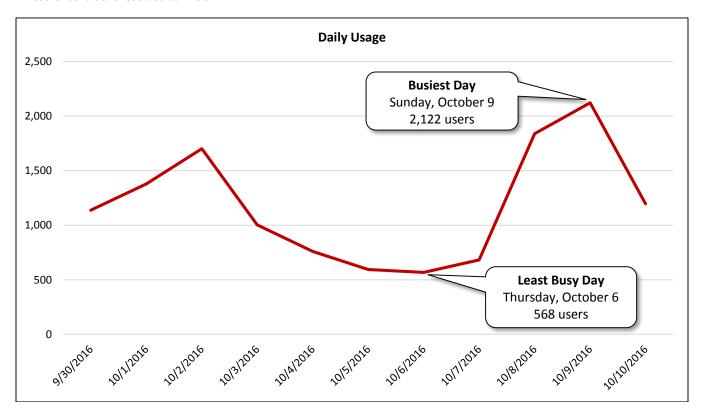
Daily U	Isage
---------	-------

Buffalo Bayou South Bank: Lost Lake

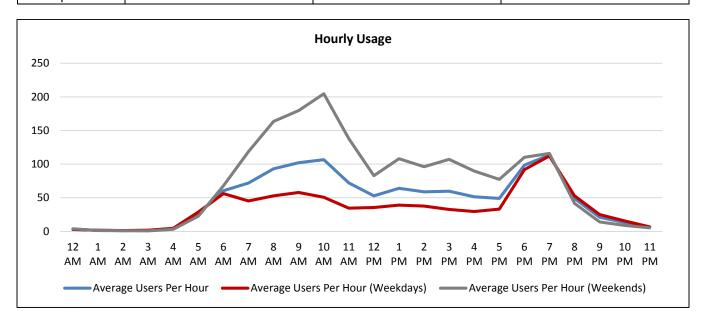
		Select Weather Data*		
Date	Users	High Temperature (°F)	Low Temperature (°F)	Precipitation (inches)
Friday, September 30, 2016	1,138	81	58	0
Saturday, October 1, 2016	1,379	82	60	Т
Sunday, October 2, 2016	1,702	86	65	0
Monday, October 3, 2016	1,003	87	62	0
Tuesday, October 4, 2016	760	90	66	0
Wednesday, October 5, 2016	594	91	73	Т
Thursday, October 6, 2016	568	90	72	0.01
Friday, October 7, 2016	682	91	70	0
Saturday, October 8, 2016	1,839	89	67	0
Sunday, October 9, 2016	2,122	82	59	0
Monday, October 10, 2016	1,197	85	53	0

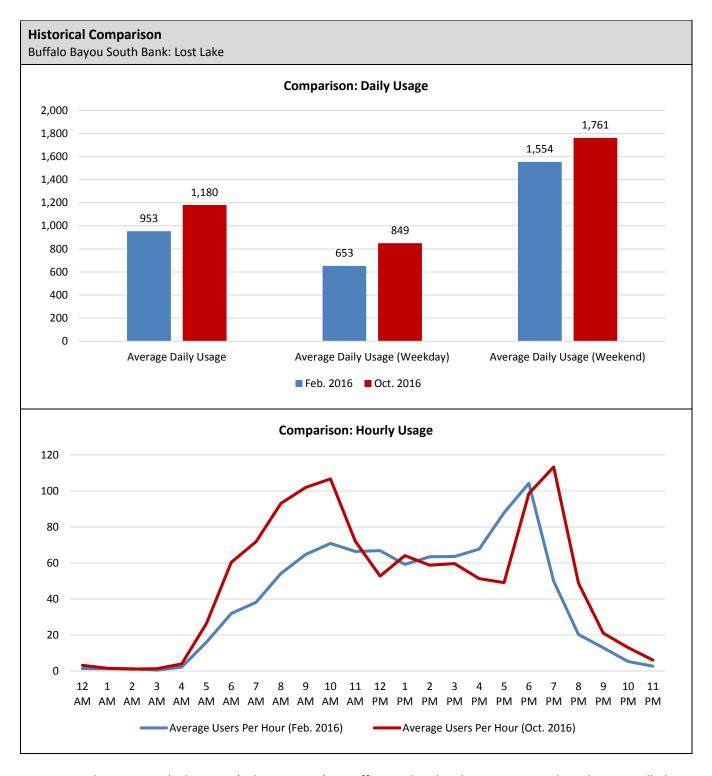
Total	12,984
Average Daily Usage	1,180
Average Daily Usage (Weekday)	849
Average Daily Usage (Weekend)	1,761

^{*}Weather conditions recorded at KHOU.



Hourly Usage Buffalo Bayou South Bank: Lost Lake					
Time of Day	Average Users Per Hour	Average Users Per Hour (Weekdays)	Average Users Per Hour (Weekends)		
12:00 a.m.	3.2	2.9	3.8		
1:00 a.m.	1.5	1.7	1.3		
2:00 a.m.	1.2	1.3	1.0		
3:00 a.m.	1.4	1.7	0.8		
4:00 a.m.	4.0	4.6	3.0		
5:00 a.m.	26.5	28.7	22.5		
6:00 a.m.	60.4	56.1	67.8		
7:00 a.m.	71.8	45.1	118.5		
8:00 a.m.	93.1	52.9	163.5		
9:00 a.m.	102.0	57.7	179.5		
10:00 a.m.	106.6	50.7	204.5		
11:00 a.m.	72.1	34.4	138.0		
12:00 p.m.	52.7	35.6	82.8		
1:00 p.m.	64.1	39.0	108.0		
2:00 p.m.	58.8	37.6	96.0		
3:00 p.m.	59.6	32.6	107.0		
4:00 p.m.	51.4	29.4	89.8		
5:00 p.m.	49.1	33.0	77.3		
6:00 p.m.	98.5	91.9	110.3		
7:00 p.m.	113.4	112.0	115.8		
8:00 p.m.	48.8	52.9	41.8		
9:00 p.m.	21.0	25.0	14.0		
10:00 p.m.	13.1	15.6	8.8		
11:00 p.m.	6.1	6.6	5.3		





Note: Since the previous deployment (February 2016), a traffic signal and pedestrian crossing have been installed just west of Counter H3 at Dunlavy Street and Allen Parkway.

Buffalo Bayou South Bank: Johnny Steele Dog Park (Pedestrian Path)

Location Information			
Location Name	Buffalo Bayou South Bank: Johnny Steele Dog Park (Pedestrian Path)		
Location Description	Pedestrians-Only Pathway along Buffalo Bayou: South Bank near		
	Johnny St	eele Dog Park	
Jurisdiction	City of Ho	uston	
Agency Deployed	Buffalo Bayou Partnership, Houston-Galveston Area Council,		
		nsportation Institute	
GPS Coordinates	29°45'45.:	10"N, 95°23'42.57"W	
Surrounding Land Uses	North	Park, Multi-Family Residential	
	South	Park, Office, Cemetery	
	East	Park, Cemetery, Multi-Family Residential	
	West	Park, Office	
What object was device secured to?	Railing at Eastern End of Bridge over Buffalo Bayou Tributary		
Sidewalk Width	5'		
Buffer Width	N/A (Off-Road Pedestrian Pathway)		
Street Width	N/A (Off-Road Pedestrian Pathway)		
Parallel Parking	N/A (Off-Road Pedestrian Pathway)		
Landscaping or Trees	Yes		
Sidewalk Pavement Type	Asphalt		
ADA Ramps	Yes		
Sidewalk Condition	Good		
Speed Limit	N/A (Off-Road Pedestrian Pathway)		
Street Lighting	No		
Street Traffic Volume	N/A (Off-Road Pedestrian Pathway)		
Transit	No		
Shade	No		
Have counts been collected by	Yes		
H-GAC at this location before?	(February 2016)		
Notes	Counter H4 malfunctioned and did not collect data during the deployment period.		

Trends

Counter H4 malfunctioned and did not collect data during the deployment period.

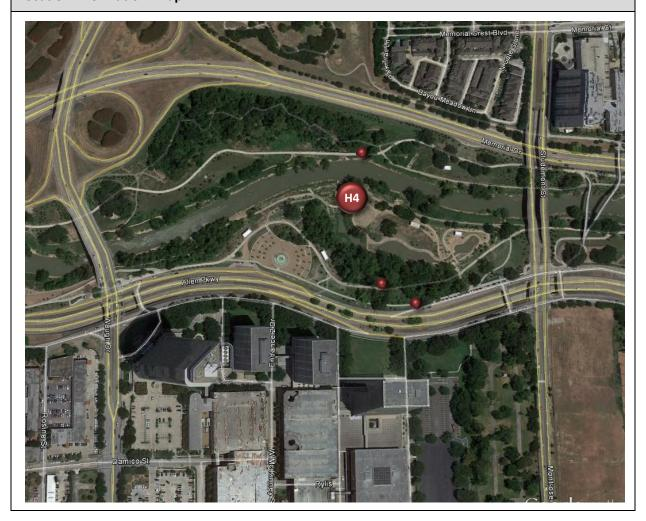




Image 8: Johnny Steele Dog Park

Buffalo Bayou South Bank: Johnny Steele Dog Park (Main Shared-Use Path)

Location Information				
Location Name	Buffalo Ba	Buffalo Bayou South Bank: Johnny Steele Dog Park (Main Shared-Use Path)		
Location Description	Shared-Use Path along Buffalo Bayou: South Bank near			
	Johnny Sto	Johnny Steele Dog Park		
Jurisdiction	City of Ho	uston		
Agency Deployed	Buffalo Bayou Partnership, Houston-Galveston Area Council,			
		nsportation Institute		
GPS Coordinates	29°45'41.6	60"N, 95°23'41.35"W		
Surrounding Land Uses	North	Park, Multi-Family Residential		
	South	Park, Office, Cemetery		
	East	Park, Cemetery, Multi-Family Residential		
	West	Park, Office		
What object was device secured to?	Sign Post (Curves Ahead)			
Sidewalk Width	10'			
Buffer Width	N/A (Off-Road Shared-Use Path)			
Street Width	N/A (Off-Road Shared-Use Path)			
Parallel Parking	N/A (Off-Road Shared-Use Path)			
Landscaping or Trees	Yes			
Sidewalk Pavement Type	Concrete			
ADA Ramps	Yes			
Sidewalk Condition	Good			
Speed Limit	N/A (Off-Road Shared-Use Path)			
Street Lighting	Yes			
Street Traffic Volume	N/A (Off-Road Shared-Use Path)			
Transit	No			
Shade	Yes			
Have counts been collected by	Yes			
H-GAC at this location before?	(February 2016)			

- Average daily usage is 1,121 users/day.
- Usage tends to be significantly higher during weekends (1,710 users/day) than on weekdays (784 users/day).
- On weekdays, usage is highest in the evening (6:00 p.m. 8:00 p.m.).
- During weekends, usage is highest in the late morning (10:00 a.m. 12:00 p.m.). There is also an increase in usage during the evening hours (6:00 p.m. 7:00 p.m.).
- Average daily usage during the deployment period (1,121 users/day) was 29.1% higher than average daily usage recorded in February 2016 (868 users/day).






Image 9: Buffalo Bayou Trail near Johnny Steele Dog Park Facing East



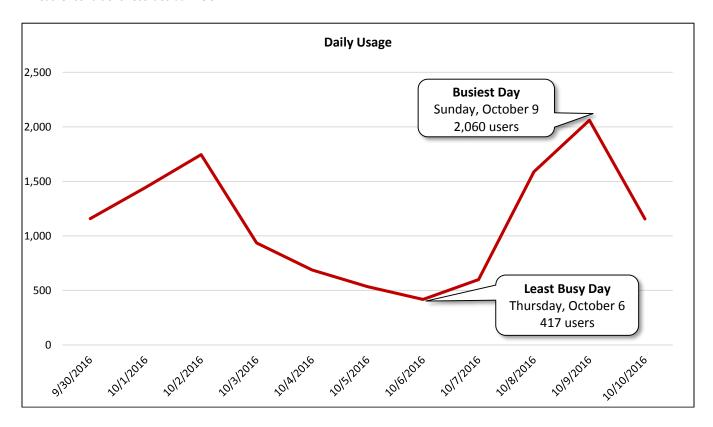
Image 10: Buffalo Bayou Trail near Johnny Steele Dog Park Facing West

Daily Usage
Buffalo Bayou South Bank: Johnny Steele Dog Park (Main Shared-Use Path)

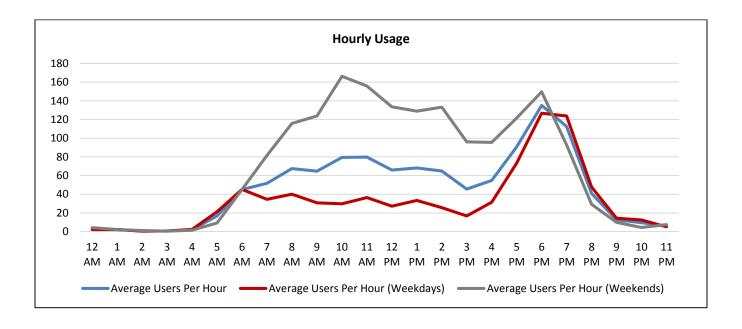
		Select Weather Data*		
Date	Users	High Temperature (°F)	Low Temperature (°F)	Precipitation (inches)
Friday, September 30, 2016	1,158	81	58	0
Saturday, October 1, 2016	1,445	82	60	Т
Sunday, October 2, 2016	1,745	86	65	0
Monday, October 3, 2016	936	87	62	0
Tuesday, October 4, 2016	687	90	66	0
Wednesday, October 5, 2016	535	91	73	Т
Thursday, October 6, 2016	417	90	72	0.01
Friday, October 7, 2016	600	91	70	0
Saturday, October 8, 2016	1,588	89	67	0
Sunday, October 9, 2016	2,060	82	59	0
Monday, October 10, 2016	1,156	85	53	0

Total	12,327
Average Daily Usage	1,121
Average Daily Usage (Weekday)	784
Average Daily Usage (Weekend)	1,710

^{*}Weather conditions recorded at KHOU.



Time of Day Average Users Per Hour		Average Users Per Hour (Weekdays)	Average Users Per Hour (Weekends)	
12:00 a.m.	3.0	2.3	4.3	
1:00 a.m.	2.3	2.3	2.3	
2:00 a.m.	0.7	0.4	1.3	
3:00 a.m.	0.6	0.7	0.5	
4:00 a.m.	2.1	2.4	1.5	
5:00 a.m.	16.8	21.1	9.3	
6:00 a.m.	45.1	45.1	45.0	
7:00 a.m.	51.6	34.6	81.5	
8:00 a.m.	67.5	40.0	115.8	
9:00 a.m.	64.6	30.9	123.8	
10:00 a.m.	79.5	29.9	166.3	
11:00 a.m.	79.8	36.4	155.8	
12:00 p.m.	65.9	27.3	133.5	
1:00 p.m.	68.2	33.4	129.0	
2:00 p.m.	64.8	25.7	133.3	
3:00 p.m.	45.5	16.7	96.0	
4:00 p.m.	54.7	31.4	95.5	
5:00 p.m.	90.8	73.3	121.5	
6:00 p.m.	135.1	126.7	149.8	
7:00 p.m.	112.5	123.9	92.8	
8:00 p.m.	41.0	47.7	29.3	
9:00 p.m.	12.7	14.3	10.0	



12.4

5.1

9.5

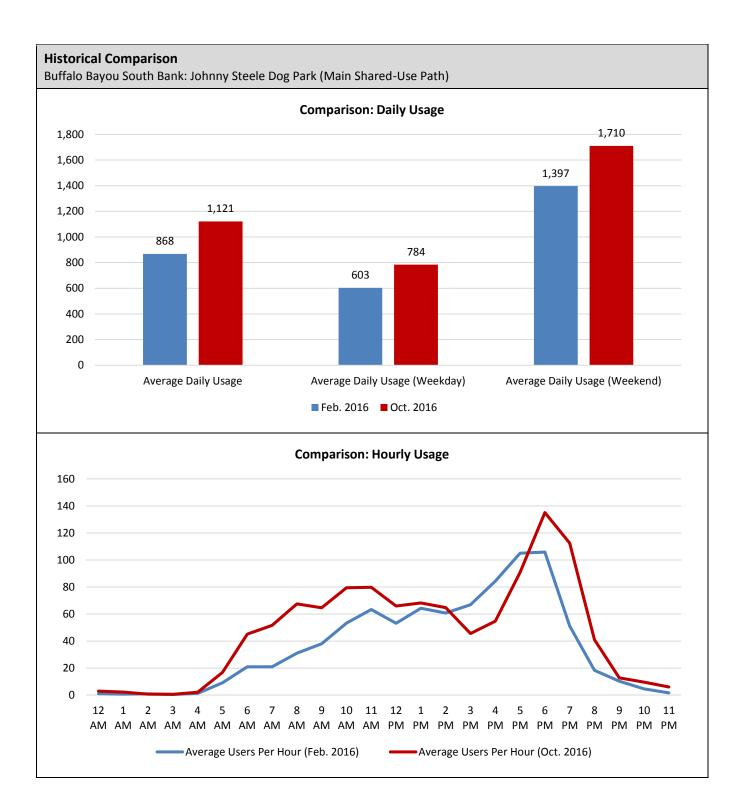
6.0

10:00 p.m.

11:00 p.m.

4.5

7.5



Buffalo Bayou South Bank: Johnny Steele Dog Park (Roadside Shared-Use Path)

Location Information				
Location Name	Buffalo Bayou South Bank: Johnny Steele Dog Park (Roadside Shared-Use Path)			
Location Description		Shared-Use Path along Buffalo Bayou: South Bank Adjacent to Allen Parkway near Johnny Steele Dog Park		
Jurisdiction	City of F	louston		
Agency Deployed		Bayou Partnership, Houston-Galveston Area Council, ransportation Institute		
GPS Coordinates	29°45'4	0.82"N, 95°23'38.44"W		
Surrounding Land Uses	North	Park, Multi-Family Residential		
	South	Park, Office, Cemetery		
	East	Park, Cemetery, Multi-Family Residential		
	West	Park, Office		
What object was device secured to?	Sign Pos	st (Parallel Parking)		
Sidewalk Width	8'			
Buffer Width	10' (Varies)			
Street Width	Four-Lane Divided Roadway + Westbound Entrance Ramp + Eastbound Frontage Road			
Parallel Parking	Yes			
Landscaping or Trees	Yes			
Sidewalk Pavement Type	Concrete			
ADA Ramps	Yes			
Sidewalk Condition	Good			
Speed Limit	40 miles per hour			
Street Lighting	Yes			
Street Traffic Volume	25,876 (3601 Allen Parkway: City of Houston – 2013)			
Transit	No			
Shade	No			
Have counts been collected by H-GAC at this location before?	Yes (Februa	ry 2016)		

- Average daily usage is 676 users/day.
- Usage tends to be significantly higher during weekends (1,082 users/day) than on weekdays (444 users/day).
- On weekdays, usage is highest in the evening (7:00 p.m. 8:00 p.m.).
- During weekends, usage peaks in the late morning (10:00 a.m. 11:00 a.m.) and remains relatively steady during the afternoon and evening hours.
- Average daily usage recorded during the deployment period (676 users/day) was 19.4% higher than average daily usage recorded in February 2016 (566 users/day).

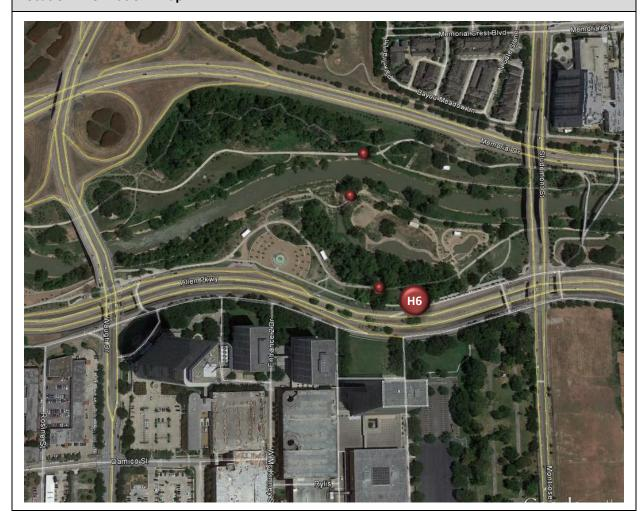




Image 11: Shared-Use Path Adjacent to Allen Parkway Facing East



Image 12: Shared-Use Path Adjacent to Allen Parkway Facing West

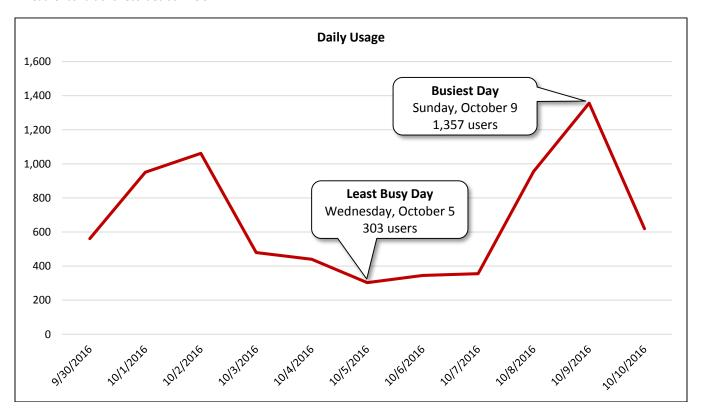
Daily Usage

Buffalo Bayou South Bank: Johnny Steele Dog Park (Roadside Shared-Use Path)

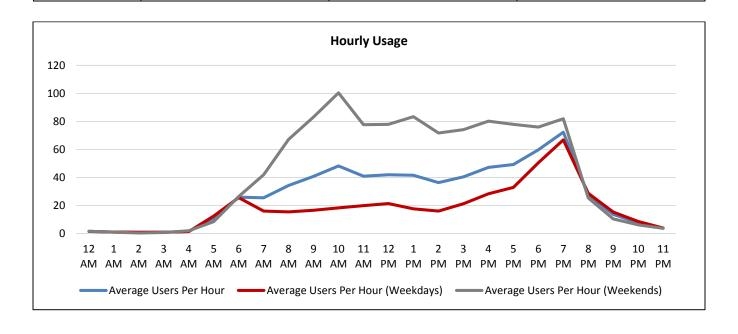
		Select Weather Data*		
Date	Users	High Temperature (°F)	Low Temperature (°F)	Precipitation (inches)
Friday, September 30, 2016	561	81	58	0
Saturday, October 1, 2016	951	82	60	Т
Sunday, October 2, 2016	1,062	86	65	0
Monday, October 3, 2016	480	87	62	0
Tuesday, October 4, 2016	440	90	66	0
Wednesday, October 5, 2016	303	91	73	Т
Thursday, October 6, 2016	345	90	72	0.01
Friday, October 7, 2016	356	91	70	0
Saturday, October 8, 2016	956	89	67	0
Sunday, October 9, 2016	1,357	82	59	0
Monday, October 10, 2016	620	85	53	0

Total	7,431
Average Daily Usage	676
Average Daily Usage (Weekday)	444
Average Daily Usage (Weekend)	1,082

^{*}Weather conditions recorded at KHOU.



Time of Day Average Users Per Hou		Average Users Per Hour (Weekdays)	Average Users Per Hour (Weekends)	
12:00 a.m.	1.6	1.6	1.8	
1:00 a.m.	1.1	1.1	1.0	
2:00 a.m.	0.8	1.0	0.5	
3:00 a.m.	0.9	1.0	3.0	
4:00 a.m.	1.6	1.4	2.0	
5:00 a.m.	11.1	12.6	8.5	
6:00 a.m.	26.0	25.7	26.5	
7:00 a.m.	25.5	16.1	42.0	
8:00 a.m.	34.4	15.6	67.3	
9:00 a.m.	40.9	16.7	83.3	
10:00 a.m.	48.3	18.4	100.5	
11:00 a.m.	41.0	20.0	77.8	
12:00 p.m.	42.0	21.4	78.0	
1:00 p.m.	41.6	17.7	83.5	
2:00 p.m.	36.4	16.1	71.8	
3:00 p.m.	40.5	21.3	74.3	
4:00 p.m.	47.3	28.4	80.3	
5:00 p.m.	49.4	33.0	78.0	
6:00 p.m.	59.8	50.6	76.0	
7:00 p.m.	72.4	66.9	82.0	
8:00 p.m.	27.5	28.7	25.5	
9:00 p.m.	13.6	15.4	10.5	
10:00 p.m.	7.8	8.7	6.3	

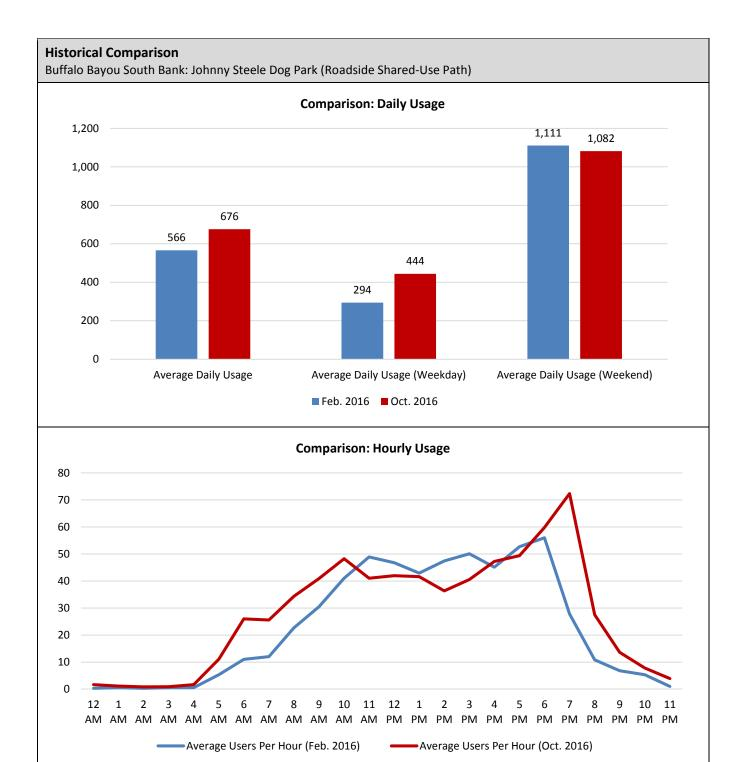


4.0

3.8

3.9

11:00 p.m.



Buffalo Bayou North Bank: Green Tree Nature Area

Location Information				
Location Name	Buffalo Bayou North Bank: Green Tree Nature Area			
Location Description	Shared-Use Path along Buffalo Bayou: North Bank near			
	Green Tr	Green Tree Nature Area (East of Waugh Drive)		
Jurisdiction	City of H	puston		
Agency Deployed		ayou Partnership, Houston-Galveston Area Council,		
		ansportation Institute		
GPS Coordinates		.50"N, 95°23'42.40"W		
Surrounding Land Uses	North	Park, Multi-Family Residential		
	South	Park, Office, Cemetery		
	East	Park, Cemetery, Multi-Family Residential		
	West	Park, Office		
What object was device secured to?	Light Pos	t #14 (East End of Bridge across Buffalo Bayou Tributary)		
Sidewalk Width	14'			
Buffer Width	N/A (Off-Road Shared-Use Path)			
Street Width	N/A (Off-Road Shared-Use Path)			
Parallel Parking	N/A (Off-Road Shared-Use Path)			
Landscaping or Trees	Yes			
Sidewalk Pavement Type	Concrete			
ADA Ramps	Yes			
Sidewalk Condition	Good			
Speed Limit	N/A (Off-Road Shared-Use Path)			
Street Lighting	Yes			
Street Traffic Volume	N/A (Off-Road Shared-Use Path)			
Transit	No			
Shade	No			
Have counts been collected by	Yes			
H-GAC at this location before?	(February 2016)			
Notes	Since the pedestrian/bicycle counter at this location reached maximum capacity during a previous deployment, data was retrieved on October 6, 2016 and Counter H7 was immediately redeployed.			

- Average daily usage is 1,529 users/day.
- Usage tends to be significantly higher during weekends (2,354 users/day) than on weekdays (1,057 users/day).
- On weekdays, usage is highest in the evening (6:00 p.m. 7:00 p.m.).
- During weekends, usage is highest in the morning (9:00 a.m. 11:00 a.m.).
- Average daily usage recorded during the deployment period (1,529 users/day) was 9.0% higher than average daily usage recorded in February 2016 (1,403 users/day).

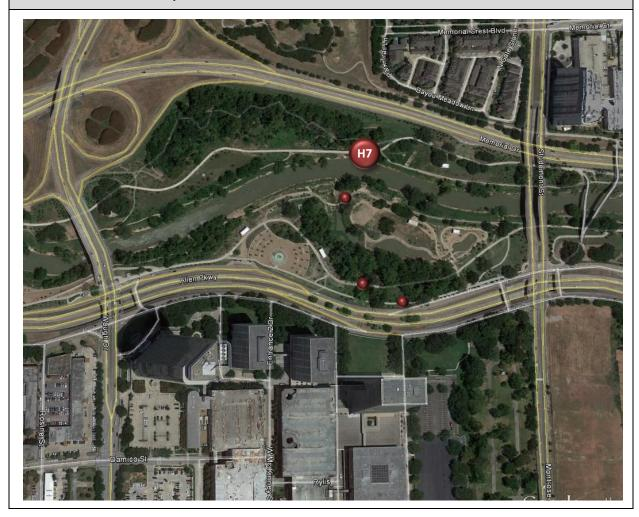




Image 13: Buffalo Bayou Trail near Green Tree Nature Area Facing East



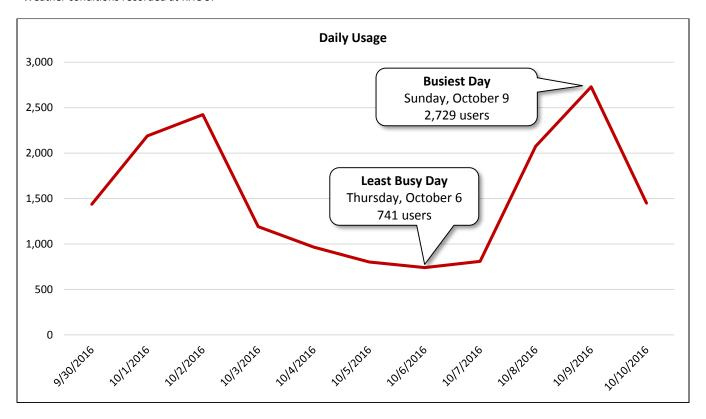
Image 14: Buffalo Bayou Trail near Green Tree Nature Area Facing West

Daily Usage	
Puffala Payou North Pank: Groon Trog Natura Ara	_

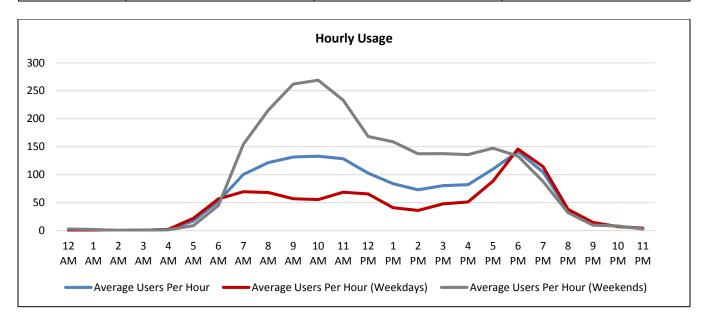
		Select Weather Data*		
Date	Users	High Temperature (°F)	Low Temperature (°F)	Precipitation (inches)
Friday, September 30, 2016	1,437	81	58	0
Saturday, October 1, 2016	2,189	82	60	Т
Sunday, October 2, 2016	2,424	86	65	0
Monday, October 3, 2016	1,192	87	62	0
Tuesday, October 4, 2016	966	90	66	0
Wednesday, October 5, 2016	802	91	73	Т
Thursday, October 6, 2016	741	90	72	0.01
Friday, October 7, 2016	809	91	70	0
Saturday, October 8, 2016	2,075	89	67	0
Sunday, October 9, 2016	2,729	82	59	0
Monday, October 10, 2016	1,450	85	53	0

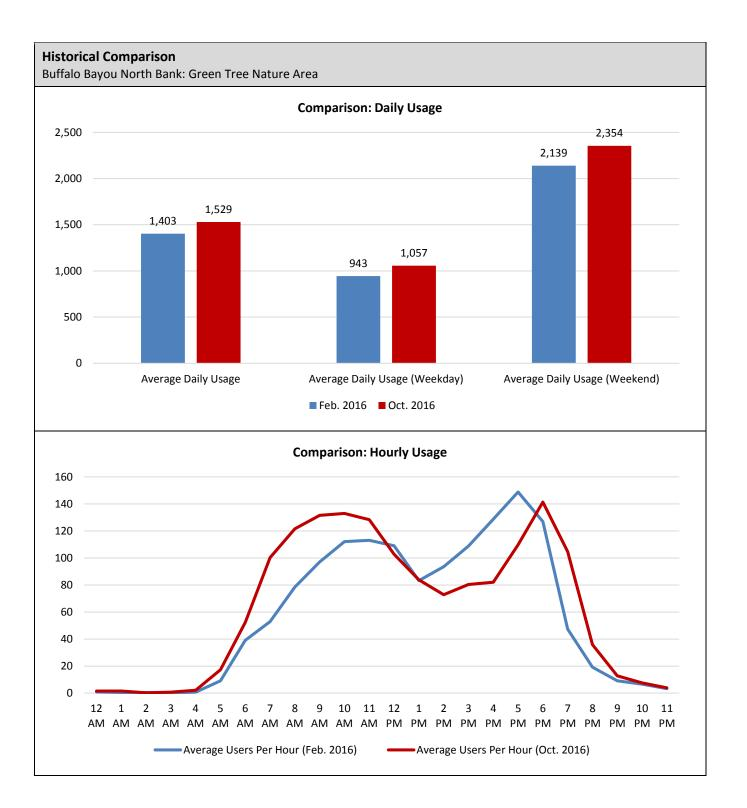
Total	16,814
Average Daily Usage	1,529
Average Daily Usage (Weekday)	1,057
Average Daily Usage (Weekend)	2,354

^{*}Weather conditions recorded at KHOU.



Buffalo Bayou North Bank: Green Tree Nature Area			
Time of Day	Average Users Per Hour	Average Users Per Hour (Weekdays)	Average Users Per Hour (Weekends)
12:00 a.m.	1.5	0.7	3.0
1:00 a.m.	1.5	1.3	2.0
2:00 a.m.	0.3	0.3	0.3
3:00 a.m.	0.7	0.6	1.0
4:00 a.m.	2.1	2.4	1.5
5:00 a.m.	17.3	22.0	9.0
6:00 a.m.	52.4	56.6	45.0
7:00 a.m.	100.3	69.4	154.3
8:00 a.m.	121.6	68.0	215.5
9:00 a.m.	131.5	57.0	262.0
10:00 a.m.	133.0	55.4	268.8
11:00 a.m.	128.4	68.6	233.0
12:00 p.m.	102.8	65.4	168.3
1:00 p.m.	83.8	41.0	158.8
2:00 p.m.	72.8	36.0	137.3
3:00 p.m.	80.5	47.9	137.5
4:00 p.m.	82.1	51.3	136.0
5:00 p.m.	109.8	88.4	147.3
6:00 p.m.	141.4	146.0	133.3
7:00 p.m.	104.6	114.3	87.8
8:00 p.m.	35.8	38.0	32.0
9:00 p.m.	12.8	14.6	9.8
10:00 p.m.	7.5	7.1	8.3
11:00 p.m.	3.9	4.4	3.0





Buffalo Bayou North Bank: Police Memorial

Location Information			
Location Name	Buffalo Bayou North Bank: Police Memorial		
Location Description	Shared-Use Path along Buffalo Bayou: North Bank East of Carruth Bridge and West of Glenwood Tributary near Police Memorial		
Jurisdiction	City of Ho	uston	
Agency Deployed	Buffalo Bayou Partnership, Houston-Galveston Area Council, Texas Transportation Institute		
GPS Coordinates	29°45'50.7	77"N, 95°22'58.28"W	
Surrounding Land Uses	North	Cemetery, Office, Single-Family Residential	
	South	Park	
	East	Cemetery, Office, Single-Family Residential, Multi-Family Residential	
	West	Park, Cemetery	
What object was device secured to?	Sign Post (Bike Route) near Light Post #43		
Sidewalk Width	10'		
Buffer Width	N/A (Off-Road Shared-Use Path)		
Street Width	N/A (Off-Road Shared-Use Path)		
Parallel Parking	N/A (Off-Road Shared-Use Path)		
Landscaping or Trees	Yes		
Sidewalk Pavement Type	Concrete		
ADA Ramps	Yes		
Sidewalk Condition	Good		
Speed Limit	N/A (Off-F	Road Shared-Use Path)	
Street Lighting	Yes		
Street Traffic Volume	N/A (Off-F	Road Shared-Use Path)	
Transit	No		
Shade	Yes		
Have counts been collected by H-GAC at this location before?	Yes (A counter was also deployed at this location in Oct. 2014, but malfunctioned and did not collect any data.)		
Notes	Since the pedestrian/bicycle counter at this location reached maximum capacity during a previous deployment, data was retrieved on October 6, 2016 and Counter T1 was immediately redeployed.		

- Average daily usage is 1,681 users/day.
- Usage tends to be significantly higher during weekends (2,491 users/day) than on weekdays (1,218 users/day).
- On weekdays, usage is highest in the evening (6:00 p.m. 8:00 p.m.).
- During weekends, usage is highest in the morning (9:00 a.m. 11:00 a.m.).
- Average daily usage recorded during this deployment (1,681 users/day) was 6.3% higher than average daily usage recorded in February 2016 (1,581 users/day).

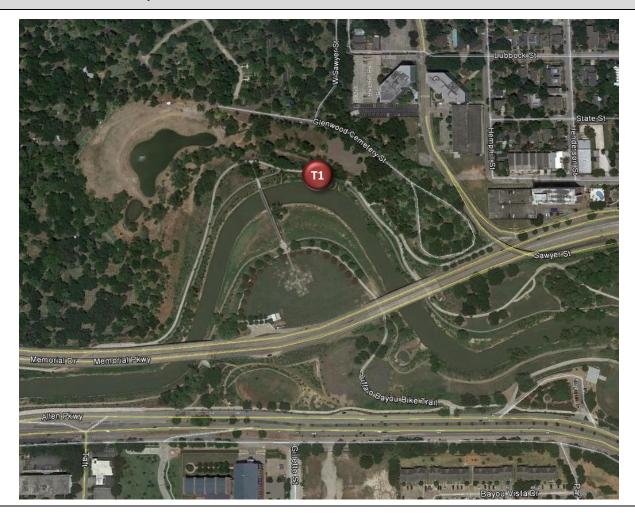




Image 15: Buffalo Bayou Trail near Police Memorial Facing East



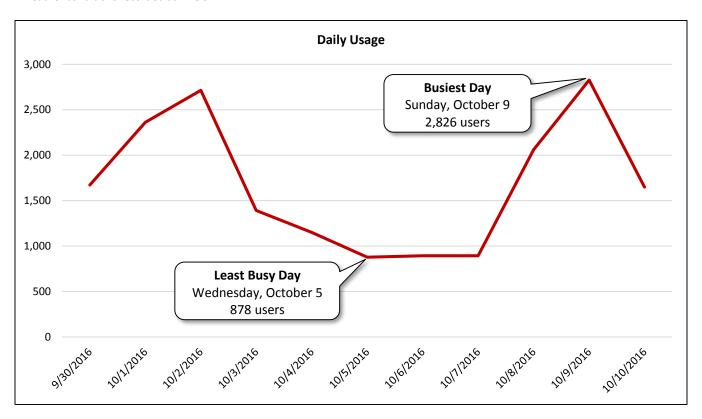
Image 16: Buffalo Bayou Trail near Police Memorial Facing West

Daily Usage	
Buffalo Bayou North Bank: Police Memo	rial

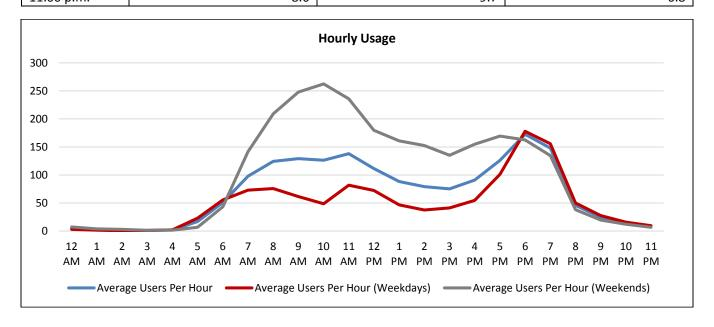
		Select Weather Data*			
Date	Users	High Temperature (°F)	Low Temperature (°F)	Precipitation (inches)	
Friday, September 30, 2016	1,672	81	58	0	
Saturday, October 1, 2016	2,362	82	60	Т	
Sunday, October 2, 2016	2,713	86	65	0	
Monday, October 3, 2016	1,392	87	62	0	
Tuesday, October 4, 2016	1,150	90	66	0	
Wednesday, October 5, 2016	878	91	73	Т	
Thursday, October 6, 2016	894	90	72	0.01	
Friday, October 7, 2016	893	91	70	0	
Saturday, October 8, 2016	2,061	89	67	0	
Sunday, October 9, 2016	2,826	82	59	0	
Monday, October 10, 2016	1,649	85	53	0	

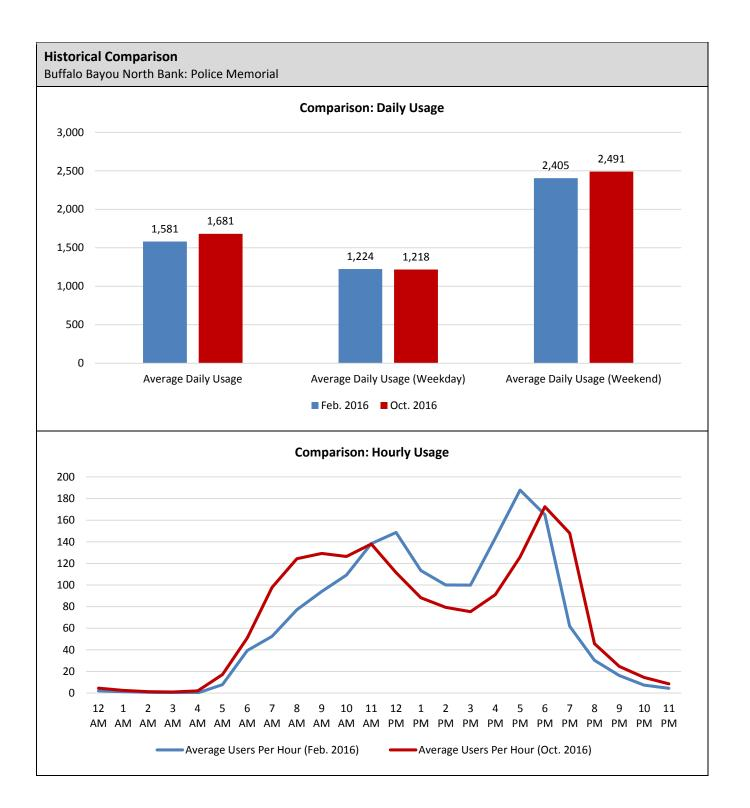
Total	18,490
Average Daily Usage	1,681
Average Daily Usage (Weekday)	1,218
Average Daily Usage (Weekend)	2,491

^{*}Weather conditions recorded at KHOU.



Buffalo Bayou North Bank: Police Memorial		Average Users Per Hour	Average Users Per Hour
Time of Day	Average Users Per Hour	(Weekdays)	(Weekends)
12:00 a.m.	4.5	3.0	7.3
1:00 a.m.	2.5	1.7	3.8
2:00 a.m.	1.4	0.4	3.0
3:00 a.m.	1.1	1.0	1.3
4:00 a.m.	2.0	2.3	1.5
5:00 a.m.	17.1	23.0	6.8
6:00 a.m.	51.0	55.4	43.3
7:00 a.m.	97.8	72.9	141.5
8:00 a.m.	124.4	75.9	209.3
9:00 a.m.	129.3	61.4	248.0
10:00 a.m.	126.4	48.6	262.5
11:00 a.m.	137.9	81.9	236.0
12:00 p.m.	111.5	72.4	179.8
1:00 p.m.	88.3	46.7	161.0
2:00 p.m.	79.4	37.6	152.5
3:00 p.m.	75.4	41.1	135.3
4:00 p.m.	91.0	54.6	154.8
5:00 p.m.	126.0	101.1	169.5
6:00 p.m.	172.5	178.1	162.5
7:00 p.m.	148.1	155.7	134.8
8:00 p.m.	45.7	50.1	38.0
9:00 p.m.	24.7	27.7	19.5
10:00 p.m.	14.5	15.9	12.3
11:00 p.m.	8.6	9.7	6.8





Buffalo Bayou North Bank: Nature Play Area (Sabine Street Access)

Location Information			
Location Name	Buffalo Bayou North Bank: Nature Play Area (Sabine Street Access)		
Location Description	Shared-Use Path adjacent to Nature Play Area Connecting Buffalo Bayou Trail (Main Shared-Use Path) to Sabine Street		
Jurisdiction	City of Ho	uston	
Agency Deployed	Buffalo Bayou Partnership, Houston-Galveston Area Council, Texas Transportation Institute		
GPS Coordinates	29°45'42.	21"N, 95°22'36.31"W	
Surrounding Land Uses	North	Park, Institutional (City of Houston/Buffalo Bayou Partnership Maintenance Facilities, Fonde Recreation Center), Multi-Family Residential	
	South	Park, Multi-Family Residential	
	East	Park, Multi-Family Residential	
	West	Park	
What object was device secured to?	Light Post	#25 (between Lee and Joe Jamail Skatepark and Nature Play Area)	
Sidewalk Width	12'		
Buffer Width	N/A (Off-Road Shared-Use Path)		
Street Width	N/A (Off-Road Shared-Use Path)		
Parallel Parking	N/A (Off-Road Shared-Use Path)		
Landscaping or Trees	Yes		
Sidewalk Pavement Type	Concrete		
ADA Ramps	Yes		
Sidewalk Condition	Good		
Speed Limit	N/A (Off-F	Road Shared-Use Path)	
Street Lighting	Yes		
Street Traffic Volume	N/A (Off-F	Road Shared-Use Path)	
Transit	No		
Shade	No		
Have counts been collected by H-GAC at this location before?	No		
Notes	There is currently a Houston B-cycle bikeshare station about 250' east of Counter T2, at the northern end of the Sabine Street Bridge over Buffalo Bayou.		

- Average daily usage is 966 users/day.
- Usage tends to be significantly higher during weekends (1,483 users/day) than on weekdays (671 users/day).
- On weekdays, usage is highest in the evening (6:00 p.m. 8:00 p.m.).
- During weekends, usage remains relatively steady from late morning through the evening. It is highest midday (11:00 a.m. 1:00 p.m.) and in the mid-afternoon (2:00 p.m. 3:00 p.m.).
- Average daily usage recorded during the deployment period (966 users/day) was 46.4% higher than average daily usage recorded in February 2016 (660 users/day).

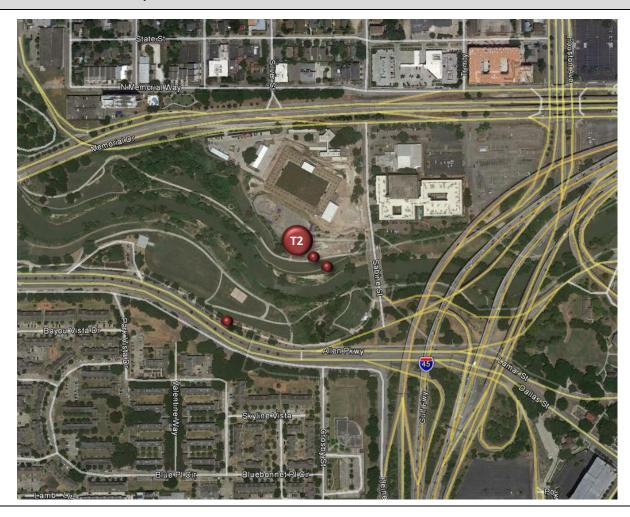




Image 17: Connection to Sabine Street Facing East



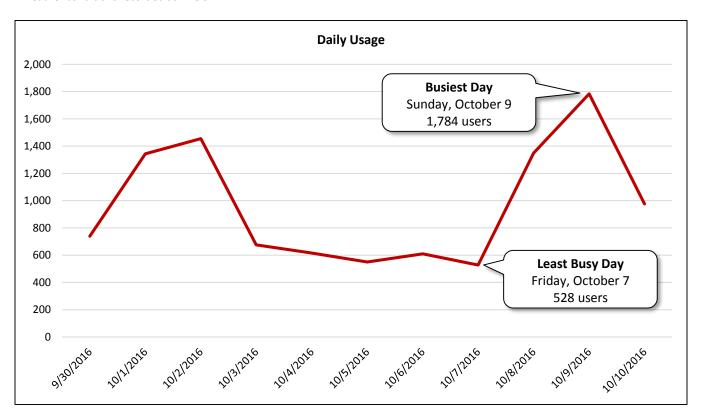
Image 18: Connection to Sabine Street Facing West

Daily Usage	
Buffalo Bayou North Bank: Nature Play Area (Sahine Street Acce	(22

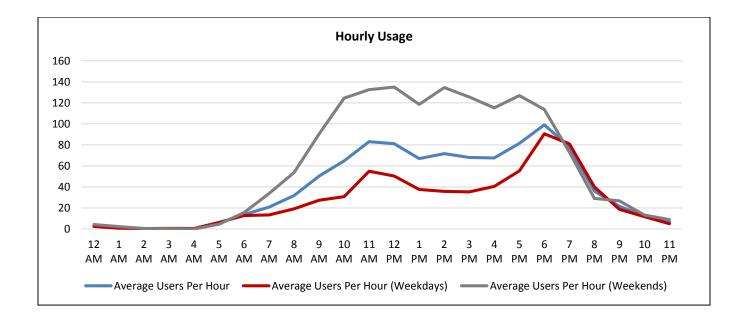
		Select Weather Data*		
Date	Users	High Temperature (°F)	Low Temperature (°F)	Precipitation (inches)
Friday, September 30, 2016	739	81	58	0
Saturday, October 1, 2016	1,343	82	60	Т
Sunday, October 2, 2016	1,455	86	65	0
Monday, October 3, 2016	676	87	62	0
Tuesday, October 4, 2016	616	90	66	0
Wednesday, October 5, 2016	550	91	73	Т
Thursday, October 6, 2016	610	90	72	0.01
Friday, October 7, 2016	528	91	70	0
Saturday, October 8, 2016	1,349	89	67	0
Sunday, October 9, 2016	1,784	82	59	0
Monday, October 10, 2016	976	85	53	0

Total	10,626
Average Daily Usage	966
Average Daily Usage (Weekday)	671
Average Daily Usage (Weekend)	1,483

^{*}Weather conditions recorded at KHOU.



Time of Day	Average Users Per Hour	Average Users Per Hour (Weekdays)	Average Users Per Hour (Weekends)
12:00 a.m.	3.1	2.4	4.3
1:00 a.m.	1.3	0.7	2.3
2:00 a.m.	0.5	0.4	0.5
3:00 a.m.	0.5	0.6	0.3
4:00 a.m.	0.3	0.4	0.0
5:00 a.m.	5.6	6.3	4.5
6:00 a.m.	13.7	12.7	15.5
7:00 a.m.	20.8	13.4	33.8
8:00 a.m.	31.7	19.1	53.8
9:00 a.m.	50.4	27.4	90.5
10:00 a.m.	64.8	30.7	124.5
11:00 a.m.	83.1	54.9	132.5
12:00 p.m.	81.1	50.3	135.0
1:00 p.m.	67.0	37.6	118.5
2:00 p.m.	71.6	35.7	134.5
3:00 p.m.	68.1	35.3	125.5
4:00 p.m.	67.6	40.4	115.3
5:00 p.m.	81.4	55.3	127.0
6:00 p.m.	99.0	90.6	113.8
7:00 p.m.	78.1	81.0	73.0
8:00 p.m.	36.0	40.0	29.0
9:00 p.m.	21.6	18.7	26.8
10:00 p.m.	12.3	11.7	13.3

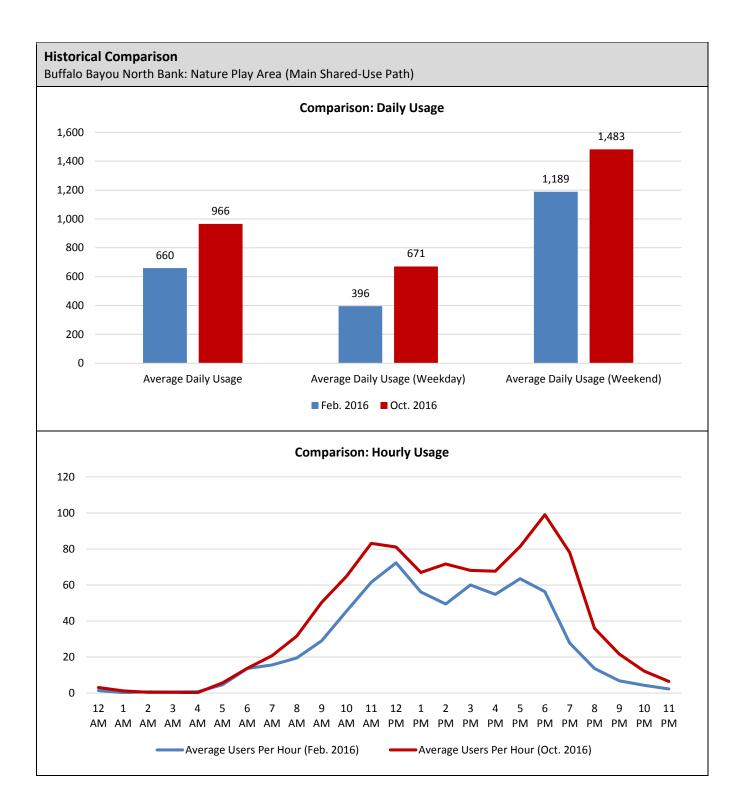


6.5

5.0

11:00 p.m.

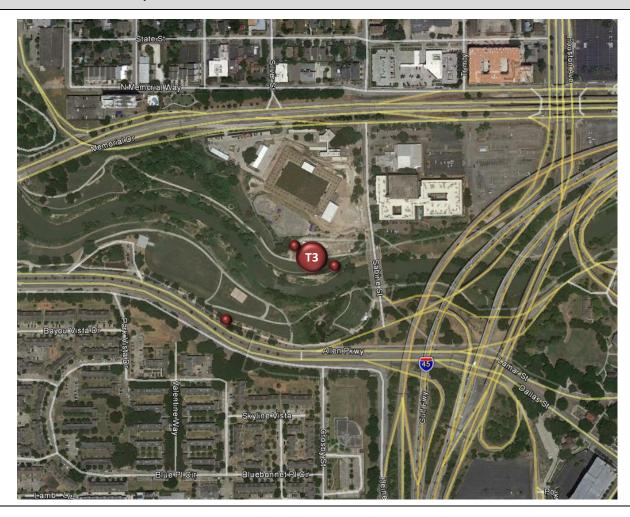
9.0



Buffalo Bayou North Bank: Nature Play Area (Main Shared-Use Path)

Location Information			
Location Name	Buffalo Bayou North Bank: Nature Play Area (Main Shared-Use Path)		
Location Description	Shared-Use Path along Buffalo Bayou: North Bank adjacent to the Nature Play Area (near Sabine Street)		
Jurisdiction	City of Ho	uston	
Agency Deployed	Buffalo Bayou Partnership, Houston-Galveston Area Council, Texas Transportation Institute		
GPS Coordinates	29°45'41.	47"N, 95°22'35.11"W	
Surrounding Land Uses	North	Park, Institutional (City of Houston/Buffalo Bayou Partnership Maintenance Facilities, Fonde Recreation Center), Multi-Family Residential	
	South	Park, Multi-Family Residential	
	East	Park, Multi-Family Residential	
	West	Park	
What object was device secured to?	Light Post	#28	
Sidewalk Width	10'		
Buffer Width	N/A (Off-Road Shared-Use Path)		
Street Width	N/A (Off-Road Shared-Use Path)		
Parallel Parking	N/A (Off-Road Shared-Use Path)		
Landscaping or Trees	Yes		
Sidewalk Pavement Type	Concrete		
ADA Ramps	Yes		
Sidewalk Condition	Good		
Speed Limit	N/A (Off-F	Road Shared-Use Path)	
Street Lighting	Yes		
Street Traffic Volume	N/A (Off-I	Road Shared-Use Path)	
Transit	No		
Shade	No		
Have counts been collected by H-GAC at this location before?	Yes (February 2016)		
Notes	There is currently a Houston B-cycle bikeshare station about 250' east of Counter T3, at the northern end of the Sabine Street Bridge over Buffalo Bayou.		

- Average daily usage is 598 users/day.
- Usage tends to be significantly higher during weekends (982 users/day) than on weekdays (379 users/day).
- On weekdays, usage is highest in the evening (6:00 p.m. 8:00 p.m.).
- During weekends, usage is highest in the late morning (10:00 a.m. 12:00 p.m.).
- Average daily usage during the deployment period (598 users/day) was 24.3% higher than average daily usage recorded in February 2016 (481 users/day).



Location Information: Photos



Image 19: Buffalo Bayou Trail near Nature Play Area Facing East



Image 20: Buffalo Bayou Trail near Nature Play Area **Facing West**

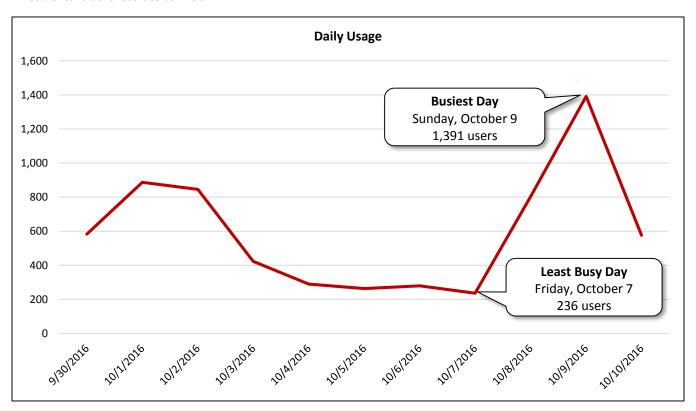
50

Daily Usage
Buffalo Bayou North Bank: Nature Play Area (Main Shared-Use Path)

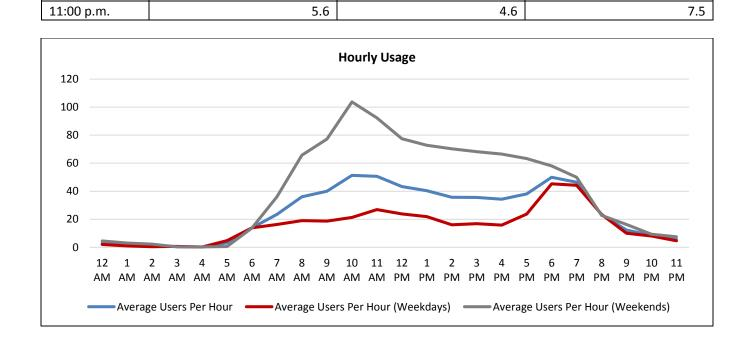
		Select Weather Data*		
Date	Users	High Temperature (°F)	Low Temperature (°F)	Precipitation (inches)
Friday, September 30, 2016	583	81	58	0
Saturday, October 1, 2016	887	82	60	Т
Sunday, October 2, 2016	846	86	65	0
Monday, October 3, 2016	423	87	62	0
Tuesday, October 4, 2016	290	90	66	0
Wednesday, October 5, 2016	263	91	73	Т
Thursday, October 6, 2016	279	90	72	0.01
Friday, October 7, 2016	236	91	70	0
Saturday, October 8, 2016	803	89	67	0
Sunday, October 9, 2016	1,391	82	59	0
Monday, October 10, 2016	576	85	53	0

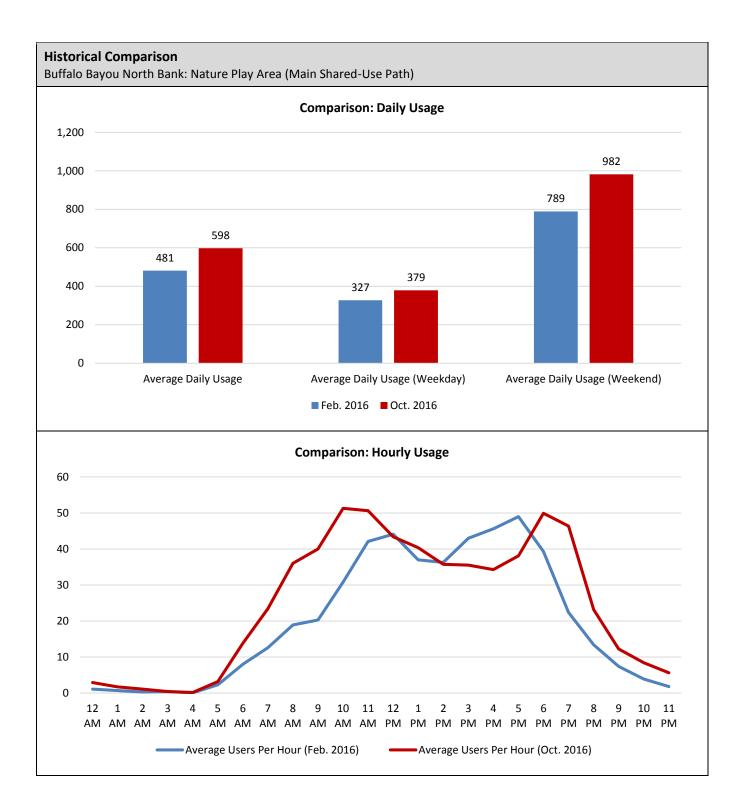
Total	6,577
Average Daily Usage	598
Average Daily Usage (Weekday)	379
Average Daily Usage (Weekend)	982

^{*}Weather conditions recorded at KHOU.



Time of Day Average Users Per Hour		Average Users Per Hour (Weekdays)	Average Users Per Hour (Weekends)	
12:00 a.m.	2.9	2.0	4.5	
1:00 a.m.	1.7	1.0	3.0	
2:00 a.m.	1.1	0.4	2.3	
3:00 a.m.	0.5	0.6	0.3	
4:00 a.m.	0.2	0.1	0.3	
5:00 a.m.	3.2	4.7	0.5	
6:00 a.m.	13.8	13.9	13.8	
7:00 a.m.	23.5	16.3	36.0	
8:00 a.m.	36.0	19.0	65.8	
9:00 a.m.	40.0	18.7	77.3	
10:00 a.m.	51.3	21.3	103.8	
11:00 a.m.	50.6	26.9	92.3	
12:00 p.m.	43.4	23.9	77.5	
1:00 p.m.	40.4	21.9	72.8	
2:00 p.m.	35.7	16.0	70.3	
3:00 p.m.	35.5	16.9	68.3	
4:00 p.m.	34.3	15.9	66.5	
5:00 p.m.	38.1	23.7	63.3	
6:00 p.m.	49.9	45.3	58.0	
7:00 p.m.	46.4	44.3	50.0	
8:00 p.m.	23.2	23.4	22.8	
9:00 p.m.	12.3	10.0	16.3	
10:00 p.m.	8.5	8.0	9.3	





Buffalo Bayou North Bank: Nature Play Area (Pedestrian Path)

Location Information				
Location Name	Buffalo Bayou North Bank: Nature Play Area (Pedestrian Path)			
Location Description	Pedestrians-Only Pathway along Buffalo Bayou: North Bank adjacent to the Nature Play Area (near Sabine Street)			
Jurisdiction	City of Ho	uston		
Agency Deployed		you Partnership, Houston-Galveston Area Council, nsportation Institute		
GPS Coordinates	29°45'41.3	30"N, 95°22'34.03"W		
Surrounding Land Uses	North Park, Institutional (City of Houston/Buffalo Bayou Partnership Maintenance Facilities, Fonde Recreation Center), Multi-Family Residential			
	South	Park, Multi-Family Residential		
	East	Park, Multi-Family Residential		
	West	Park		
What object was device secured to?	Pipe Nortl	n of Pedestrians-Only Pathway near the Nature Play Area		
Sidewalk Width	5'	· · · · · · · · · · · · · · · · · · ·		
Buffer Width	N/A (Off-Road Pedestrian Pathway)			
Street Width	N/A (Off-Road Pedestrian Pathway)			
Parallel Parking	N/A (Off-Road Pedestrian Pathway)			
Landscaping or Trees	No	No		
Sidewalk Pavement Type	Asphalt			
ADA Ramps	Yes			
Sidewalk Condition	Good			
Speed Limit	N/A (Off-Road Pedestrian Pathway)			
Street Lighting	No			
Street Traffic Volume	N/A (Off-Road Pedestrian Pathway)			
Transit	No			
Shade	No			
Have counts been collected by H-GAC at this location before?	Yes (February 2016)			
Notes	There is currently a Houston B-cycle bikeshare station about 250' east of Counter T4, at the northern end of the Sabine Street Bridge over Buffalo Bayou.			

- Average daily usage is 380 users/day.
- Usage tends to be significantly higher during weekends (577 users/day) than on weekdays (268 users/day).
- On weekdays, usage is highest in the evening (6:00 p.m. 7:00 p.m.).
- During weekends, usage is highest in the morning (9:00 a.m. 11:00 a.m.).
- Average daily usage during the deployment period (380 users/day) was 1.6% lower than usage recorded in February 2016 (386 users/day).

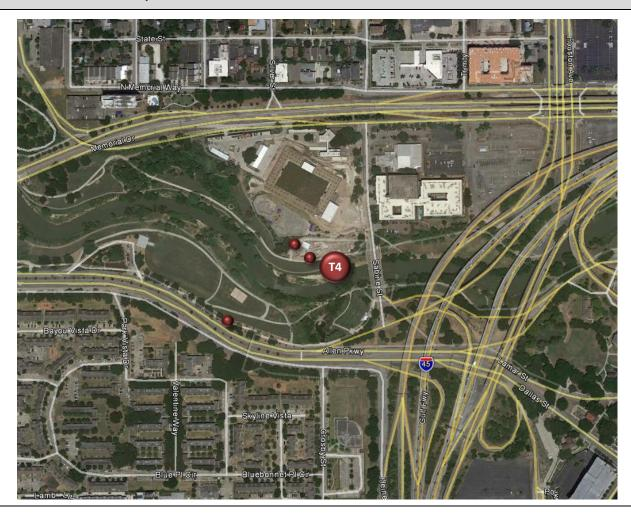




Image 21: Pedestrian Pathway near Nature Play Area Facing East



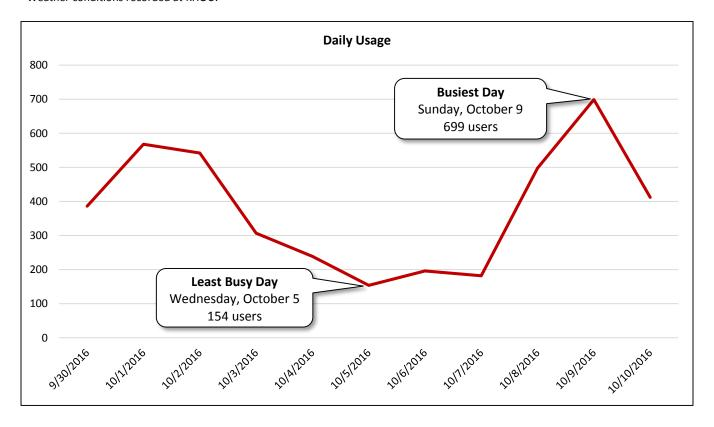
Image 22: Pedestrian Pathway near Nature Play Area Facing West

Daily Usage
Ruffalo Rayou North Rank: Nature Play Area (Pedestrian Path

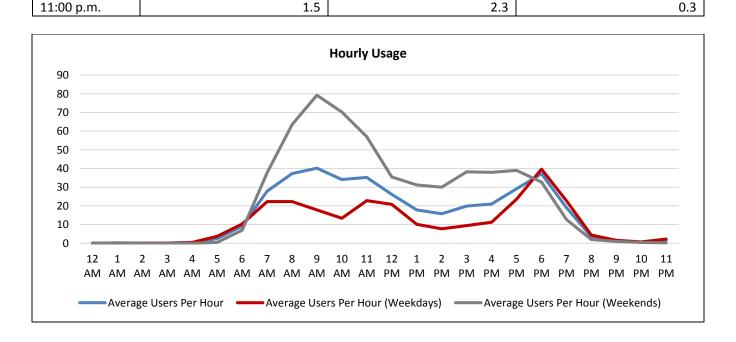
		Select Weather Data*		
Date	Users	High Temperature (°F)	Low Temperature (°F)	Precipitation (inches)
Friday, September 30, 2016	386	81	58	0
Saturday, October 1, 2016	568	82	60	Т
Sunday, October 2, 2016	542	86	65	0
Monday, October 3, 2016	307	87	62	0
Tuesday, October 4, 2016	239	90	66	0
Wednesday, October 5, 2016	154	91	73	Т
Thursday, October 6, 2016	196	90	72	0.01
Friday, October 7, 2016	182	91	70	0
Saturday, October 8, 2016	498	89	67	0
Sunday, October 9, 2016	699	82	59	0
Monday, October 10, 2016	412	85	53	0

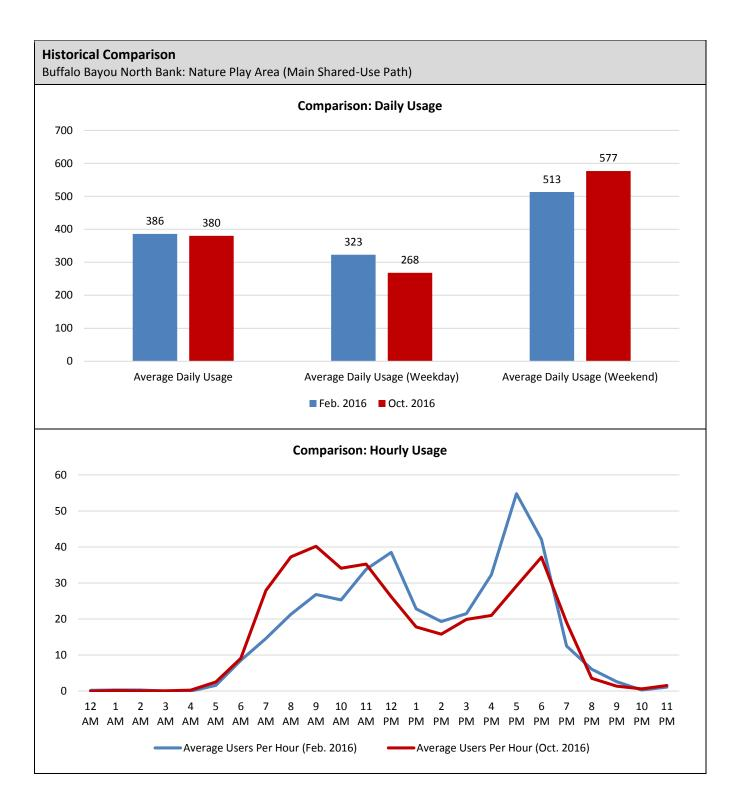
Total	4,183
Average Daily Usage	380
Average Daily Usage (Weekday)	268
Average Daily Usage (Weekend)	577

^{*}Weather conditions recorded at KHOU.



Time of Day Average Users Per Hour		Average Users Per Hour (Weekdays)	Average Users Per Hour (Weekends)	
12:00 a.m.	0.0	0.0	0.0	
1:00 a.m.	0.2	0.1	0.3	
2:00 a.m.	0.1	0.1	0.0	
3:00 a.m.	0.1	0.1	0.0	
4:00 a.m.	0.3	0.4	0.0	
5:00 a.m.	2.5	3.7	0.5	
6:00 a.m.	9.1	10.3	7.0	
7:00 a.m.	27.9	22.3	37.8	
8:00 a.m.	37.3	22.3	63.5	
9:00 a.m.	40.2	17.9	79.3	
10:00 a.m.	34.1	13.4	70.3	
11:00 a.m.	35.3	22.9	57.0	
12:00 p.m.	26.2	20.9	35.5	
1:00 p.m.	17.8	10.1	31.3	
2:00 p.m.	15.8	7.7	30.0	
3:00 p.m.	19.9	9.4	38.3	
4:00 p.m.	21.0	11.3	38.0	
5:00 p.m.	29.2	23.6	39.0	
6:00 p.m.	37.2	39.7	32.8	
7:00 p.m.	19.1	22.7	12.8	
8:00 p.m.	3.5	4.4	2.0	
9:00 p.m.	1.4	1.6	1.0	
10:00 p.m.	0.6	0.7	0.5	
11:00 p.m.	1.5	2.3	0.3	





Buffalo Bayou South Bank: Eleanor Tinsley Park

Location Information				
Location Name	Buffalo Bayou South Bank: Eleanor Tinsley Park			
Location Description	Shared-use path along Allen Parkway adjacent to Eleanor Tinsley Park, just west of the pedestrian bridge that crosses Allen Parkway.			
Jurisdiction	City of	Houston		
Agency Deployed		Bayou Partnership, Houston-Galveston Area Council, ransportation Institute		
GPS Coordinates	29°45'3	38.27"N, 95°22'40.76"W		
Surrounding Land Uses	North Park, Institutional (City of Houston/Buffalo Bayou Partnership Maintenance Facilities, Fonde Rec. Center), Multi-Family Resid.			
	South	Multi-Family Residential		
	East	Park, Multi-Family Residential		
	West	Park, Multi-Family Residential		
What object was device secured to?	Light Po	ost between Allen Parkway and Shared-Use Path		
Sidewalk Width	10'			
Buffer Width	10'	10'		
Street Width	6 main lanes + adjacent parking area (Construction to reconfigure Allen Parkway was almost complete during the deployment period.)			
Parallel Parking	No			
Landscaping or Trees	Yes	Yes		
Sidewalk Pavement Type	Concre	Concrete		
ADA Ramps	Yes			
Sidewalk Condition	Good			
Speed Limit	40 miles per hour			
Street Lighting	Yes			
Street Traffic Volume	41,804 (1800 Allen Parkway: City of Houston – 2013)			
Transit	No			
Shade	Yes			
Have counts been collected by H-GAC at this location before?	Yes (October 2014 and February 2016)			
Notes	Since the pedestrian/bicycle counter at this location reached maximum capacity during a previous deployment, data was retrieved on October 6, 2016 and Counter T5 was immediately redeployed.			

- Average daily usage is 1,539 users/day.
- Usage tends to be significantly higher during weekends (2,140 users/day) than on weekdays (1,195 users/day).
- On weekdays, usage is highest in the evening (6:00 p.m. 8:00 p.m.).
- During weekends, usage peaks in the late morning (10:00 a.m. 11:00 a.m.).
- Average daily usage during the deployment period (1,539 users/day) was 1.9% lower than average daily usage recorded in February 2016 (1,569 users/day), but 114.6% higher than that recorded in October 2014 (717 users/day).

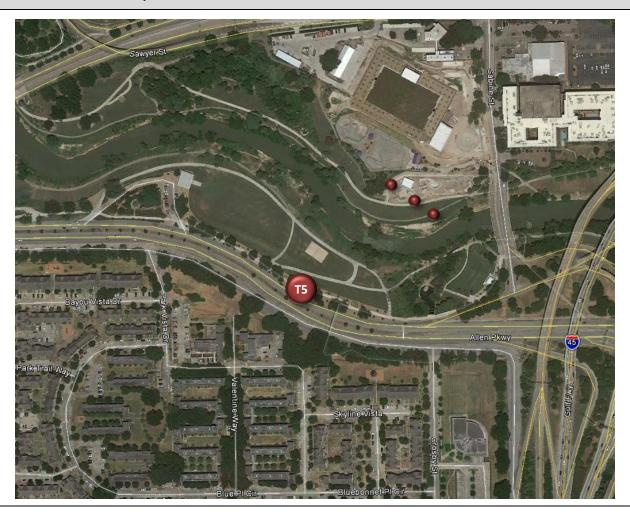




Image 23: Shared-Use Path near Eleanor Tinsley Park Facing East



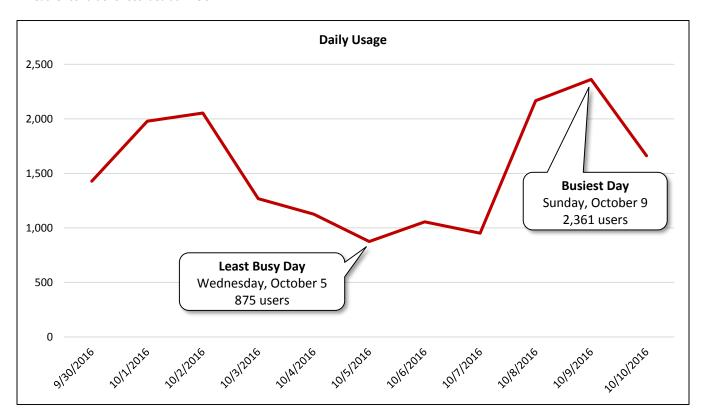
Image 24: Shared-Use Path near Eleanor Tinsley Park Facing West

Daily Usage	
Buffalo Bayou South Bank: Eleanor Tinsley Pa	ark

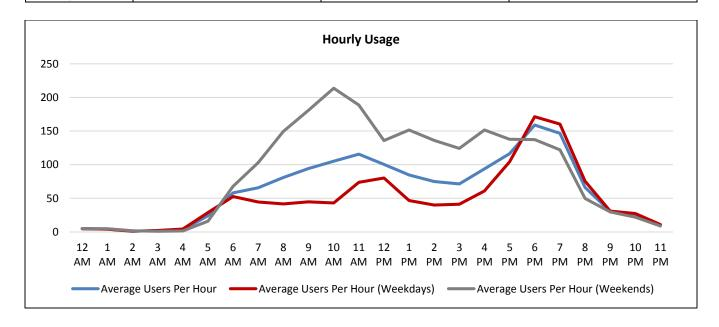
		Select Weather Data*		
Date	Users	High Temperature (°F)	Low Temperature (°F)	Precipitation (inches)
Friday, September 30, 2016	1,428	81	58	0
Saturday, October 1, 2016	1,979	82	60	Т
Sunday, October 2, 2016	2,053	86	65	0
Monday, October 3, 2016	1,268	87	62	0
Tuesday, October 4, 2016	1,126	90	66	0
Wednesday, October 5, 2016	875	91	73	Т
Thursday, October 6, 2016	1,056	90	72	0.01
Friday, October 7, 2016	951	91	70	0
Saturday, October 8, 2016	2,166	89	67	0
Sunday, October 9, 2016	2,361	82	59	0
Monday, October 10, 2016	1,661	85	53	0

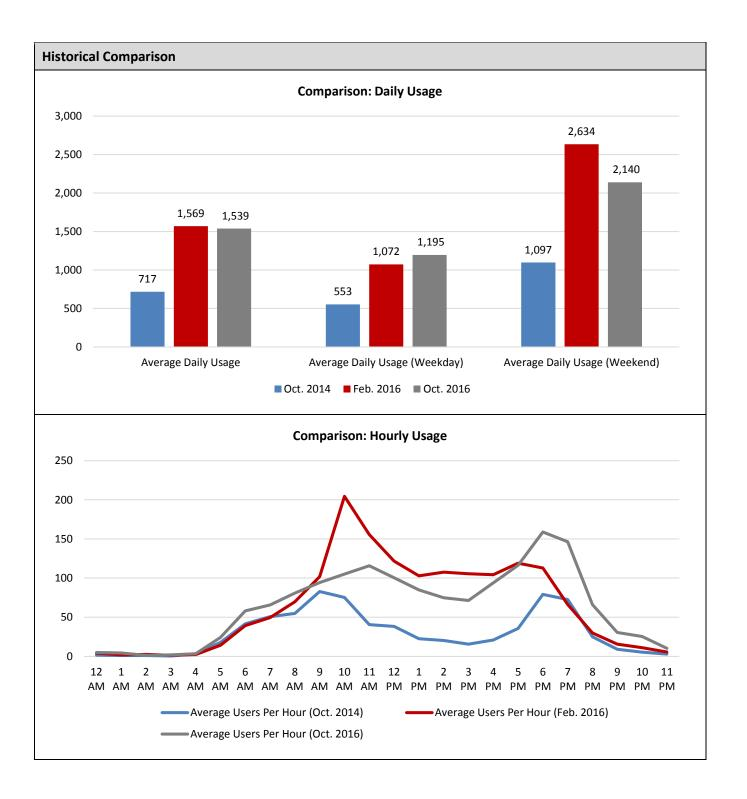
Total	16,924
Average Daily Usage	1,539
Average Daily Usage (Weekday)	1,195
Average Daily Usage (Weekend)	2,140

^{*}Weather conditions recorded at KHOU.



Time of Day	Average Users Per Hour	Average Users Per Hour (Weekdays)	Average Users Per Hour (Weekends)
12:00 a.m.	4.8	4.7	5.0
1:00 a.m.	4.3	4.0	4.8
2:00 a.m.	1.3	1.0	1.8
3:00 a.m.	1.8	2.3	1.0
4:00 a.m.	3.4	4.4	1.5
5:00 a.m.	24.1	28.7	16.0
6:00 a.m.	58.1	52.6	67.8
7:00 a.m.	65.7	44.4	103.0
8:00 a.m.	80.8	41.6	149.5
9:00 a.m.	94.2	44.7	180.8
10:00 a.m.	105.2	43.1	213.8
11:00 a.m.	115.6	73.9	188.8
12:00 p.m.	100.5	80.3	135.8
1:00 p.m.	84.8	46.7	151.5
2:00 p.m.	74.9	40.0	136.0
3:00 p.m.	71.4	41.1	124.3
4:00 p.m.	93.8	60.9	151.5
5:00 p.m.	116.4	104.1	137.8
6:00 p.m.	158.9	171.3	137.3
7:00 p.m.	146.5	160.4	122.0
8:00 p.m.	66.1	75.4	49.8
9:00 p.m.	30.5	30.9	29.8
10:00 p.m.	25.5	27.4	22.0
11:00 p.m.	10.2	11.0	8.8





Memorial Drive Westbound: West of Shepherd Drive

Location Information				
Location Name	Memorial Drive Westbound: West of Shepherd Drive			
Location Description	Sidewa	Sidewalk along Memorial Drive Westbound West of Shepherd Drive		
Jurisdiction	City of	Houston		
Agency Deployed	Housto	n-Galveston Area Council, Texas Transportation Institute		
GPS Coordinates	29°45'4	13.42"N, 95°24'37.00"W		
Surrounding Land Uses	North	Open Space, Institutional (Children's Center), Multi-Family Residential		
	South	Buffalo Bayou, Single-Family Residential		
	East	Open Space, St. Thomas High School, Buffalo Bayou Park		
	West	Open Space, Multi-Family Residential		
What object was device secured to?	Sign Po	st (Lane Ends: Merge Right)		
Sidewalk Width	4'	4'		
Buffer Width	5'			
Street Width	Four-Lane Divided Roadway (+ entrance/exit ramps to Shepherd Drive)			
Parallel Parking	No			
Landscaping or Trees	Yes			
Sidewalk Pavement Type	Concrete			
ADA Ramps	Yes			
Sidewalk Condition	Fair (Some Unevenness)			
Speed Limit	40 mile	s per hour		
Street Lighting	Yes			
Street Traffic Volume	31,620 (4800 Memorial Drive: TxDOT – 2012)			
Transit	Nearby (METRO Bus Stops about 400' East at Shepherd Drive/Memorial Drive)			
Shade	No			
Have counts been collected by H-GAC at this location before?	No			

- Average daily usage is 133 users/day.
- Usage tends to be higher during weekends (235 users/day) than on weekdays (74 users/day).
- Usage was particularly high on Saturday, October 1, 2016 between 5:30 a.m. and 8:00 a.m., when 417 users passed the counter. High usage could have been associated with the Komen Race for the Cure, which was held on Saturday, October 1, 2016. Registration was from 6:30 a.m. to 8:00 a.m., and races began at 8:00 a.m. Activity was also high at Counter T8 during this time period, which was deployed on the opposite side of Memorial Drive.
- On weekdays, usage is highest in the evening (6:00 p.m. 8:00 p.m.).
- During weekends, usage is highest in the morning (6:00 a.m. 7:00 a.m.). Usage was particularly high the morning of Saturday, October 1, 2016 (see note above).

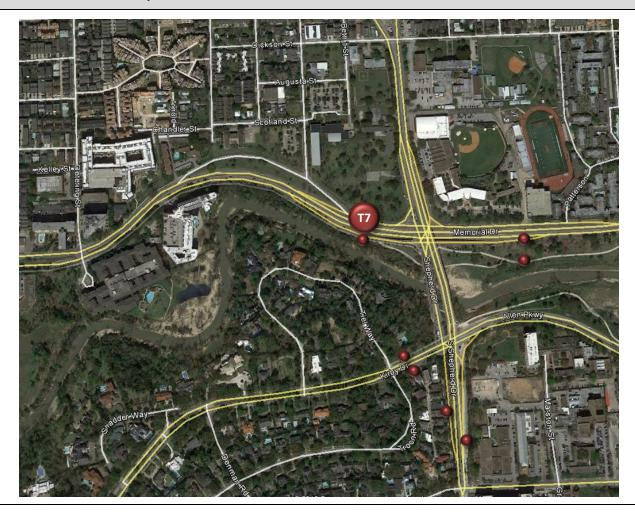




Image 25: Sidewalk along Memorial Drive Westbound West of Shepherd Drive Facing East



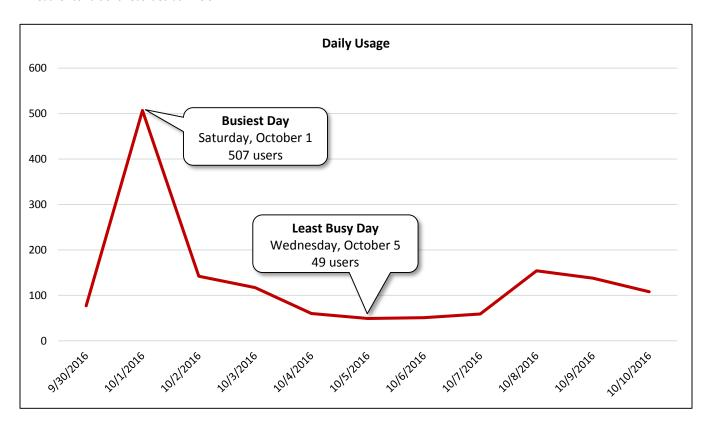
Image 26: Sidewalk along Memorial Drive Westbound West of Shepherd Drive Facing West

Daily Usage
Memorial Drive Westbound: West of Shepherd Drive

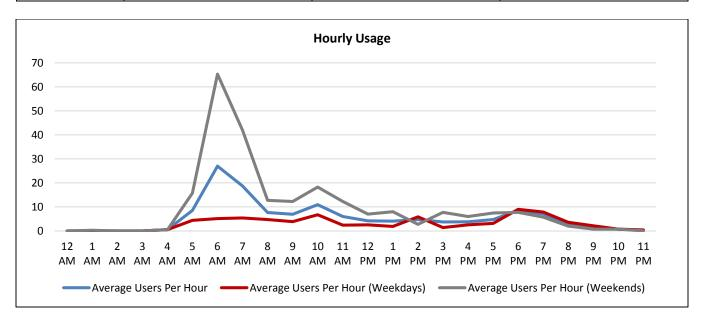
		Select Weather Data*		
Date	Users	High Temperature (°F)	Low Temperature (°F)	Precipitation (inches)
Friday, September 30, 2016	77	81	58	0
Saturday, October 1, 2016	507	82	60	Т
Sunday, October 2, 2016	142	86	65	0
Monday, October 3, 2016	117	87	62	0
Tuesday, October 4, 2016	60	90	66	0
Wednesday, October 5, 2016	49	91	73	Т
Thursday, October 6, 2016	51	90	72	0.01
Friday, October 7, 2016	59	91	70	0
Saturday, October 8, 2016	154	89	67	0
Sunday, October 9, 2016	138	82	59	0
Monday, October 10, 2016	108	85	53	0

Total	1,462
Average Daily Usage	133
Average Daily Usage (Weekday)	74
Average Daily Usage (Weekend)	235

^{*}Weather conditions recorded at KHOU.



Hourly Usage Memorial Drive Westbound: West of Shepherd Drive				
Time of Day	Average Users Per Hour	Average Users Per Hour (Weekdays)	Average Users Per Hour (Weekends)	
12:00 a.m.	0.0	0.0	0.0	
1:00 a.m.	0.1	0.0	0.3	
2:00 a.m.	0.0	0.0	0.0	
3:00 a.m.	0.0	0.0	0.0	
4:00 a.m.	0.5	0.6	0.5	
5:00 a.m.	8.5	4.4	15.8	
6:00 a.m.	27.0	5.1	65.3	
7:00 a.m.	18.7	5.4	42.0	
8:00 a.m.	7.6	4.7	12.8	
9:00 a.m.	6.9	3.9	12.3	
10:00 a.m.	10.9	6.7	18.3	
11:00 a.m.	6.0	2.4	12.3	
12:00 p.m.	4.2	2.6	7.0	
1:00 p.m.	4.1	1.9	8.0	
2:00 p.m.	4.7	5.9	2.8	
3:00 p.m.	3.7	1.4	7.8	
4:00 p.m.	3.8	2.6	6.0	
5:00 p.m.	4.7	3.1	7.5	
6:00 p.m.	8.5	9.0	7.8	
7:00 p.m.	7.1	7.9	5.8	
8:00 p.m.	3.0	3.6	2.0	
9:00 p.m.	1.6	2.1	0.8	
10:00 p.m.	0.7	0.7	0.8	
11:00 p.m.	0.3	0.4	0.0	



Memorial Drive Eastbound: West of Shepherd Drive

Location Information			
Location Name	Memorial Drive Eastbound: West of Shepherd Drive		
Location Description	Sidewa	lk along Memorial Drive Eastbound West of Shepherd Drive	
Jurisdiction	City of	Houston	
Agency Deployed	Housto	n-Galveston Area Council, Texas Transportation Institute	
GPS Coordinates	29°45'4	2.31"N, 95°24'38.04"W	
Surrounding Land Uses	North Open Space, Institutional (Children's Center), Multi-Family Residential		
	South	Buffalo Bayou, Single-Family Residential	
	East	Open Space, St. Thomas High School, Buffalo Bayou Park	
	West	Open Space, Multi-Family Residential	
What object was device secured to?	Light Po	ost (#211622)	
Sidewalk Width	4'		
Buffer Width	4.5'		
Street Width	Four-Lane Divided Roadway (+ entrance/exit ramps to Shepherd Drive)		
Parallel Parking	No		
Landscaping or Trees	Yes		
Sidewalk Pavement Type	Concrete		
ADA Ramps	Yes		
Sidewalk Condition	Good		
Speed Limit	40 miles per hour		
Street Lighting	Yes		
Street Traffic Volume	31,620 (4800 Memorial Drive: TxDOT – 2012)		
Transit	Nearby (METRO Bus Stops about 650' East at Shepherd Drive/Memorial Drive)		
Shade	Intermittent		
Have counts been collected by H-GAC at this location before?	No		

- Average daily usage is 387 users/day.
- Usage tends to be higher during weekends (761 users/day) than on weekdays (174 users/day).
- Usage was particularly high on Saturday, October 1, 2016 between 5:30 a.m. and 9:00 a.m., when 401 users passed the counter. High usage could have been associated with the Komen Race for the Cure, which was held on Saturday, October 1, 2016. Registration was from 6:30 a.m. to 8:00 a.m., and races began at 8:00 a.m. Activity was also high at Counter T7 during this time period, which was deployed on the opposite side of Memorial Drive.
- On weekdays, usage is highest in the evening (6:00 p.m. 8:00 p.m.).
- During weekends, usage is highest in the morning (7:00 a.m. 10:00 a.m.). Usage was particularly high the morning of Saturday, October 1, 2016 (see note above).

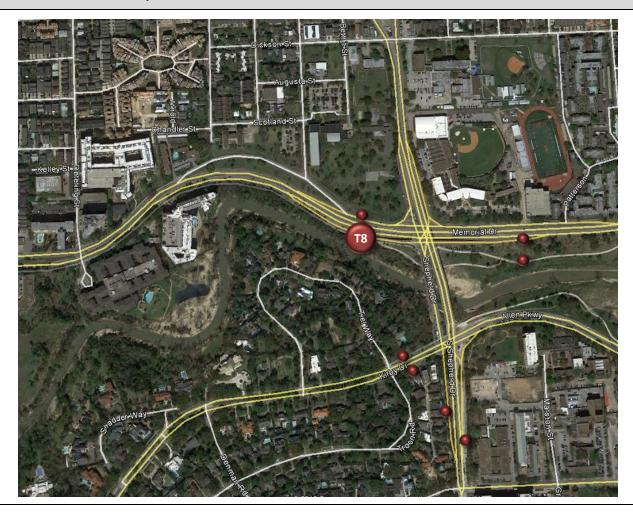




Image 27: Sidewalk along Memorial Drive Eastbound West of Shepherd Drive Facing East



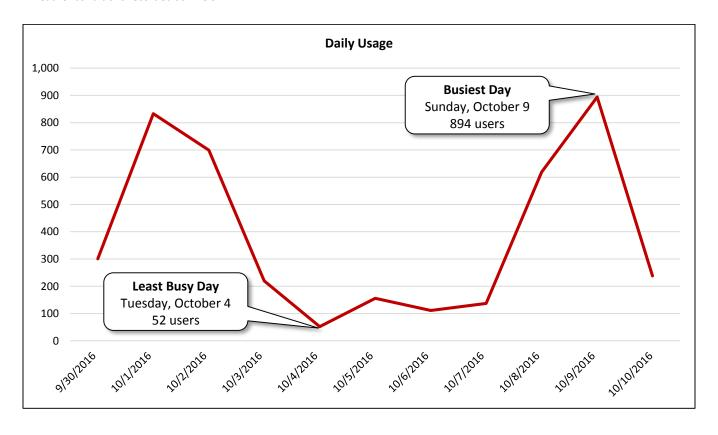
Image 28: Sidewalk along Memorial Drive Eastbound West of Shepherd Drive Facing West

Daily Usage
Memorial Drive Eastbound: West of Shepherd Drive

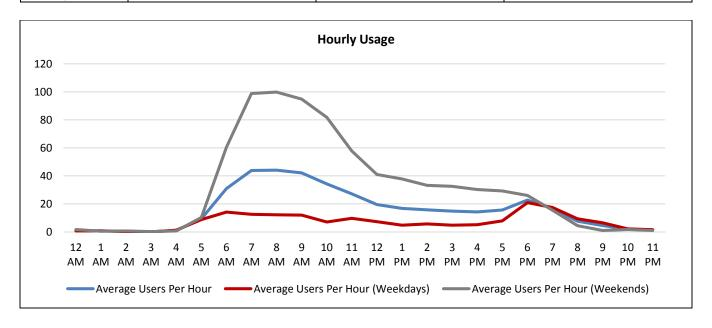
		Select Weather Data*		
Date	Users	High Temperature (°F)	Low Temperature (°F)	Precipitation (inches)
Friday, September 30, 2016	301	81	58	0
Saturday, October 1, 2016	833	82	60	Т
Sunday, October 2, 2016	699	86	65	0
Monday, October 3, 2016	220	87	62	0
Tuesday, October 4, 2016	52	90	66	0
Wednesday, October 5, 2016	156	91	73	Т
Thursday, October 6, 2016	111	90	72	0.01
Friday, October 7, 2016	137	91	70	0
Saturday, October 8, 2016	619	89	67	0
Sunday, October 9, 2016	894	82	59	0
Monday, October 10, 2016	238	85	53	0

Total	4,260
Average Daily Usage	387
Average Daily Usage (Weekday)	174
Average Daily Usage (Weekend)	761

^{*}Weather conditions recorded at KHOU.



Hourly Usage Memorial Drive Eastbound: West of Shepherd Drive				
Time of Day	Average Users Per Hour	Average Users Per Hour (Weekdays)	Average Users Per Hour (Weekends)	
12:00 a.m.	1.1	0.7	1.8	
1:00 a.m.	0.7	0.9	0.5	
2:00 a.m.	0.5	0.3	0.8	
3:00 a.m.	0.1	0.0	0.3	
4:00 a.m.	1.1	1.3	0.8	
5:00 a.m.	9.4	8.9	10.3	
6:00 a.m.	31.0	14.1	60.5	
7:00 a.m.	43.9	12.6	98.8	
8:00 a.m.	44.1	12.3	99.8	
9:00 a.m.	42.1	12.0	94.8	
10:00 a.m.	34.3	7.1	81.8	
11:00 a.m.	27.2	9.7	57.8	
12:00 p.m.	19.5	7.3	41.0	
1:00 p.m.	16.8	4.9	37.8	
2:00 p.m.	15.7	5.7	33.3	
3:00 p.m.	14.9	4.9	32.5	
4:00 p.m.	14.3	5.1	30.3	
5:00 p.m.	15.6	7.9	29.3	
6:00 p.m.	22.7	20.9	26.0	
7:00 p.m.	16.7	17.4	15.5	
8:00 p.m.	7.6	9.4	4.5	
9:00 p.m.	4.5	6.6	1.0	
10:00 p.m.	2.0	2.1	1.8	
11:00 p.m.	1.4	1.6	1.0	



Memorial Drive Eastbound at East Terrace Drive

Location Information		
Location Name	Memorial Drive Eastbound at East Terrace Drive	
Location Description	Sidewalk along Memorial Drive Eastbound East of East Terrace Drive	
Jurisdiction	City of Houston	
Agency Deployed	Houston-Galveston Area Council, Texas Transportation Institute	
GPS Coordinates	29°45'44.38"N, 95°25'27.03"W	
Surrounding Land Uses	North	Single-Family Residential
	South	Single-Family Residential
	East	Single-Family Residential, Multi-Family Residential, Office
	West	Single-Family Residential, Memorial Park
What object was device secured to?	Sign Post (No Parking)	
Sidewalk Width	6'	
Buffer Width	2'	
Street Width	Six-Lane Divided Roadway	
Parallel Parking	No	
Landscaping or Trees	Yes	
Sidewalk Pavement Type	Concrete	
ADA Ramps	Yes	
Sidewalk Condition	Good	
Speed Limit	35 miles per hour	
Street Lighting	Yes	
Street Traffic Volume	48,678 (5650 Memorial Drive: City of Houston – 2009)	
Transit	Nearby (METRO Bus Stop 200' East along Memorial Drive Eastbound)	
Shade	Intermittent	
Have counts been collected by H-GAC at this location before?	No	

- Average daily usage is 171 users/day.
- Usage tends to be significantly higher during weekends (309 users/day) than on weekdays (92 users/day).
- On weekdays, usage is highest midday (11:00 a.m. 12:00 p.m.).
- During weekends, usage is highest in the morning (6:00 a.m. 10:00 a.m.). Usage is particularly high on Saturday mornings.

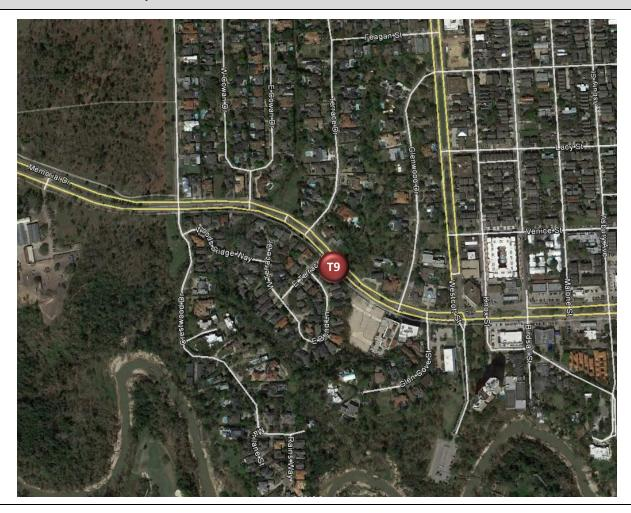




Image 29: Sidewalk along Memorial Drive Eastbound at East Terrace Drive Facing East



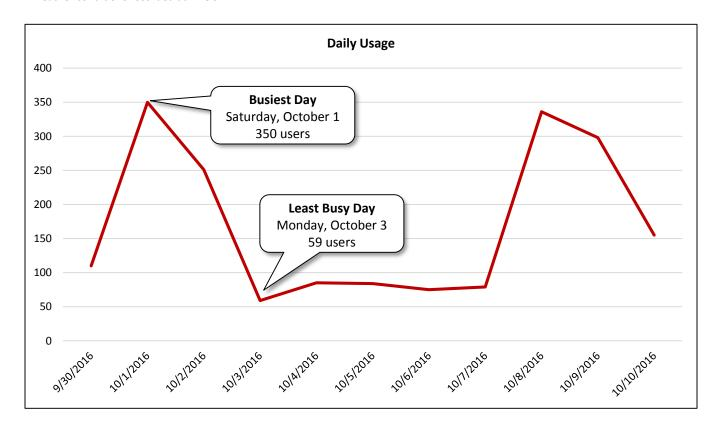
Image 30: Sidewalk along Memorial Drive Eastbound at East Terrace Drive Facing West

Daily Usage
Mamorial Drive Easthound at East Terrace Drive

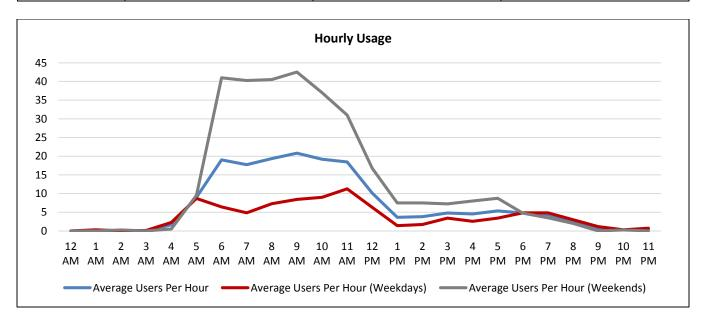
		Select Weather Data*		
Date	Users	High Temperature (°F)	Low Temperature (°F)	Precipitation (inches)
Friday, September 30, 2016	110	81	58	0
Saturday, October 1, 2016	350	82	60	Т
Sunday, October 2, 2016	251	86	65	0
Monday, October 3, 2016	59	87	62	0
Tuesday, October 4, 2016	85	90	66	0
Wednesday, October 5, 2016	84	91	73	Т
Thursday, October 6, 2016	75	90	72	0.01
Friday, October 7, 2016	79	91	70	0
Saturday, October 8, 2016	336	89	67	0
Sunday, October 9, 2016	298	82	59	0
Monday, October 10, 2016	155	85	53	0

Total	1,882
Average Daily Usage	171
Average Daily Usage (Weekday)	92
Average Daily Usage (Weekend)	309

^{*}Weather conditions recorded at KHOU.



Hourly Usage Memorial Drive Eastbound at East Terrace Drive				
Time of Day	Average Users Per Hour	Average Users Per Hour (Weekdays)	Average Users Per Hour (Weekends)	
12:00 a.m.	0.0	0.0	0.0	
1:00 a.m.	0.2	0.3	0.0	
2:00 a.m.	0.1	0.0	0.3	
3:00 a.m.	0.1	0.1	0.0	
4:00 a.m.	1.6	2.3	0.5	
5:00 a.m.	9.0	8.7	9.5	
6:00 a.m.	19.0	6.4	41.0	
7:00 a.m.	17.7	4.9	40.3	
8:00 a.m.	19.4	7.3	40.5	
9:00 a.m.	20.8	8.4	42.5	
10:00 a.m.	19.2	9.0	37.0	
11:00 a.m.	18.5	11.3	31.0	
12:00 p.m.	10.1	6.3	16.8	
1:00 p.m.	3.6	1.4	7.5	
2:00 p.m.	3.8	1.7	7.5	
3:00 p.m.	4.8	3.4	7.3	
4:00 p.m.	4.5	2.6	8.0	
5:00 p.m.	5.4	3.4	8.8	
6:00 p.m.	4.8	4.9	4.8	
7:00 p.m.	4.4	4.9	3.5	
8:00 p.m.	2.6	3.0	2.0	
9:00 p.m.	0.7	1.1	0.0	
10:00 p.m.	0.3	0.3	0.3	
11:00 p.m.	0.5	0.7	0.0	



Kirby Drive Southbound: West of Shepherd Drive

Location Information				
Location Name	Kirby Drive Southbound: West of Shepherd Drive			
Location Description	Sidewa	Sidewalk along Kirby Drive Southbound West of Shepherd Drive		
Jurisdiction	City of	Houston		
Agency Deployed	Housto	n-Galveston Area Council, Texas Transportation Institute		
GPS Coordinates	29°45'3	33.83"N, 95°24'34.18"W		
Surrounding Land Uses	North	Single-Family Residential, Buffalo Bayou Park		
	South	Single-Family Residential, Institutional (The Center), Multi-Family Residential		
	East	Single-Family Residential, Buffalo Bayou Park, Autry Park, Institutional (The Center)		
	West	Single-Family Residential		
What object was device secured to?	Sign Po	st (Speed Limit)		
Sidewalk Width	5'			
Buffer Width	7'			
Street Width	Four-Lane Divided Roadway			
Parallel Parking	No			
Landscaping or Trees	Yes			
Sidewalk Pavement Type	Concrete			
ADA Ramps	Yes	Yes		
Sidewalk Condition	Good			
Speed Limit	35 mile	s per hour		
Street Lighting	Yes			
Street Traffic Volume	28,840 (800 Kirby Drive: TxDOT – 2012)			
Transit	Nearby (METRO Bus Stop 150' East along Kirby Drive Northbound)			
Shade	Intermittent			
Have counts been collected by H-GAC at this location before?	No			

- Average daily usage is 237 users/day.
- Usage tends to be significantly higher during weekends (384 users/day) than on weekdays (153 users/day).
- Usage was particularly high on Saturday, October 1, 2016 between 6:00 a.m. and 8:00 a.m., when 306 users passed the counter. High usage could have been associated with the Komen Race for the Cure, which was held on Saturday, October 1, 2016. Registration was from 6:30 a.m. to 8:00 a.m., and races began at 8:00 a.m.
- On weekdays, usage is highest in the morning (6:00 a.m. 7:00 a.m.). There is also an increase in usage during the evening hours (5:00 p.m. 7:00 p.m.).
- During weekends, usage is highest in the morning (6:00 a.m. 8:00 a.m.). Usage was particularly high the morning of Saturday, October 1, 2016 (see note above).

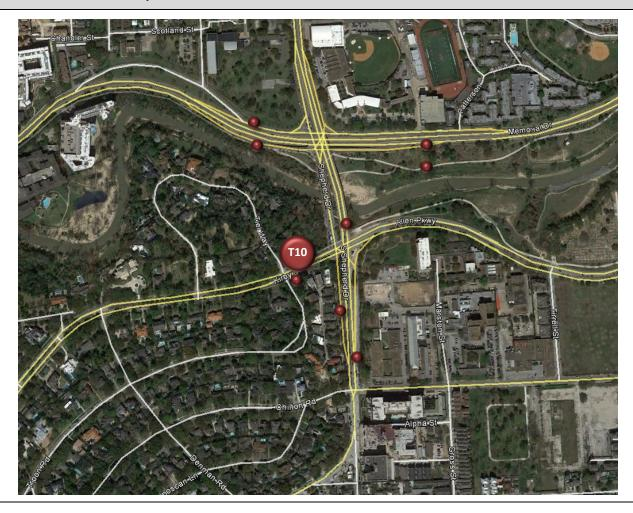




Image 31: Sidewalk along Kirby Drive Southbound West of Shepherd Drive Facing East/North



Image 32: Sidewalk along Kirby Drive Southbound West of Shepherd Drive Facing West/South

Daily Usage
Kirby Drive Southbound: West of Shepherd Drive

Select Weather Data* Date Users **High Temperature Low Temperature** Precipitation (°F) (°F) (inches) Friday, September 30, 2016 Т Saturday, October 1, 2016 Sunday, October 2, 2016 Monday, October 3, 2016 Tuesday, October 4, 2016 Wednesday, October 5, 2016 Т 0.01 Thursday, October 6, 2016 Friday, October 7, 2016

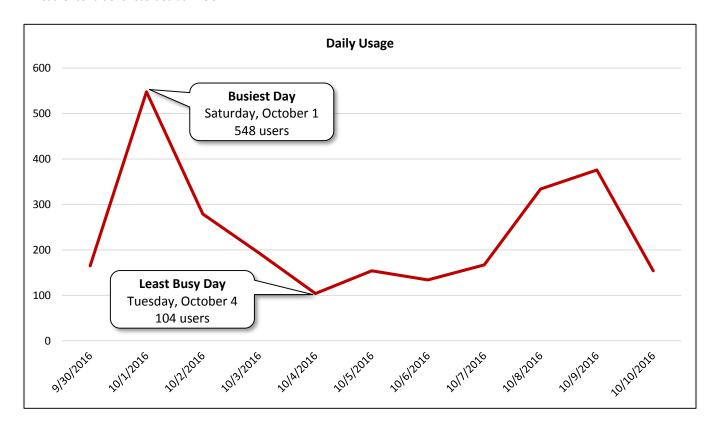
Total	2,608
Average Daily Usage	237
Average Daily Usage (Weekday)	153
Average Daily Usage (Weekend)	384

^{*}Weather conditions recorded at KHOU.

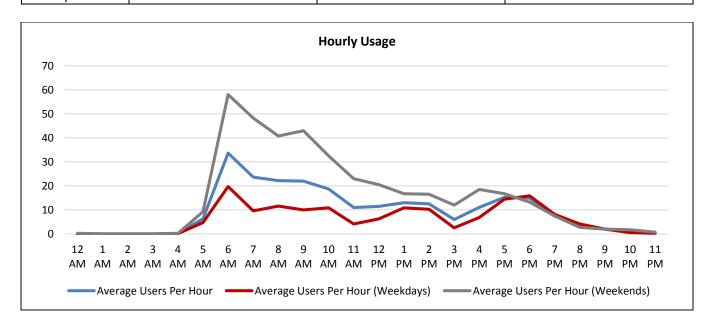
Saturday, October 8, 2016

Monday, October 10, 2016

Sunday, October 9, 2016



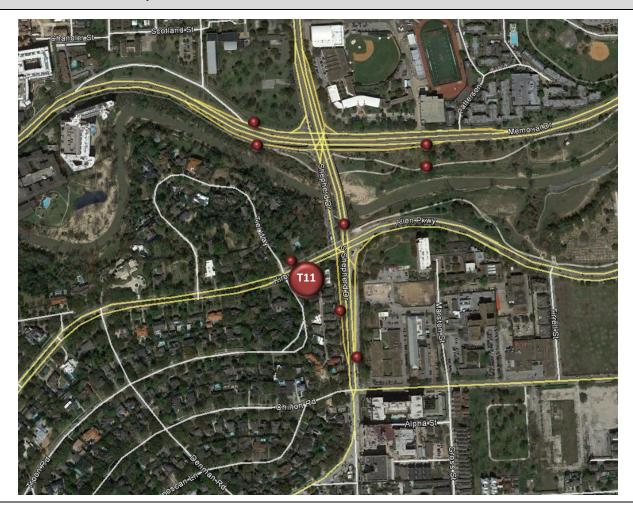
Hourly Usage Kirby Drive Southbound: West of Shepherd Drive					
Time of Day	Average Users Per Hour	Average Users Per Hour (Weekdays)	Average Users Per Hour (Weekends)		
12:00 a.m.	0.1	0.0	0.3		
1:00 a.m.	0.0	0.0	0.0		
2:00 a.m.	0.0	0.0	0.0		
3:00 a.m.	0.0	0.0	0.0		
4:00 a.m.	0.2	0.1	0.3		
5:00 a.m.	6.4	4.7	9.3		
6:00 a.m.	33.6	19.7	58.0		
7:00 a.m.	23.6	9.6	48.3		
8:00 a.m.	22.2	11.6	40.8		
9:00 a.m.	22.0	10.0	43.0		
10:00 a.m.	18.7	10.9	32.5		
11:00 a.m.	11.0	4.1	23.0		
12:00 p.m.	11.5	6.3	20.5		
1:00 p.m.	13.0	10.9	16.8		
2:00 p.m.	12.5	10.3	16.5		
3:00 p.m.	6.0	2.6	12.0		
4:00 p.m.	11.1	6.9	18.5		
5:00 p.m.	15.3	14.4	16.8		
6:00 p.m.	14.9	15.9	13.3		
7:00 p.m.	7.9	8.1	7.5		
8:00 p.m.	3.6	4.1	2.8		
9:00 p.m.	2.0	2.0	2.0		
10:00 p.m.	1.0	0.6	1.8		
11:00 p.m.	0.5	0.3	0.8		



Kirby Drive Northbound: West of Shepherd Drive

Location Information	Location Information			
Location Name	Kirby Drive Northbound: West of Shepherd Drive			
Location Description	Sidewa	Sidewalk along Kirby Drive Northbound West of Shepherd Drive		
Jurisdiction	City of	Houston		
Agency Deployed	Housto	n-Galveston Area Council/Texas Transportation Institute		
GPS Coordinates	2 9°45'3	33.47"N, 95°24'33.72"W		
Surrounding Land Uses	North	Single-Family Residential, Buffalo Bayou Park		
	South	Single-Family Residential, Institutional (The Center), Multi-Family Residential		
	East	Single-Family Residential, Buffalo Bayou Park, Autry Park, Institutional (The Center)		
	West	Single-Family Residential		
What object was device secured to?	Light Po	ost (#201453)		
Sidewalk Width	5'			
Buffer Width	5'			
Street Width	Four-Lane Divided Roadway			
Parallel Parking	No			
Landscaping or Trees	Yes			
Sidewalk Pavement Type	Concre	Concrete		
ADA Ramps	Yes			
Sidewalk Condition	Good			
Speed Limit	35 mile	s per hour		
Street Lighting	Yes			
Street Traffic Volume	28,840 (800 Kirby Drive: TxDOT – 2012)			
Transit	Nearby (METRO Bus Stop 90' East along Kirby Drive Northbound)			
Shade	Yes			
Have counts been collected by H-GAC at this location before?	No			

- Average daily usage is 64 users/day.
- Usage tends to be higher during weekends (86 users/day) than on weekdays (52 users/day).
- On weekdays, usage is highest in the evening (6:00 p.m. 7:00 p.m.).
- During weekends, usage is highest in the late morning (10:00 a.m. 11:00 a.m.).



Location Information: Photos



Image 33: Sidewalk along Kirby Drive Northbound West of Shepherd Drive Facing East/North



Image 34: Sidewalk along Kirby Drive Northbound West of Shepherd Drive Facing West/South

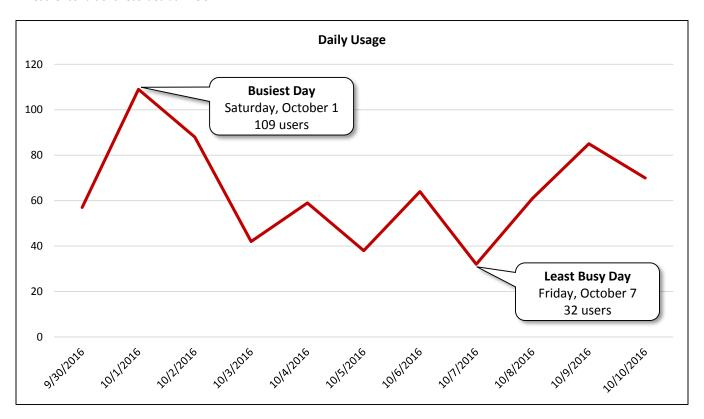
81

Daily Usage
Kirby Drive Northbound: West of Shepherd Drive

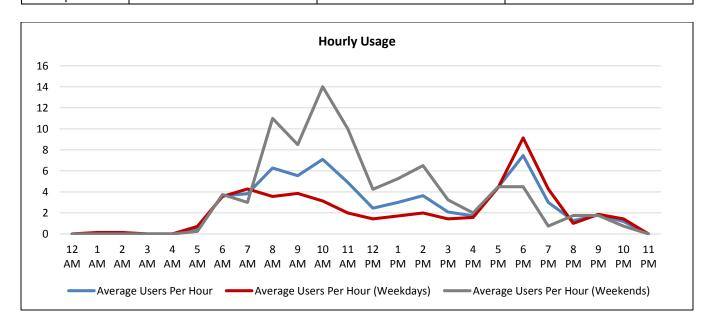
		Select Weather Data*		
Date	Users	High Temperature (°F)	Low Temperature (°F)	Precipitation (inches)
Friday, September 30, 2016	57	81	58	0
Saturday, October 1, 2016	109	82	60	Т
Sunday, October 2, 2016	88	86	65	0
Monday, October 3, 2016	42	87	62	0
Tuesday, October 4, 2016	59	90	66	0
Wednesday, October 5, 2016	38	91	73	Т
Thursday, October 6, 2016	64	90	72	0.01
Friday, October 7, 2016	32	91	70	0
Saturday, October 8, 2016	61	89	67	0
Sunday, October 9, 2016	85	82	59	0
Monday, October 10, 2016	70	85	53	0

Total	705
Average Daily Usage	64
Average Daily Usage (Weekday)	52
Average Daily Usage (Weekend)	86

^{*}Weather conditions recorded at KHOU.



Hourly Usage Kirby Drive Northbound: West of Shepherd Drive			
Time of Day	Average Users Per Hour	Average Users Per Hour (Weekdays)	Average Users Per Hour (Weekends)
12:00 a.m.	0.0	0.0	0.0
1:00 a.m.	0.1	0.1	0.0
2:00 a.m.	0.1	0.1	0.0
3:00 a.m.	0.0	0.0	0.0
4:00 a.m.	0.0	0.0	0.0
5:00 a.m.	0.5	0.7	0.3
6:00 a.m.	3.6	3.6	3.8
7:00 a.m.	3.8	4.3	3.0
8:00 a.m.	6.3	3.6	11.0
9:00 a.m.	5.5	3.9	8.5
10:00 a.m.	7.1	3.1	14.0
11:00 a.m.	4.9	2.0	10.0
12:00 p.m.	2.5	1.4	4.3
1:00 p.m.	3.0	1.7	5.3
2:00 p.m.	3.6	2.0	6.5
3:00 p.m.	2.1	1.4	3.3
4:00 p.m.	1.7	1.6	2.0
5:00 p.m.	4.5	4.4	4.5
6:00 p.m.	7.5	9.1	4.5
7:00 p.m.	3.0	4.3	0.8
8:00 p.m.	1.3	1.0	1.8
9:00 p.m.	1.8	1.9	1.8
10:00 p.m.	1.2	1.4	0.8
11:00 p.m.	0.0	0.0	0.0



Shepherd Drive Southbound: South of Kirby Drive/Allen Parkway

Location Information			
Location Name	Shepherd Drive Southbound: South of Kirby Drive/Allen Parkway		
Location Description	Sidewalk along Shepherd Drive Southbound (Entrance Ramp) South of Kirby Drive/Allen Parkway		
Jurisdiction	City of	Houston	
Agency Deployed	Housto	n-Galveston Area Council, Texas Transportation Institute	
GPS Coordinates	29°45'3	30.35"N, 95°24'31.15"W	
Surrounding Land Uses	North	Single-Family Residential, Institutional (The Center), Autry Park, Buffalo Bayou Park	
	South	Single-Family Residential, Multi-Family Residential, Commercial/Retail	
	East	Institutional (The Center), Multi-Family Residential	
	West	Single-Family Residential	
What object was device secured to?	Sign Po	st (Yield Ahead)	
Sidewalk Width	4'		
Buffer Width	8'		
Street Width	Four-Lane Divided Roadway (+ entrance/exit ramps to Shepherd Drive)		
Parallel Parking	No		
Landscaping or Trees	Yes		
Sidewalk Pavement Type	Concre	te	
ADA Ramps	Yes		
Sidewalk Condition	Good		
Speed Limit	35 mile	s per hour	
Street Lighting	Yes		
Street Traffic Volume	33,710 (1010 S. Shepherd Drive: City of Houston – 2009)		
Transit	Nearby (METRO Bus Stop 150' North along Shepherd Drive)		
Shade	Intermittent		
Have counts been collected by H-GAC at this location before?	No		

- Average daily usage is 104 users/day.
- Usage tends to be higher during weekends (189 users/day) than on weekdays (56 users/day).
- There was unusually high usage on Sunday, October 9, 2016, especially between 10:00 a.m. and 12:00 p.m. During that period, 238 users passed Counter T12.
- On weekdays, usage is highest in the late morning (10:00 a.m. 11:00 a.m.).
- During weekends, usage is highest in the late morning (10:00 a.m. 11:00 a.m.). This could be skewed by unusually high usage on Sunday, October 9, 2016 during that period (see note above).

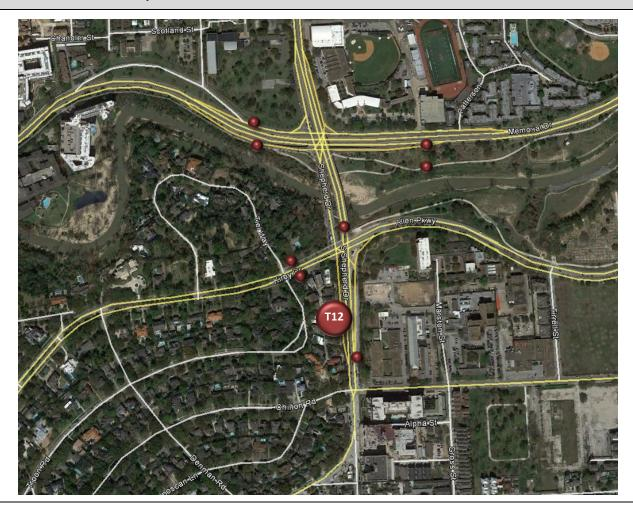




Image 35: Sidewalk along Shepherd Drive Southbound South of Kirby Drive/Allen Parkway Facing North



Image 36: Sidewalk along Shepherd Drive Southbound South of Kirby Drive/Allen Parkway Facing South

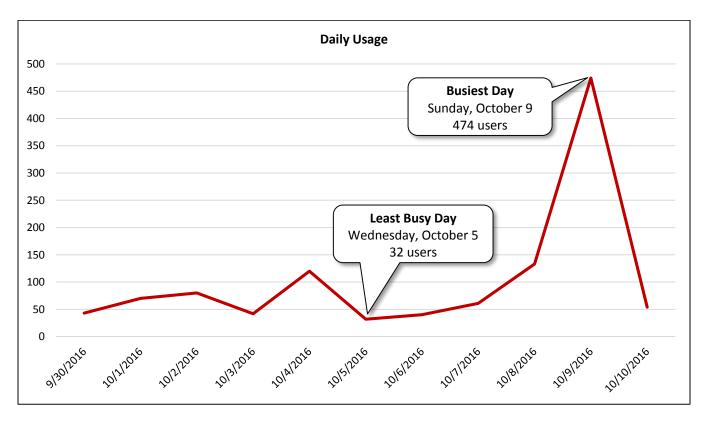
Dail	v	ш	Sa	gρ
Dui			30	

Shepherd Drive Southbound: South of Kirby Drive/Allen Parkway

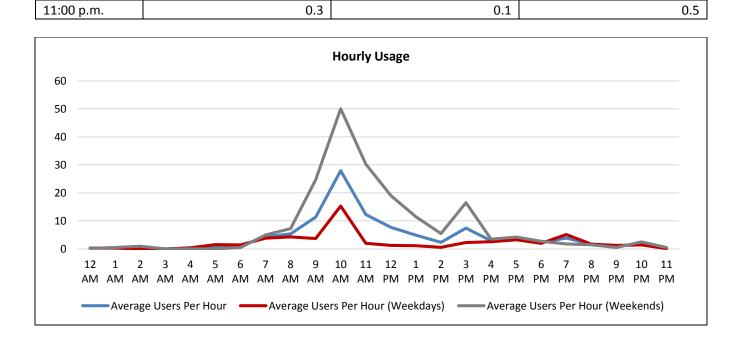
		Select Weather Data*		
Date	Users	High Temperature (°F)	Low Temperature (°F)	Precipitation (inches)
Friday, September 30, 2016	43	81	58	0
Saturday, October 1, 2016	70	82	60	Т
Sunday, October 2, 2016	80	86	65	0
Monday, October 3, 2016	42	87	62	0
Tuesday, October 4, 2016	120	90	66	0
Wednesday, October 5, 2016	32	91	73	Т
Thursday, October 6, 2016	40	90	72	0.01
Friday, October 7, 2016	61	91	70	0
Saturday, October 8, 2016	133	89	67	0
Sunday, October 9, 2016	474	82	59	0
Monday, October 10, 2016	54	85	53	0

Total	1,149
Average Daily Usage	104
Average Daily Usage (Weekday)	56
Average Daily Usage (Weekend)	189

^{*}Weather conditions recorded at KHOU.



Time of Day	Average Users Per Hour	Average Users Per Hour (Weekdays)	Average Users Per Hour (Weekends)
12:00 a.m.	0.3	0.3	0.3
1:00 a.m.	0.4	0.3	0.
2:00 a.m.	0.4	0.0	1.0
3:00 a.m.	0.0	0.0	0.0
4:00 a.m.	0.3	0.4	0.0
5:00 a.m.	1.0	1.6	0.0
6:00 a.m.	1.1	1.4	0
7:00 a.m.	4.3	3.9	5.0
8:00 a.m.	5.4	4.3	7.:
9:00 a.m.	11.4	3.7	24.5
10:00 a.m.	27.9	15.3	50.0
11:00 a.m.	12.3	2.0	30.:
12:00 p.m.	7.7	1.3	19.0
1:00 p.m.	4.9	1.1	11.5
2:00 p.m.	2.4	0.6	5.5
3:00 p.m.	7.5	2.3	16.
4:00 p.m.	2.9	2.6	3.
5:00 p.m.	3.6	3.3	4.3
6:00 p.m.	2.3	2.0	2.
7:00 p.m.	3.9	5.1	1.3
8:00 p.m.	1.6	1.7	1.
9:00 p.m.	1.0	1.3	0.
10:00 p.m.	1.8	1.4	2.



87

Shepherd Drive Northbound: South of Kirby Drive/Allen Parkway

Location Information	Location Information			
Location Name	Shepherd Drive Northbound: South of Kirby Drive/Allen Parkway			
Location Description	Sidewalk along Shepherd Drive Northbound (Exit Ramp) South of Kirby Drive/Allen Parkway			
Jurisdiction	City of	Houston		
Agency Deployed	Housto	n-Galveston Area Council, Texas Transportation Institute		
GPS Coordinates	29°45'2	27.25"N, 95°24'29.78"W		
Surrounding Land Uses	North	Institutional (The Center), Autry Park, Buffalo Bayou Park, Single-Family Residential		
	South	Multi-Family Residential, Single-Family Residential, Commercial/Retail		
	East	Institutional (The Center), Multi-Family Residential		
	West	Single-Family Residential		
What object was device secured to?	Light Po	ost (#211586)		
Sidewalk Width	4'			
Buffer Width	2'			
Street Width	Four-Lane Divided Roadway (+ entrance/exit ramps to Shepherd Drive)			
Parallel Parking	No			
Landscaping or Trees	Yes			
Sidewalk Pavement Type	Concre	te		
ADA Ramps	Yes			
Sidewalk Condition	Fair (Sc	ome Unevenness)		
Speed Limit	35 mile	es per hour		
Street Lighting	Yes			
Street Traffic Volume	33,710 (1010 S. Shepherd Drive: City of Houston – 2009)			
Transit	Nearby (METRO Bus Stop 150' South at Shepherd Dr. Southbound/Chilton Rd./W. Dallas St.)			
Shade	Intermittent			
Have counts been collected by H-GAC at this location before?	No			

- Average daily usage is 88 users/day.
- Usage tends to be higher during weekends (136 users/day) than on weekdays (60 users/day).
- There was unusually high usage on Saturday, October 1, 2016 between 6:00 a.m. and 8:00 a.m., when 112 users passed Counter T13. High usage could have been associated with the Komen Race for the Cure, which was held on Saturday, October 1, 2016. Registration was from 6:30 a.m. to 8:00 a.m., and races began at 8:00 a.m.
- On weekdays, usage is highest in the morning (8:00 a.m. 10:00 a.m.). During weekends, usage is highest in the late morning (10:00 a.m. 11:00 a.m.). This could be skewed by unusually high usage on Sunday, October 9, 2016 during that period (see note above).

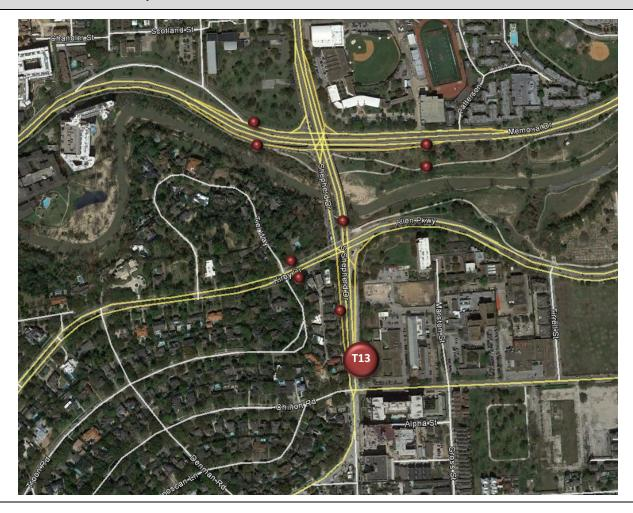




Image 37: Sidewalk along Shepherd Drive Northbound South of Kirby Drive/Allen Parkway Facing North




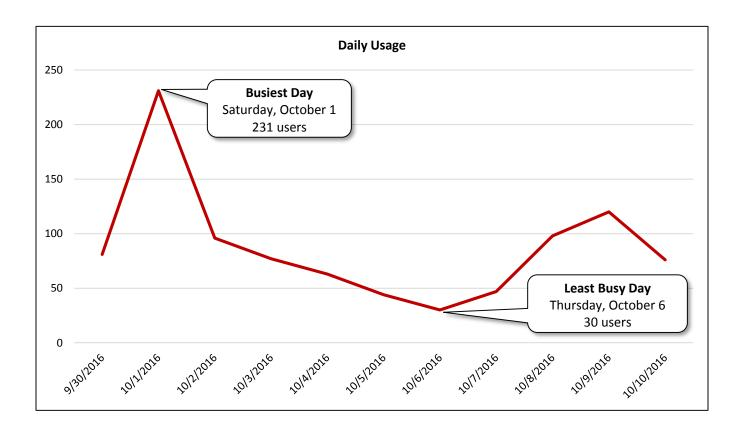
Image 38: Sidewalk along Shepherd Drive Northbound South of Kirby Drive/Allen Parkway Facing South

Daily Usage
Shepherd Drive Northbound: South of Kirby Drive/Allen Parkway

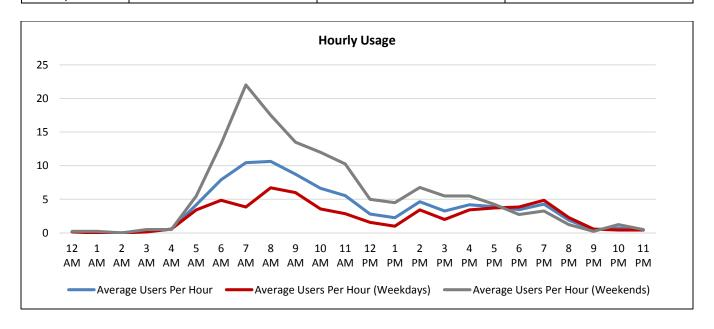
		Select Weather Data*		
Date	Users	High Temperature (°F)	Low Temperature (°F)	Precipitation (inches)
Friday, September 30, 2016	81	81	58	0
Saturday, October 1, 2016	231	82	60	Т
Sunday, October 2, 2016	96	86	65	0
Monday, October 3, 2016	77	87	62	0
Tuesday, October 4, 2016	63	90	66	0
Wednesday, October 5, 2016	44	91	73	Т
Thursday, October 6, 2016	30	90	72	0.01
Friday, October 7, 2016	47	91	70	0
Saturday, October 8, 2016	98	89	67	0
Sunday, October 9, 2016	120	82	59	0
Monday, October 10, 2016	76	85	53	0

Total	963
Average Daily Usage	88
Average Daily Usage (Weekday)	60
Average Daily Usage (Weekend)	136

^{*}Weather conditions recorded at KHOU.



Time of Day	Average Users Per Hour	Average Users Per Hour (Weekdays)	Average Users Per Hour (Weekends)
12:00 a.m.	0.2	0.1	0.3
1:00 a.m.	0.1	0.0	0.3
2:00 a.m.	0.0	0.0	0.0
3:00 a.m.	0.3	0.1	0.5
4:00 a.m.	0.5	0.6	0.5
5:00 a.m.	4.2	3.4	5.5
6:00 a.m.	7.9	4.9	13.3
7:00 a.m.	10.5	3.9	22.0
8:00 a.m.	10.6	6.7	17.5
9:00 a.m.	8.7	6.0	13.5
10:00 a.m.	6.6	3.6	12.0
11:00 a.m.	5.5	2.9	10.3
12:00 p.m.	2.8	1.6	5.0
1:00 p.m.	2.3	1.0	4.5
2:00 p.m.	4.6	3.4	6.8
3:00 p.m.	3.3	2.0	5.5
4:00 p.m.	4.2	3.4	5.5
5:00 p.m.	3.9	3.7	4.3
6:00 p.m.	3.5	3.9	2.8
7:00 p.m.	4.3	4.9	3.3
8:00 p.m.	1.9	2.3	1.3
9:00 p.m.	0.5	0.6	0.3
10:00 p.m.	0.7	0.4	1.3
11:00 p.m.	0.5	0.4	0.5



Pedestrian/Bicycle Bridge at Shepherd Drive

Location Information			
Location Name	Pedestrian/Bicycle Bridge at Shepherd Drive		
Location Description	Pedestrian/Bicycle Bridge under Shepherd Drive across Buffalo Bayou (connects Buffalo Bayou Trail: North Bank and Buffalo Bayou Trail: South Bank)		
Jurisdiction	City of	Houston	
Agency Deployed	Buffalo	Bayou Partnership	
GPS Coordinates	29°45 '3	36.18"N, 95°24'30.69"W	
Surrounding Land Uses	North	Buffalo Bayou Park, St. Thomas High School	
	South	Buffalo Bayou Park, Autry Park, Single-Family Residential, Institutional (The Center)	
	East	Buffalo Bayou Park, Autry Park, Institutional (The Center)	
	West	Single-Family Residential	
What object was device secured to?	Bridge	Railing (Southwest Corner of Bridge)	
Sidewalk Width	13'		
Buffer Width	N/A (Off-Road Shared-Use Path)		
Street Width	N/A (Off-Road Shared-Use Path)		
Parallel Parking	N/A (Off-Road Shared-Use Path)		
Landscaping or Trees	Yes		
Sidewalk Pavement Type	Bridge: Wood Adjacent Shared-Use Path: Concrete		
ADA Ramps	Yes		
Sidewalk Condition	Good		
Speed Limit	N/A (O	ff-Road Shared-Use Path)	
Street Lighting	Yes		
Street Traffic Volume	N/A (Off-Road Shared-Use Path)		
Transit	Nearby (METRO Bus Stop 225' South at Shepherd Drive Northbound/Allen Parkway)		
Shade	Yes		
Have counts been collected by H-GAC at this location before?	No		

- Average daily usage is 952 users/day.
- Usage tends to be significantly higher during weekends (1,519 users/day) than on weekdays (628 users/day).
- On weekdays, usage is highest in the evening (6:00 p.m. 7:00 p.m.).
- During weekends, usage is highest in the morning (9:00 a.m. 11:00 a.m.).

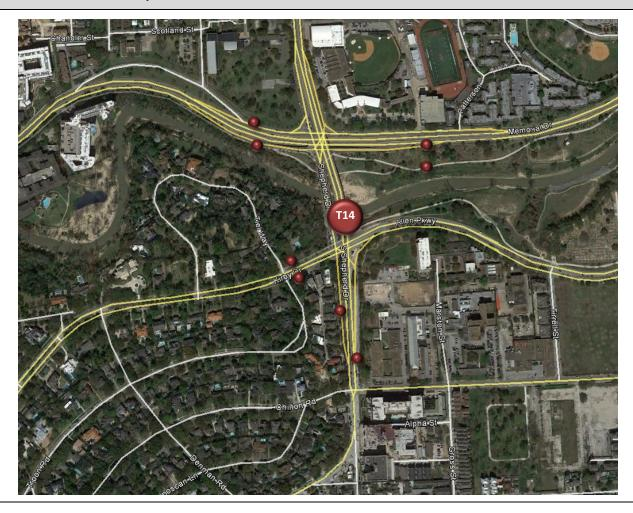




Image 39: Pedestrian/Bicycle Bridge under Shepherd Drive Facing North



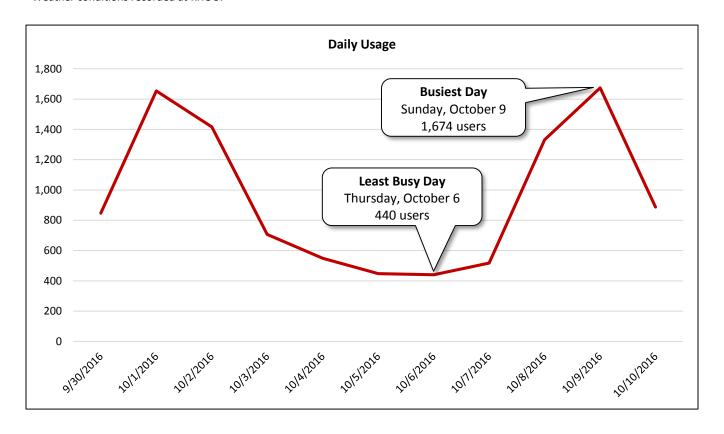
Image 40: Pedestrian/Bicycle Bridge under Shepherd Drive Facing South

Daily Usage	
Pedestrian/Ricycle Bridge at Shenherd Di	rive

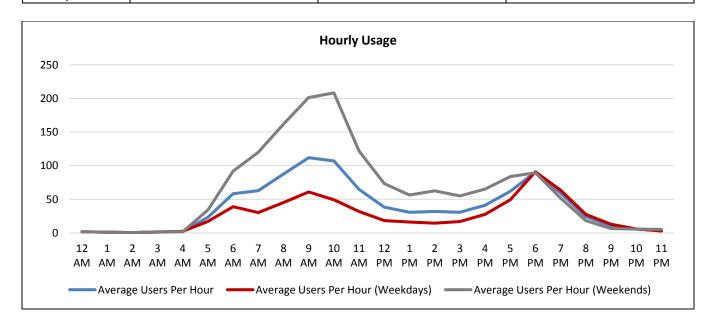
		Select Weather Data*		
Date	Users	High Temperature (°F)	Low Temperature (°F)	Precipitation (inches)
Friday, September 30, 2016	847	81	58	0
Saturday, October 1, 2016	1,654	82	60	Т
Sunday, October 2, 2016	1,416	86	65	0
Monday, October 3, 2016	706	87	62	0
Tuesday, October 4, 2016	549	90	66	0
Wednesday, October 5, 2016	448	91	73	Т
Thursday, October 6, 2016	440	90	72	0.01
Friday, October 7, 2016	517	91	70	0
Saturday, October 8, 2016	1,332	89	67	0
Sunday, October 9, 2016	1,674	82	59	0
Monday, October 10, 2016	887	85	53	0

Total	10,470
Average Daily Usage	952
Average Daily Usage (Weekday)	628
Average Daily Usage (Weekend)	1,519

^{*}Weather conditions recorded at KHOU.



Hourly Usage Pedestrian/Bicycle Bridge at Shepherd Drive						
Time of Day	Average Users Per Hour	Average Users Per Hour (Weekdays)	Average Users Per Hour (Weekends)			
12:00 a.m.	1.7	1.7	1.8			
1:00 a.m.	1.1	1.1	1.0			
2:00 a.m.	0.5	0.6	0.5			
3:00 a.m.	1.4	1.1	1.8			
4:00 a.m.	2.2	2.4	1.8			
5:00 a.m.	23.4	17.1	34.3			
6:00 a.m.	58.3	39.1	91.8			
7:00 a.m.	62.9	30.3	120.0			
8:00 a.m.	87.6	45.3	161.8			
9:00 a.m.	111.9	60.9	201.3			
10:00 a.m.	107.1	49.3	208.3			
11:00 a.m.	64.6	32.0	121.8			
12:00 p.m.	38.4	18.4	73.3			
1:00 p.m.	30.8	16.1	56.5			
2:00 p.m.	31.9	14.4	62.5			
3:00 p.m.	30.8	17.0	55.0			
4:00 p.m.	41.3	27.6	65.3			
5:00 p.m.	61.8	49.3	83.8			
6:00 p.m.	90.5	91.0	89.5			
7:00 p.m.	59.3	63.6	51.8			
8:00 p.m.	24.3	27.7	18.3			
9:00 p.m.	10.5	12.9	6.5			
10:00 p.m.	5.8	5.9	5.8			
11:00 p.m.	3.7	2.9	5.3			



Participants

Buffalo Bayou Partnership www.buffalobayou.org

Houston-Galveston Area Council: Pedestrian-Bicyclist Planning www.h-gac.com/go/pedbike

Texas Transportation Institute http://tti.tamu.edu/