

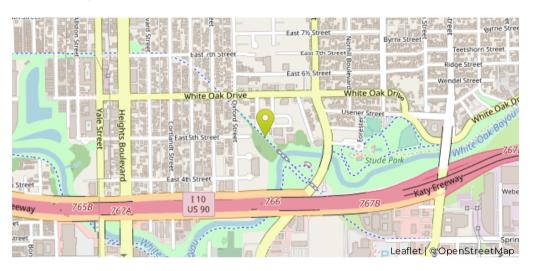
MKT Trail at 5th St (Heights) March2022 Report




Christopher Whaley, christopher.whaley@hgac.com 04/01/2022

March 1, 2022 → March 31, 2022

Counting Sites Map





Monthly Updates:

The bridge across White Oak Bayou to the east of this counter remains closed. H-GAC staff has also confirmed that the equipment is counting accurately, but all traffic is being counted as pedestrians rather than being separated into pedestrians or cyclists. While we believe it is an accurate count, we deployed a secondary counter in mid-December to verify this. We will publish this data as a companion to the official Eco-Visio report.

March 1, $2022 \rightarrow March 31$, 2022

Key Figures Summary

Site	Total ▼	Daily Average	Peak Day	Peak Count
MKT at 5th	5,887	190	Tue Mar 1, 2022	656
MKT at 5th Pedestrian	5,887	190	Tue Mar 1, 2022	656
Pedestrians SB	4,168	134	Tue Mar 1, 2022	390
Pedestrians NB	1,719	55	Tue Mar 1, 2022	266
MKT at 5th Cyclist	0	0	Sun Mar 20, 2022	0
Bicycles SB	0	0	Tue Mar 22, 2022	0
Bicycles NB	0	0	Tue Mar 1, 2022	0



March 1, 2022 → March 31, 2022

Daily traffic



Distribution



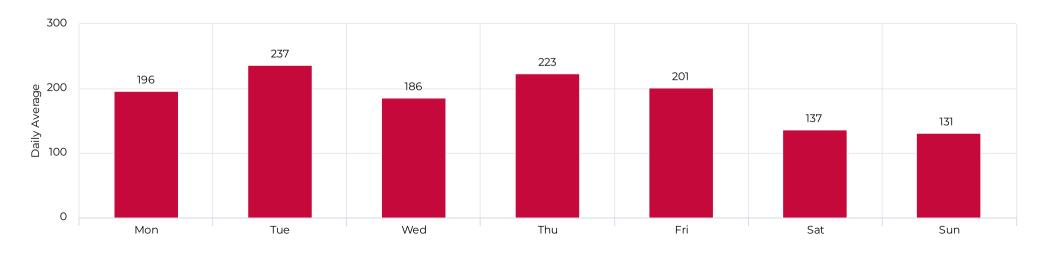


March 1, 2022 → March 31, 2022

Daily Data (Pedestrian)



Pedestrian Profile (Daily)





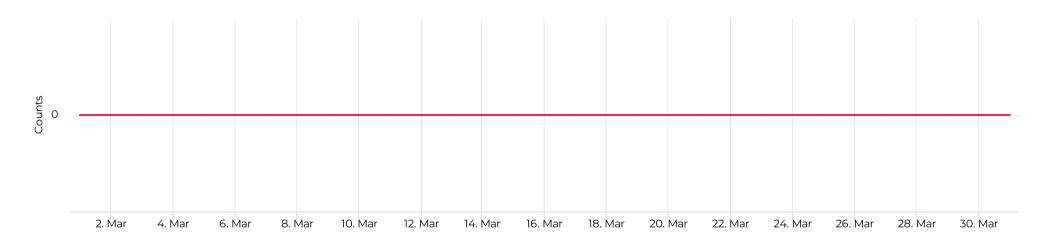
March 1, 2022 → March 31, 2022

No Data

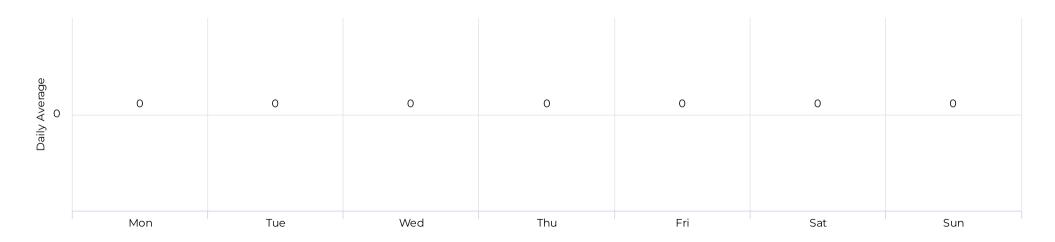
No Data

March 1, 2022 → March 31, 2022

Cyclist Total (Daily)



Cyclist Profile (Daily)





March 1, 2022 → March 31, 2022

No Data

No Data