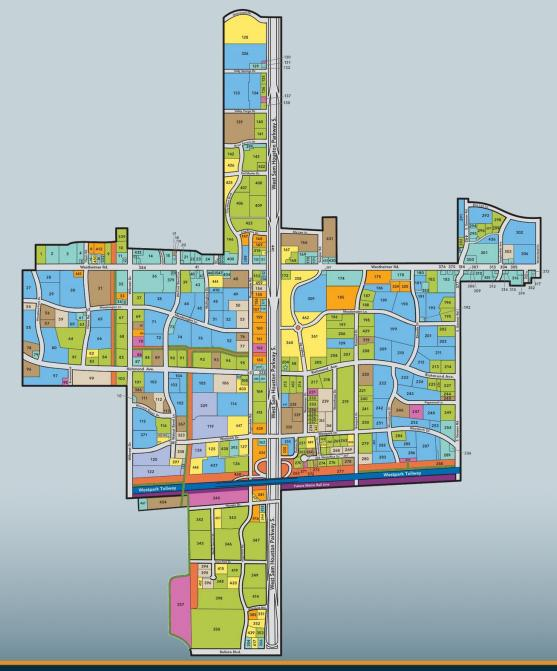
Re-Energizing Public Right-of-Ways

Activating Bikeways

Irma Sanchez Vice President of Projects Westchase District



h-gac.com

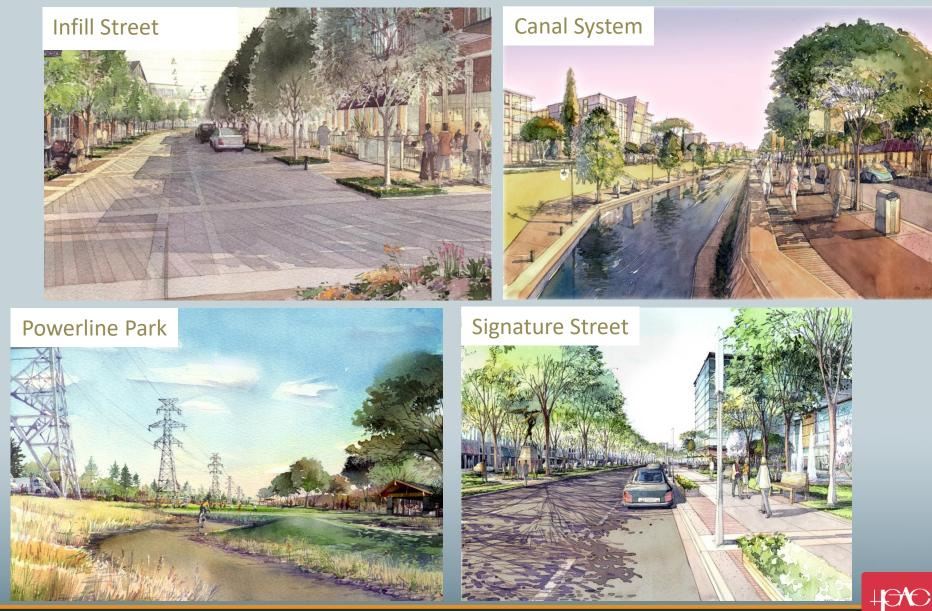


Westchase District

- Municipal Management District, created by the State of Texas in 1995
- 4.2-sq mile area, centered around the Richmond Ave/Westheimer/BW8 area
- Commercial area made up of office buildings, multi-family communities and retail centers
- Development of the Westchase area started in the 1970's
- Working to transform a suburban-type environment into an urban, inter-connected environment.



Long Range Plan – " Big Ideas"



h-gac.com





Westchase District Parks & Trails

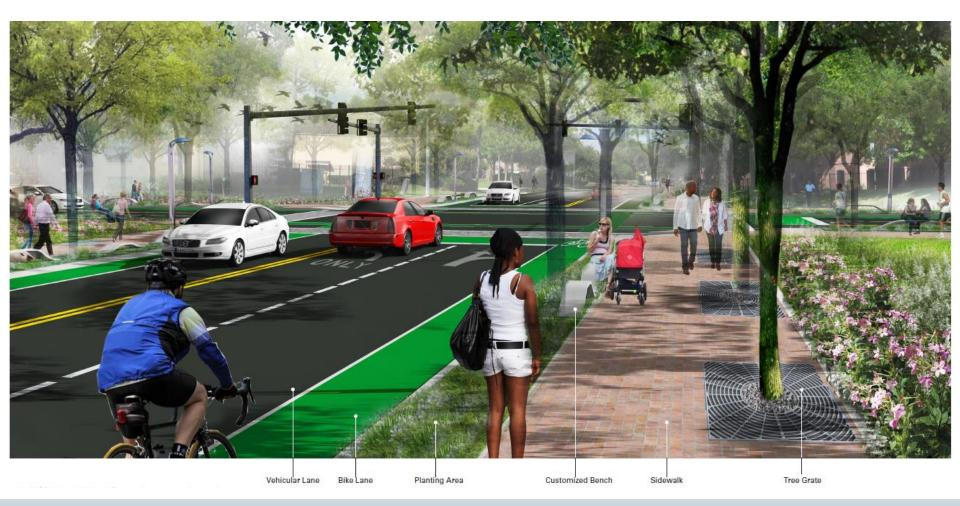






h-gac.com

Walnut Bend Reconstruction





h-gac.com




CityWest/Deerwood Side Path



h-gac.com



Deerwood Bike Lanes





CityWest/Deerwood Side Path

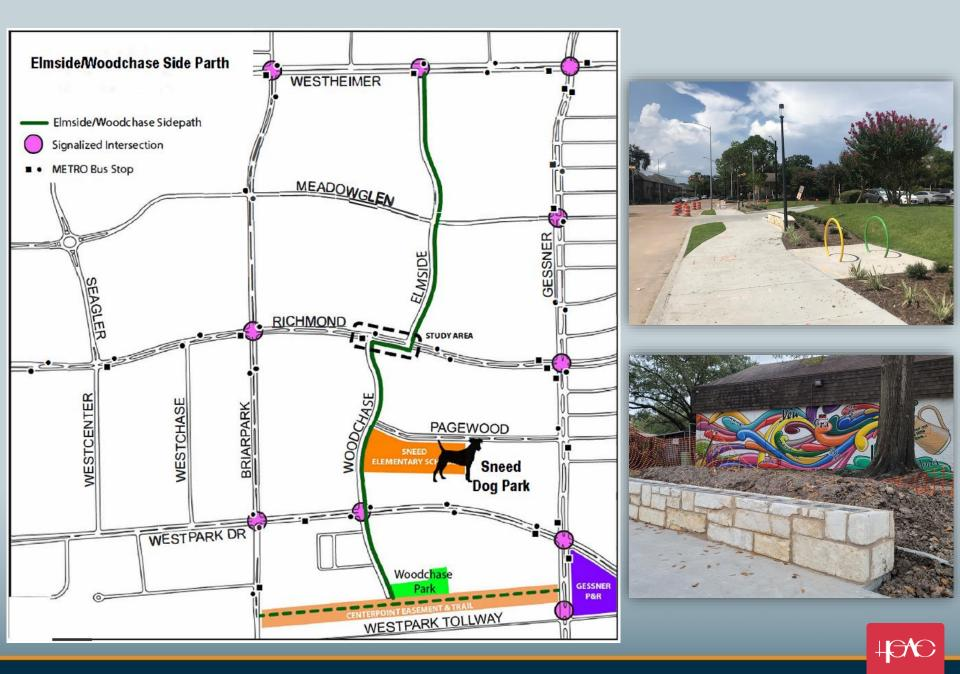








h-gac.com



h-gac.com

Serving Today • Planning for Tomorrow

Houston-Galvestor Area Council

Elmside/Woodchase Side Path



h-gac.com

Serving Today • Planning for Tomorrow


Houston-Galvestor Area Council

Activating our trails....



Serving Today • Planning for Tomorrow

Houston-Galveston Area Council





h-gac.com