
## H-GAC Watershed Protection Plans

**Justin Bower**, Principal Planner Houston-Galveston Area Council

**Rachel Windham**, Planner Houston-Galveston Area Council



## Introduction



Houston-Galvestor Area Council

h-gac.com

## **Regional Challenges**



Water Quality

- Fecal waste pollution
- Low dissolved oxygen
- High nutrient concentrations
- Other Concerns
  - Trash
  - Sedimentation
  - Flooding



## **Area Watershed Based Plans**

 H-GAC among groups working with stakeholders to improve water quality in the region

 Interactive map of regional projects: <u>https://bit.ly/3nkV3T9</u>

#### Watershed-Based Plans

#### H-GAC's Resource Page 🥏

=-

Watershed-based plans can be categorized into different plan types based on the impairments or concerns of the specific watershed. A watershed protection plan (WPP) is a voluntary, locally-led approach to address state water quality standard (SWQS)

2 Bastrop Bayou WPP

4 Caney Creek/Linnville

Bayou TMDL/I-Plan

All Watershed-Based Projects

Bacteria Implementation

3 Big Creek Watershed Characterization Report Watershed Protection Plans






Cotton Bayou 8 Cypress Creek WPP



Map data © Opens



## Watershed Protection Plans (WPPs)




- Non-regulatory, adaptive management roadmaps
- Data-based strategies enhanced by local knowledge

### Developed by stakeholder partnerships



## **WPPs Compared to TMDLs**

- Final approval by EPA
- No direct impact to wastewater permits
- Can address multiple constituents and local concerns





## **Case Studies**



Houston-Galvestor Area Council

h-gac.com

## West Fork San Jacinto - Highlights

GRIMES MONT-GOMERY West Fork San Jacinto & Lake Creek Watersheds Final WPP draft approved by EPA Watershed Implementation in transition underway Project Contact completed in Justin 2019 Bower for more!



h-gac.com

## West Fork San Jacinto - Details



#### Challenges

Rapid development, land use transition

Repetitive flooding

Multiple uses of channel (source water conveyance)

Sand/aggregate mining in channel

#### **Opportunities**

Coordination with flood management, water supply

Active municipal/agency programs

Abundant conservation opportunities and activity



#### h-gac.com

## **Cypress Creek - Highlights**

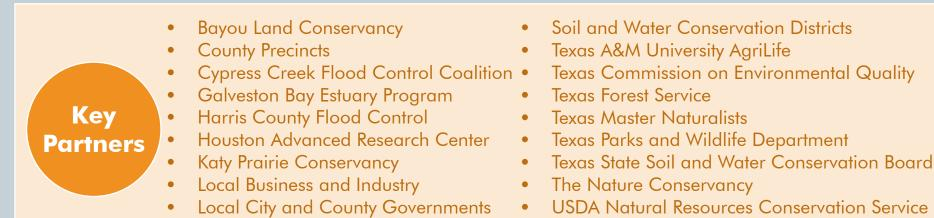


Houston-Galvest Area Council

## **Cypress Creek - Details**

Local Utility Districts

•



| Challenges                               | Opportunities  |
|--|--|
| Development expanding west               | Plan for water quality/stormwater management                                 |
| Need for riparian restoration            | Active forestry partners and conservation groups prioritizing tree plantings |
| Hydrologic impacts of flooding           | Promote existing agricultural programs                                       |
| Districts are primary form of management | Coordinate with flood management efforts                                     |
|  |  |

h-gac.com

## **Spring Creek - Highlights**

Watershed in transition

GRIMES

WALLER

Conroe

MONTGOMERY

HARRIS

Spring Creek Watershed

Project will complete in late 2021 WPP draft with TCEQ en route to EPA for approval Planning implementation

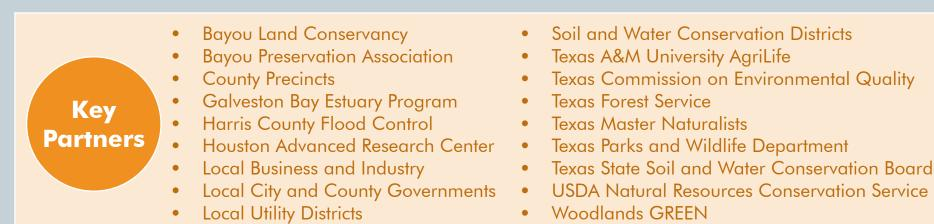
Contact Rachel Windham for more!



Houston-Galves Area Council

h-gac.com

## **Spring Creek - Details**



#### Challenges

Development expanding west

Majority of pollution from pet waste

Aging/failing OSSFs in Tomball area

Need for agricultural plans

Need for conservation

#### **Opportunities**

Plan for water quality/stormwater management

Active community partners prioritizing pet waste management and education

Focus area for remediation

Priority area for the TSSWCB

Active conservation groups, availability of natural (riparian) areas



## **New Projects**



Houston-Galvestor Area Council

h-gac.com

## **Clear Creek - Highlights**

Densely developed watershed

FORT BEND

HARRIS

BRAZORIA

Clear Creek Watershed

> Beginning technical analyses and planning for public meetings

Project initiated in early 2021

GALVESTON

Collaborating with efforts already underway

Contact Justin Bower for more!



Houston-Galvest Area Council

h-gac.com

## East Fork San Jacinto - Highlights





## Coordination



Houston-Galveston Area Council

h-gac.com


## Role of the BIG

- Support implementation
- Connect with key partners
- Share with stakeholders





### Discussion



What are your ideas for implementing WPPs?

 How can WPP development and implementation align with the BIG?

Are there any other contacts we should coordinate with?



# **POLL QUESTION 1:**

Do you live in/work in/represent any of the watershed areas discussed today?

YesNo



h-gac.com

# **POLL QUESTION 2:**

Which of the watershed areas discussed today is closest to your residence/workplace? (Select multiple.)

East Fork San Jacinto River
West Fork San Jacinto River
Lake Creek
Spring Creek
Cypress Creek
Clear Creek

# **POLL QUESTION 3:**

Are you interested in assisting with WPP implementation?



The De



Houston-Galvest Area Council

h-gac.com

# **POLL QUESTION 4:**

If yes, what focus areas would you be interested in receiving or sharing more information about? (Select multiple.)

- Onsite sewage facility (OSSF) remediation
- Wastewater treatment facility (WWTF) discharge management
- Pet waste management
- Managing impacts from agriculture and livestock
- Remediating wildlife and invasive species impacts
  - Outreach and education
- Trash management
- Coordinating with stormwater management
- Coordinating funding opportunities
  - Other (include in chat)



# **POLL QUESTION 5:**

Are you interested in receiving information about the new watershed planning project on Clear Creek?


YesNo



h-gac.com

# **POLL QUESTION 6:**

Are you interested in receiving information about the new watershed planning project on East Fork San Jacinto River?





1610

## **Contact Information**

Justin Bower Principal Planner 713.499.6653 justin.bower@h-gac.com

#### **Rachel Windham**

Planner 713.993.2497 <u>rachel.windham@h-gac.com</u>

#### www.westfork.weebly.com

- <u>www.cypresspartnership.com</u>
- www.springcreekpartnership.com

4610

Area Cour





Funding for these projects are provided by a Clean Water Act Section 319(h) grant from the United States Environmental Protection Agency, administered by the Texas Commission on Environmental Quality, and coordinated locally by the Houston-Galveston Area Council





BE

