## Liberty County Mobility Study

Thomas Gray, AICP Michael Feeney, PE Steering Committee Meeting 3 – 09/07/2021



Maren

METROPOLITAN PLANNING ORGANIZATION

### **Steering Committee - Meeting 3 Agenda**

Agenda:

- 1. Progress Report 5 minutes
- 2. Congestion Summary (LOS/Synchro) 45 minutes
- 3. Connectivity Analyses 15 minutes
- 4. Transit Summary 5 minutes
- 5. Bicycle / Ped summary 5 minutes
- 6. Policy / Practice Recommendations 10 minutes
- 7. Next Steps 5 minutes



PLANNING

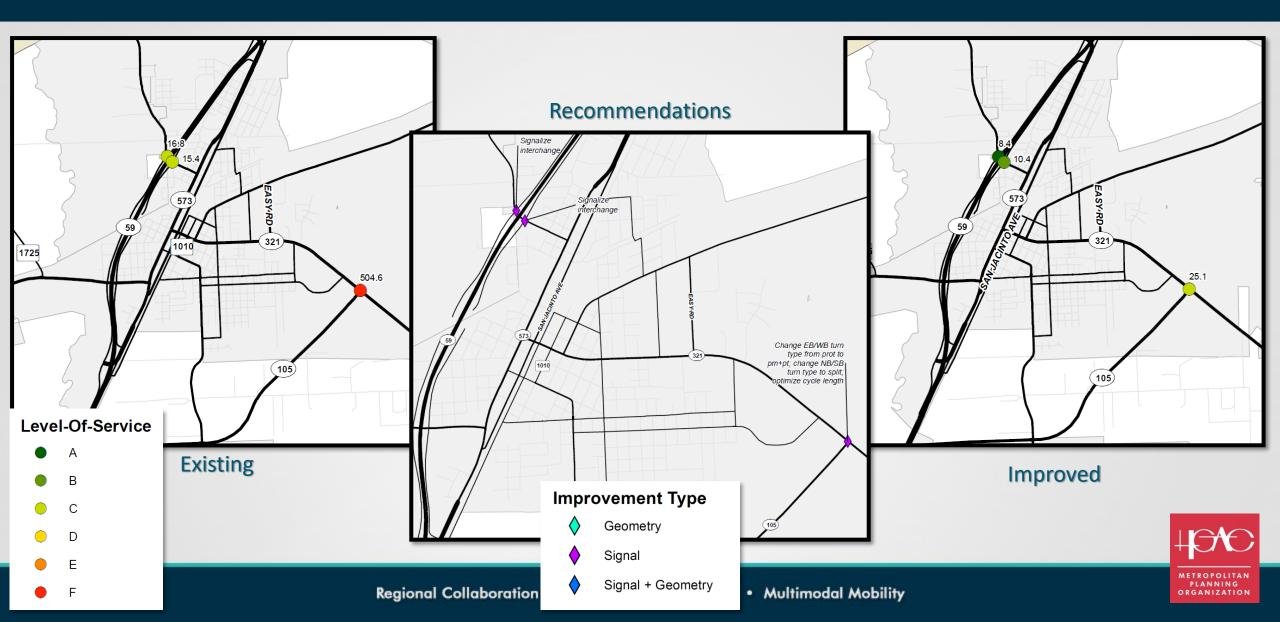
### **Progress Report**

LIBERTY COUNTY MOBILITY STUDY SCHEDULE							
	2020	0	2021				
Task	Fall	Winter	Spring	Summ	er	Fall	Winter
Identification of Issues and Needs					Ţ		
Data Assembly and Evaluation							
Analysis							
Implementation and Funding Plan							
Final Report							
Public Outreach			•••				
Duration of Task	Vision / goals, existing conditions, issues / needs			١	Ne are	•••••	
Steering Committee meeting					here *•••		
Stakeholder meeting					Congestion summary, byp initial recommendation		
Public meeting	Challenges / opportunities, public outreach			ities,			
Online engagement activity							

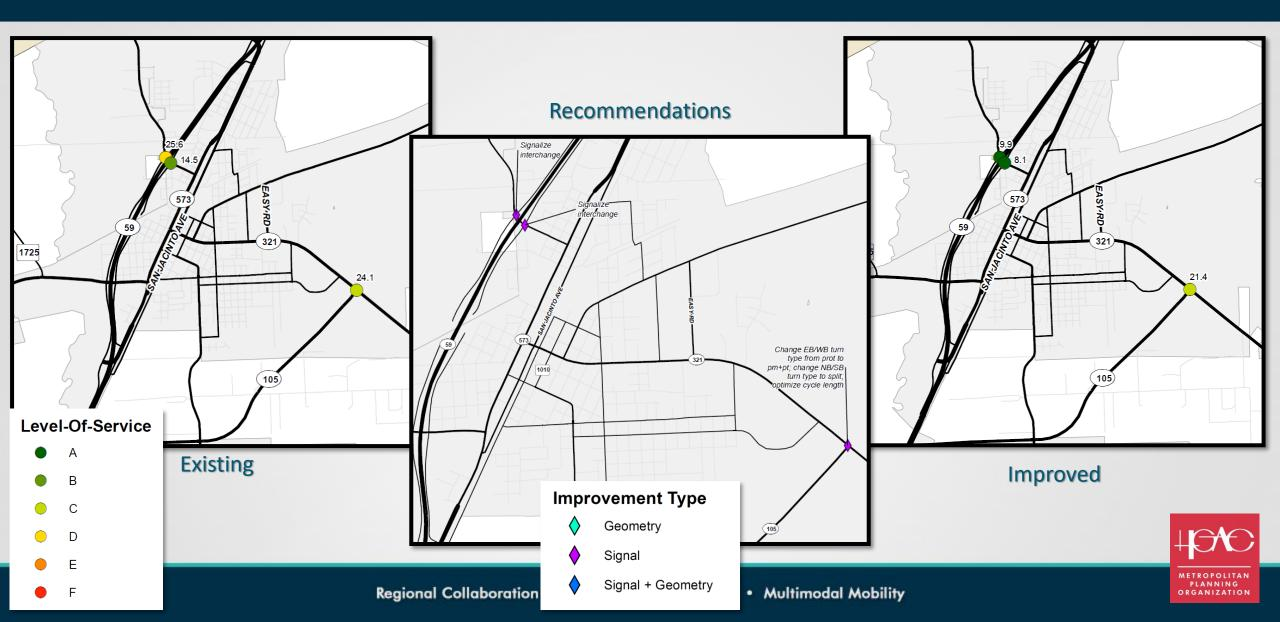
METROPOLITAN PLANNING ORGANIZATION

# CONGESTION SUMMARY

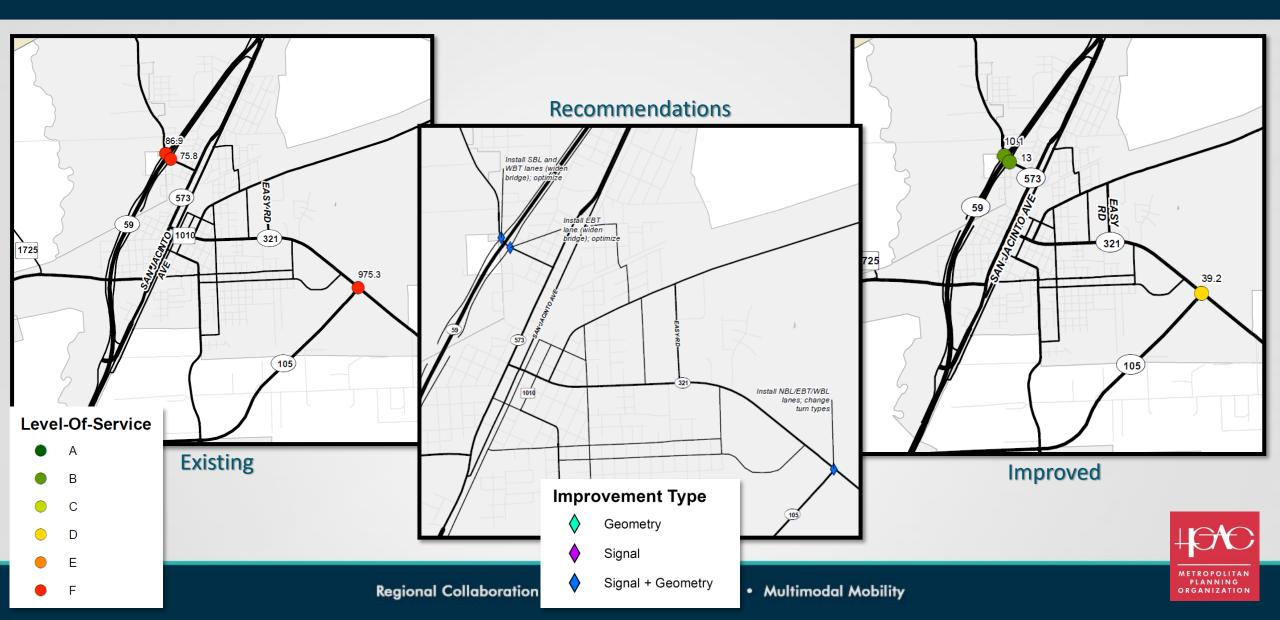
### Cleveland – 2021 (AM)



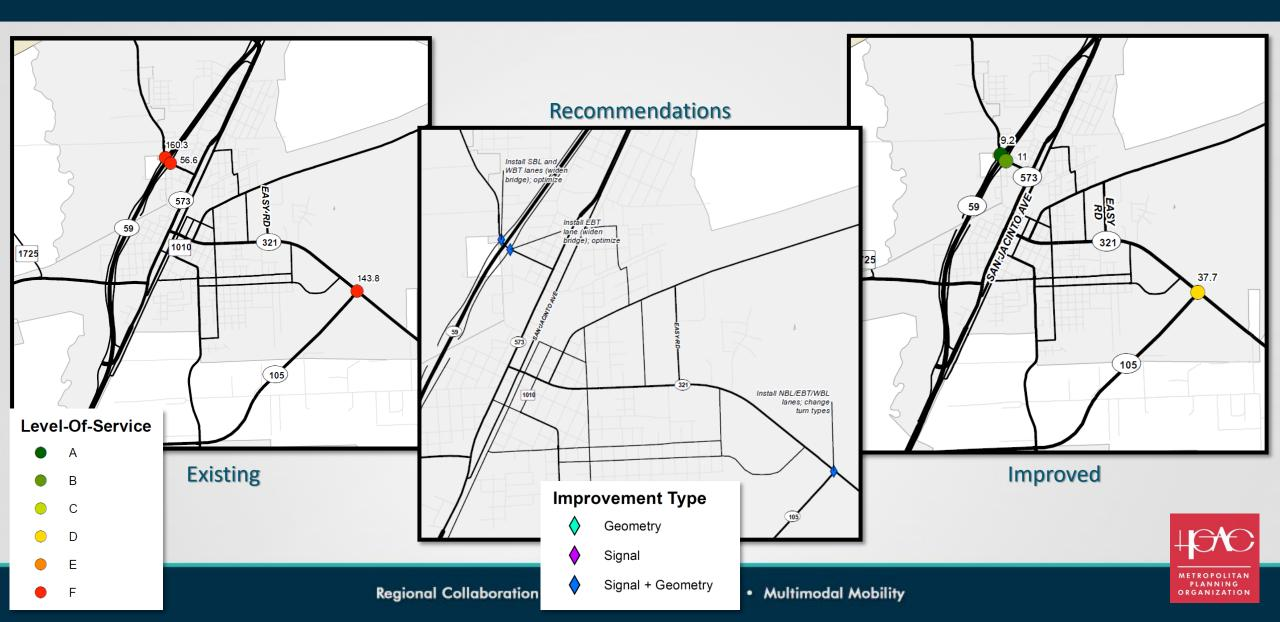
### Cleveland – 2021 (PM)



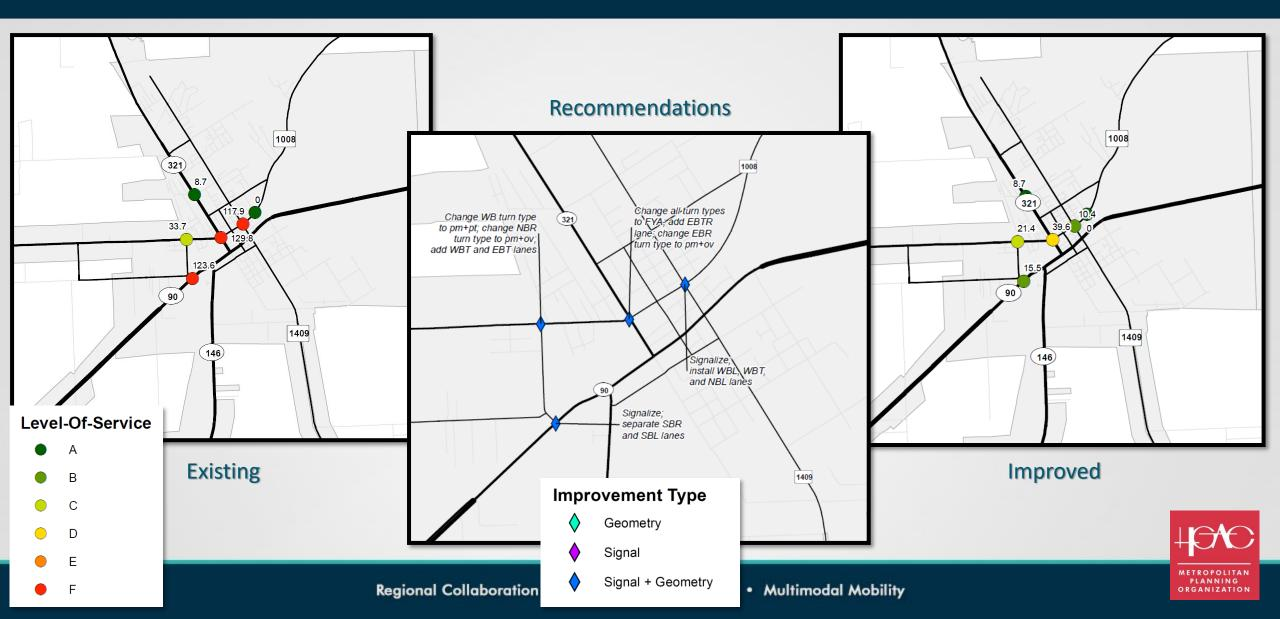
### Cleveland – 2045 (AM)



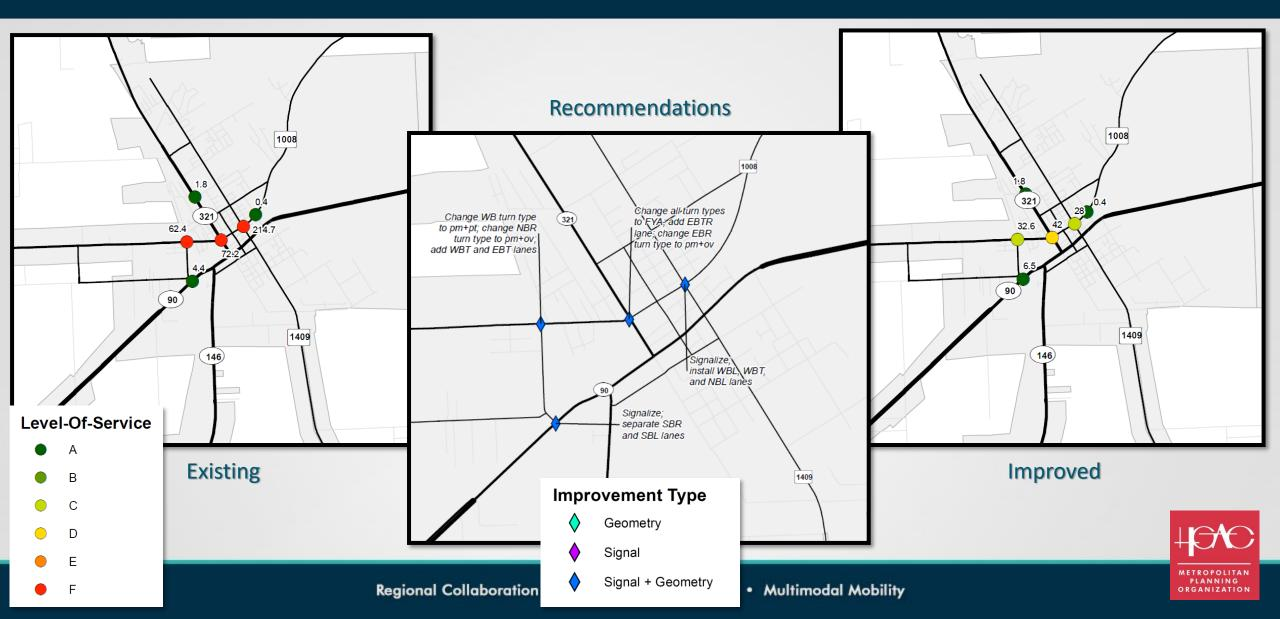
### Cleveland – 2045 (PM)



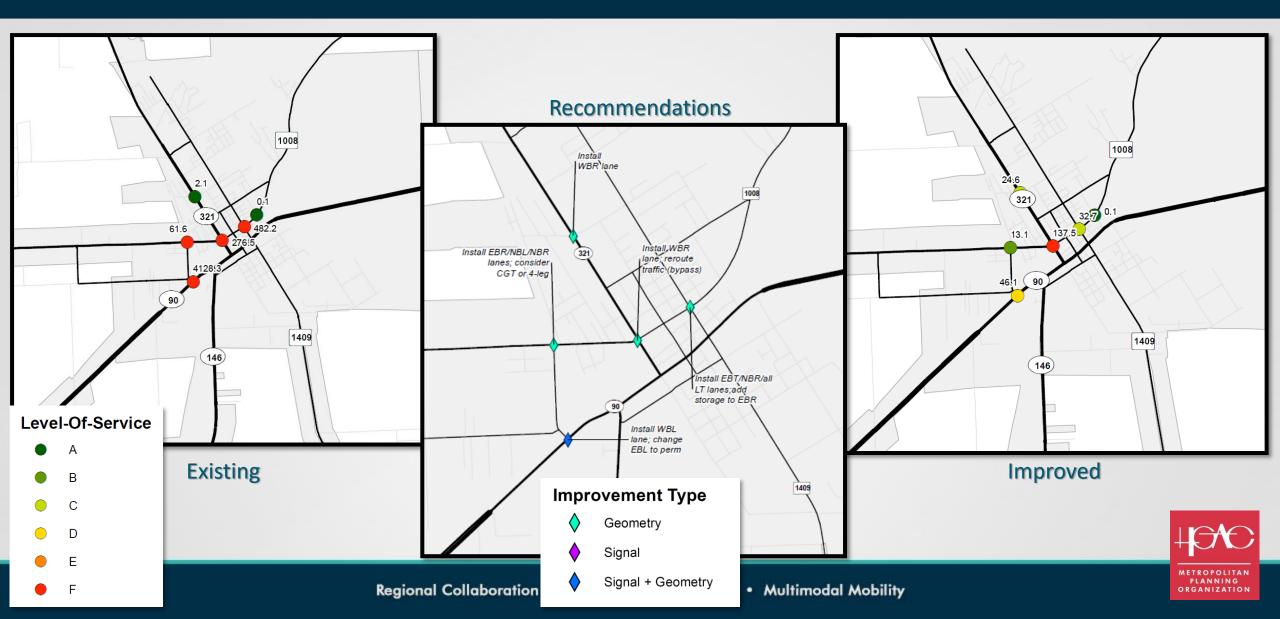
### Dayton – 2021 (AM)



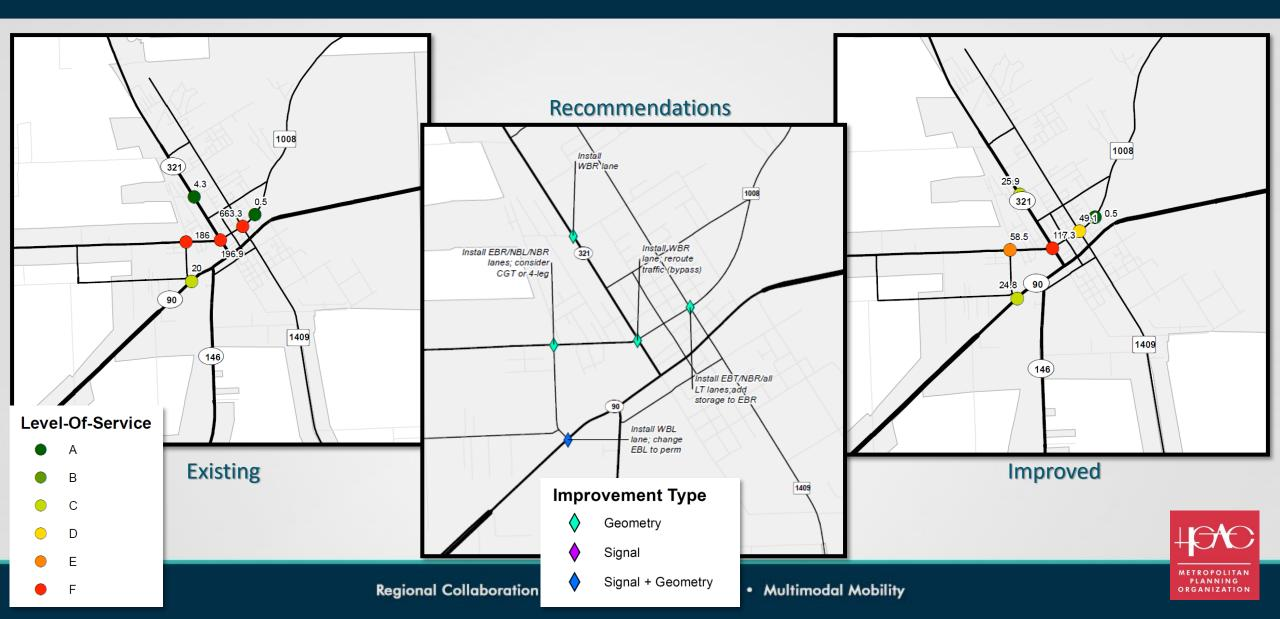
### Dayton – 2021 (PM)



### Dayton – 2045 (AM)



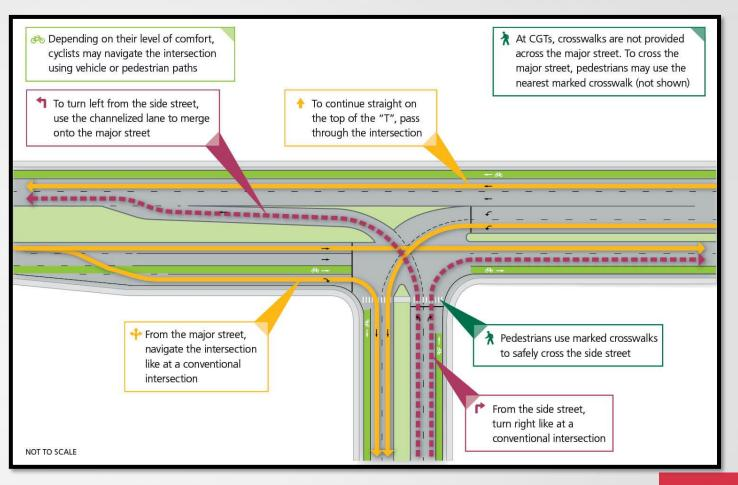
### Dayton – 2045 (PM)



### **Continuous Green-T (CGT) Intersection**


- Waco St & FM 1960
  - High EB-WB thru volumes
  - Accommodates active modes







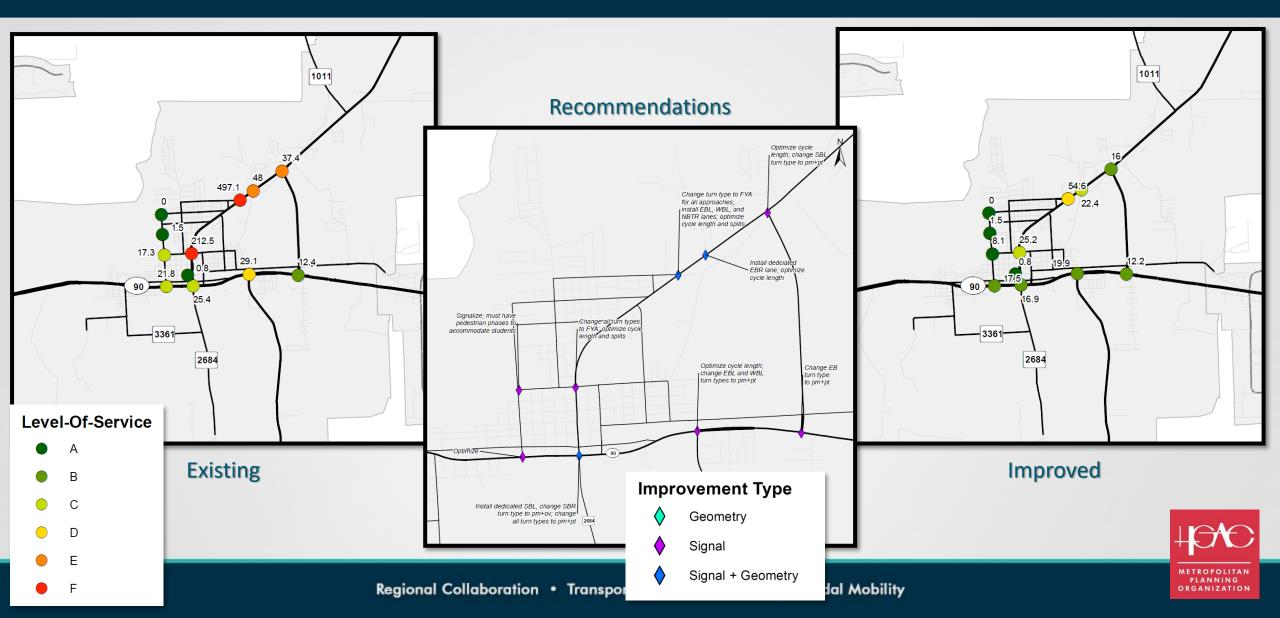
### FM 1960 at Cleveland Street



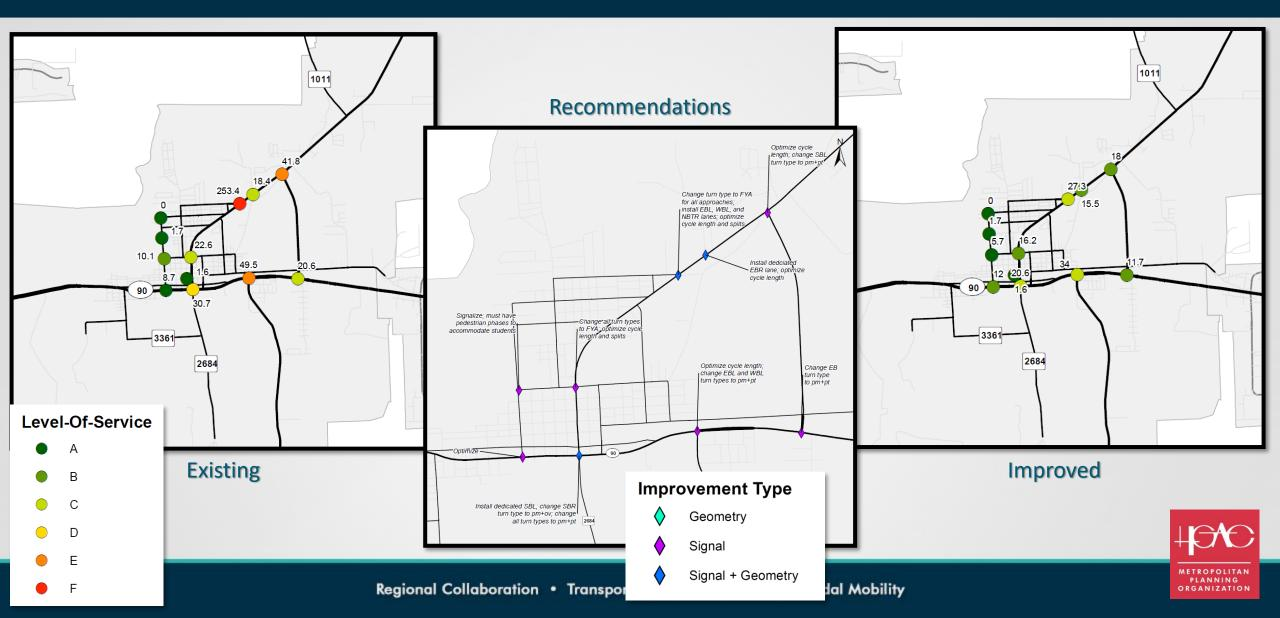
- Minor Widening
  - Buys Several Years
  - Not Long-Term Solution
- Major Widening
  - Addresses Future Congestion
  - Major Cost
  - Widen Railroad Underpass
  - ROW Takings
  - Changes Character
- Bypass Option
  - Reduces Volumes



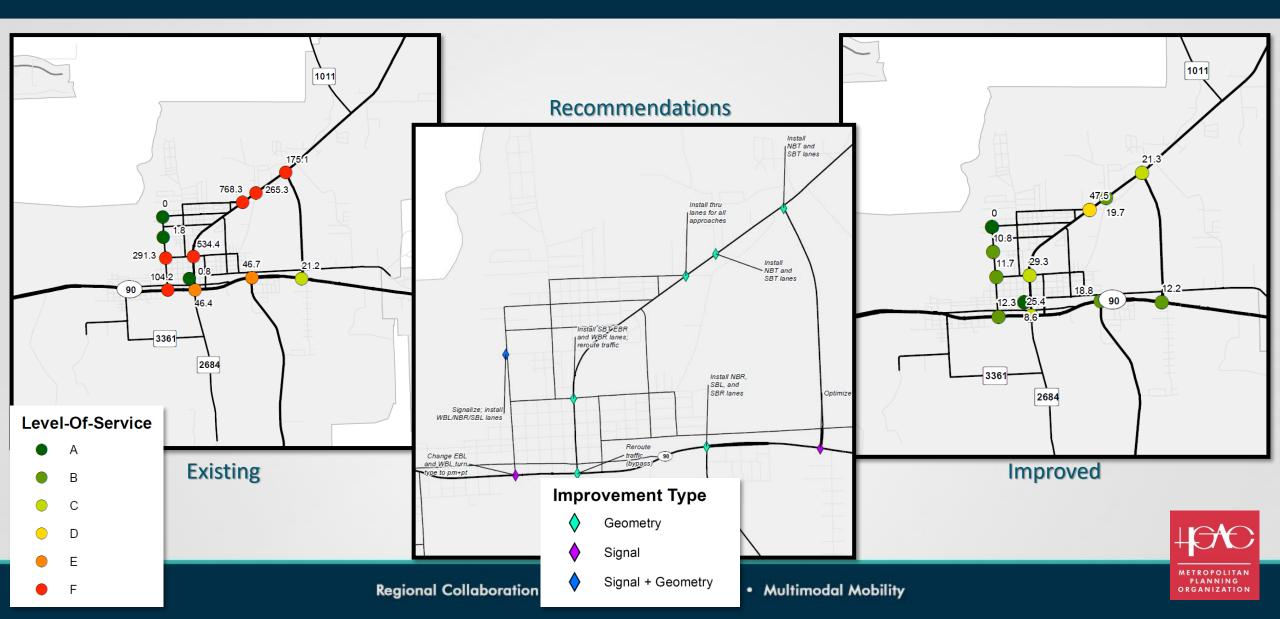
### Liberty – 2021 (AM)



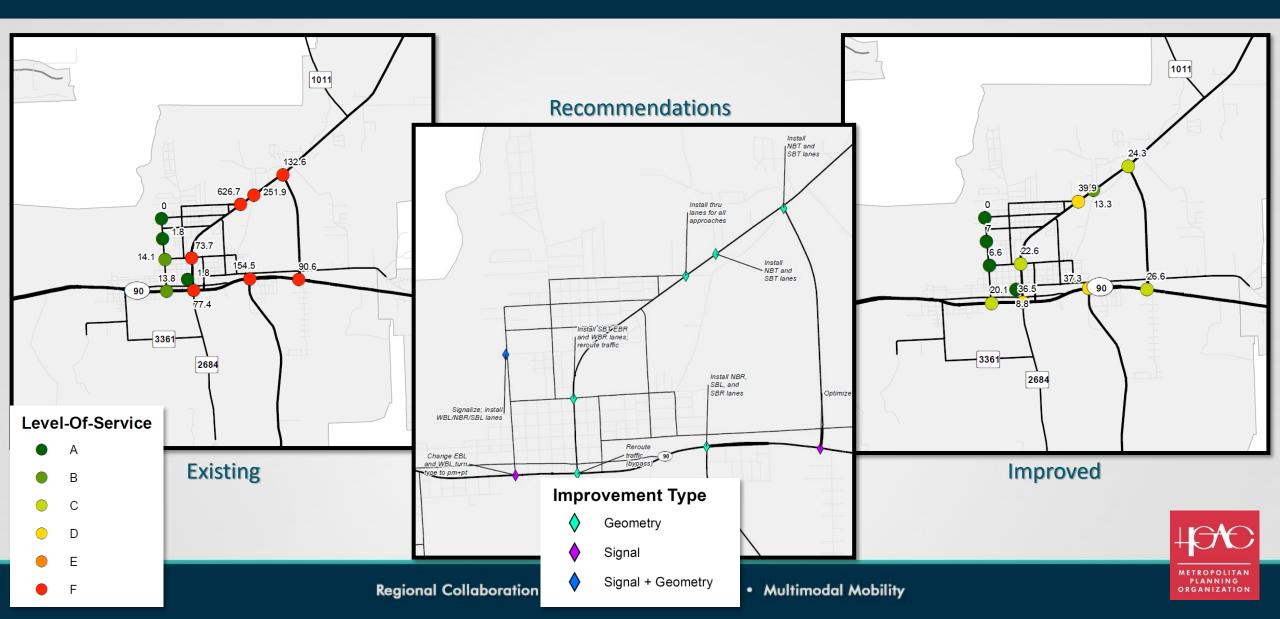
### Liberty – 2021 (PM)



### Liberty – 2045 (AM)



### Liberty – 2045 (PM)



### **Corridor Character**



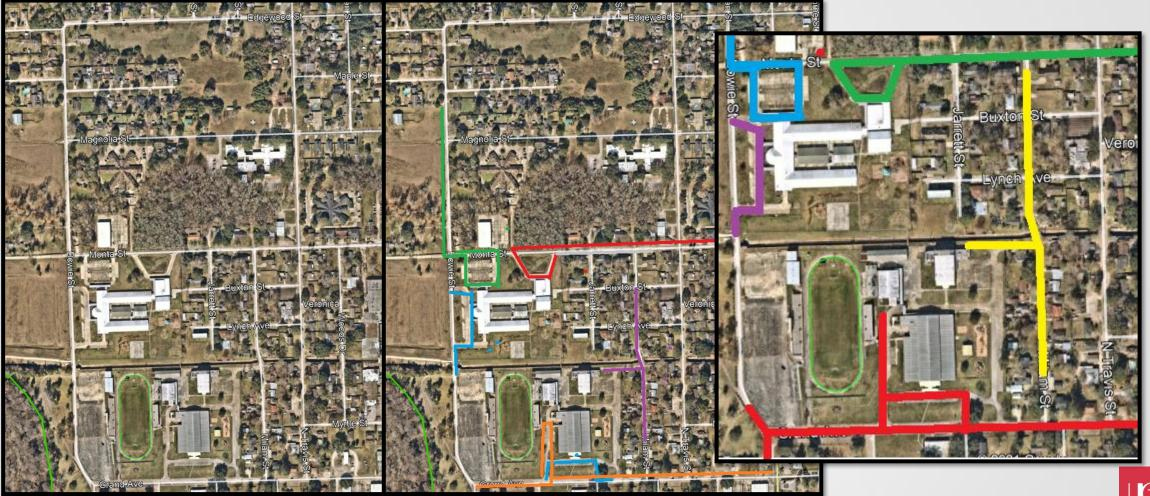
#### **Main Street Corridor**

- Narrow ROW & Building Setbacks
- Wholesale Improvement
  - Changes Character
  - Business Takings
  - Fixes Mobility & Safety
- Medium Improvement
  - Keeps Most Character
  - Requires Some ROW Takings
  - Better Mobility
  - Better Safety
- Limited Improvement
  - Keeps Character
  - Improves Safety
  - Minor Mobility Improvements



METROPOLITA

### Liberty ISD School Congestion



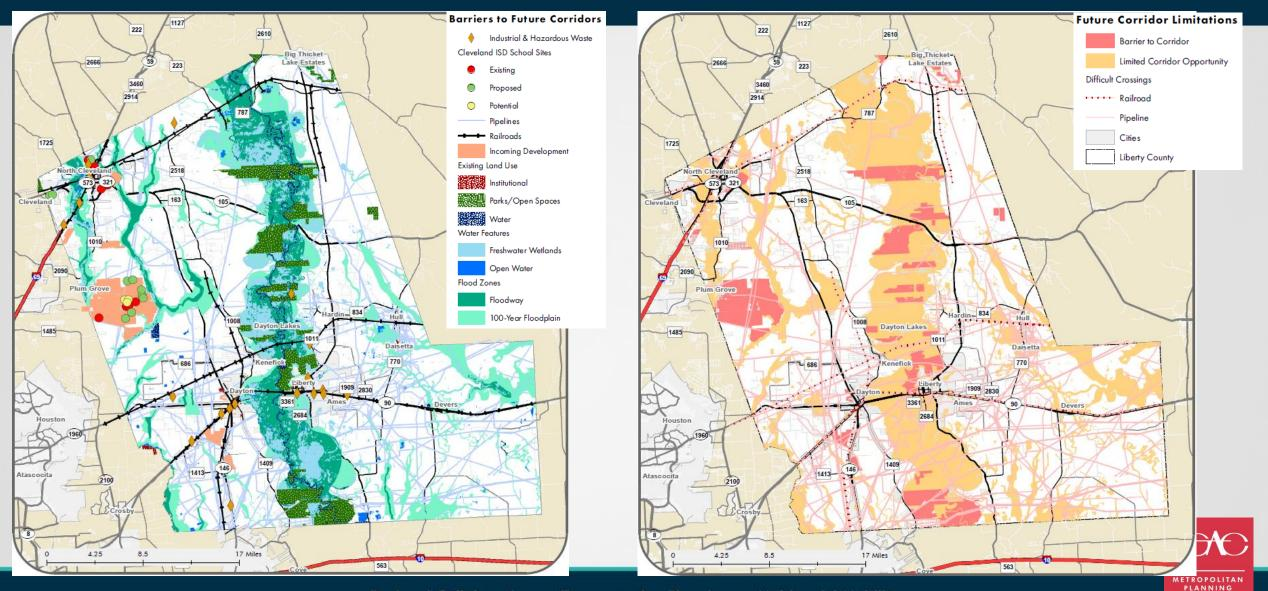


# CONNECTIVITY ANALYSES

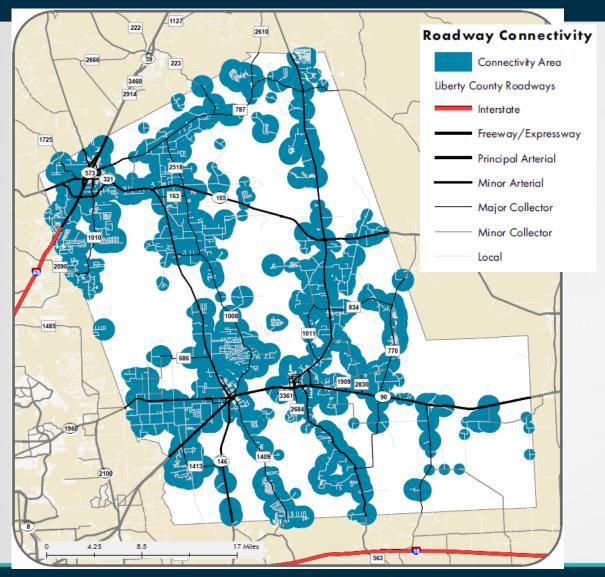
BEAUMONT 47

HOUSTON 38 MI

### **Corridor Barriers and Limitations**



### **Connectivity Analysis**



- <3-legged intersection</li>
  = .5-mile connectivity
- 4-legged intersection
  1-mile connectivity



PLANNING

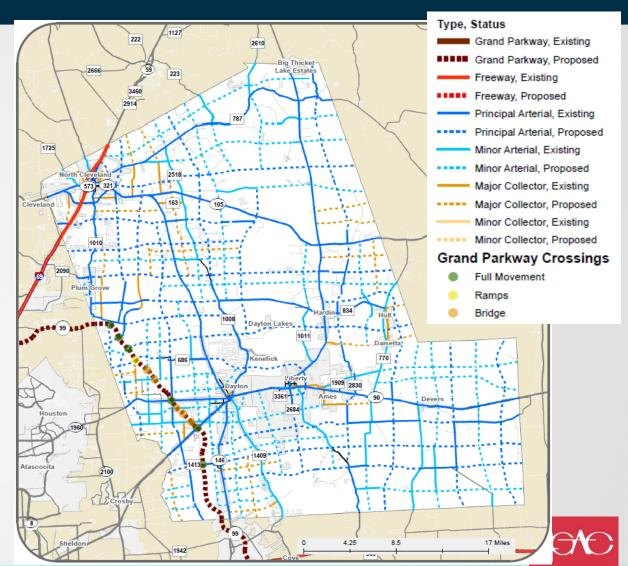
#### Ultimate recommendation: Update Thoroughfare Plan through legal process

#### Inputs

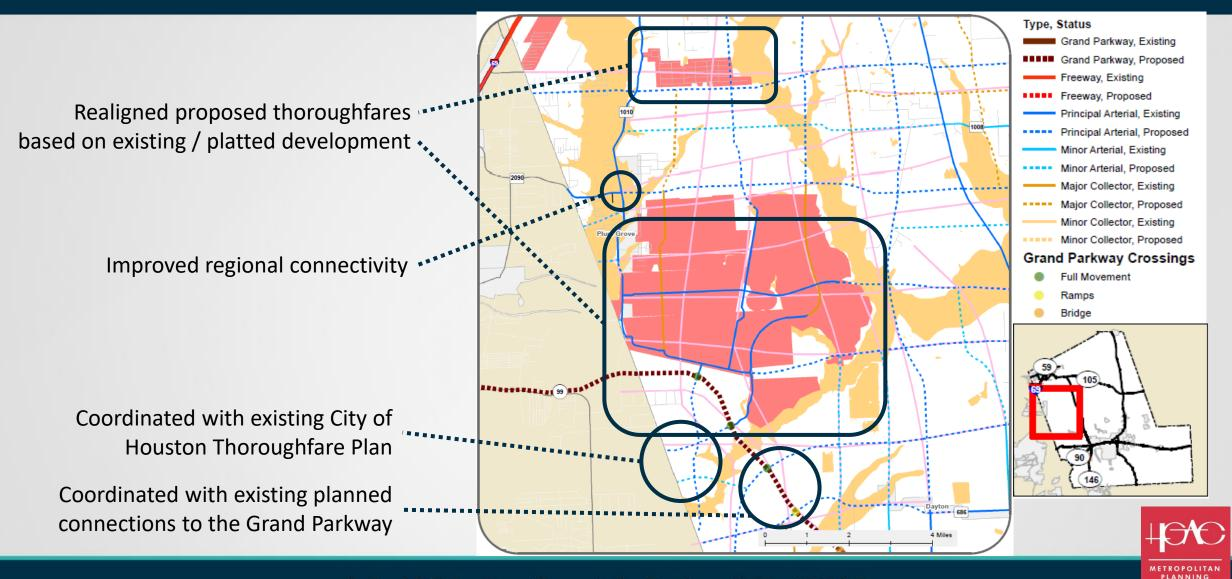
- Existing Liberty County Thoroughfare Plan
- Barriers and limitations
- Existing adjacent Thoroughfare Plans

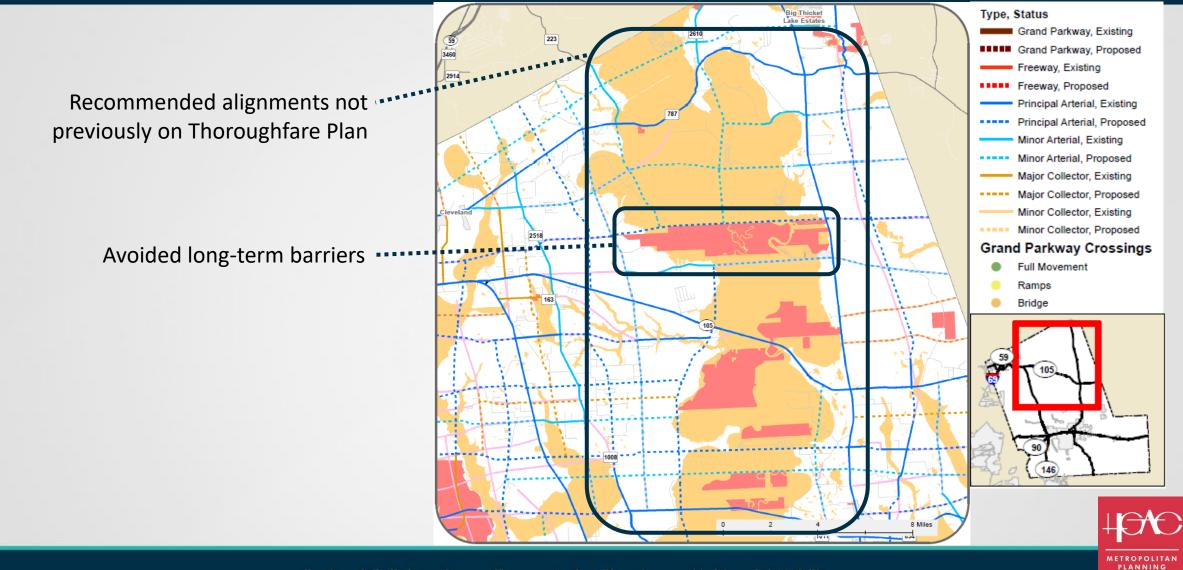
#### Focus Areas

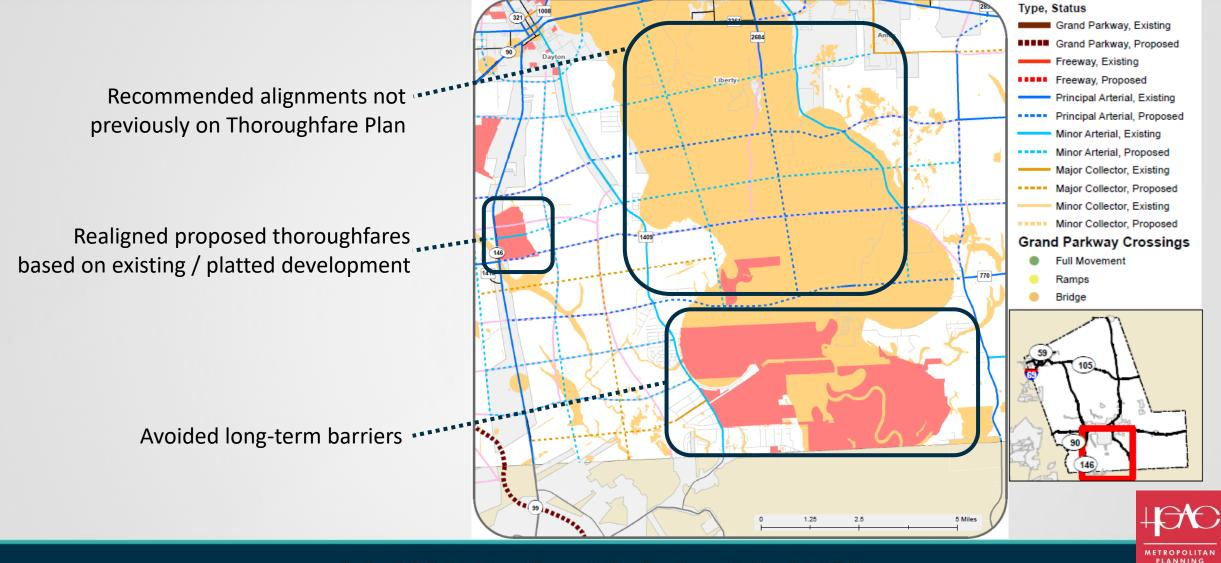
- Locations without connectivity
- Grand Parkway access



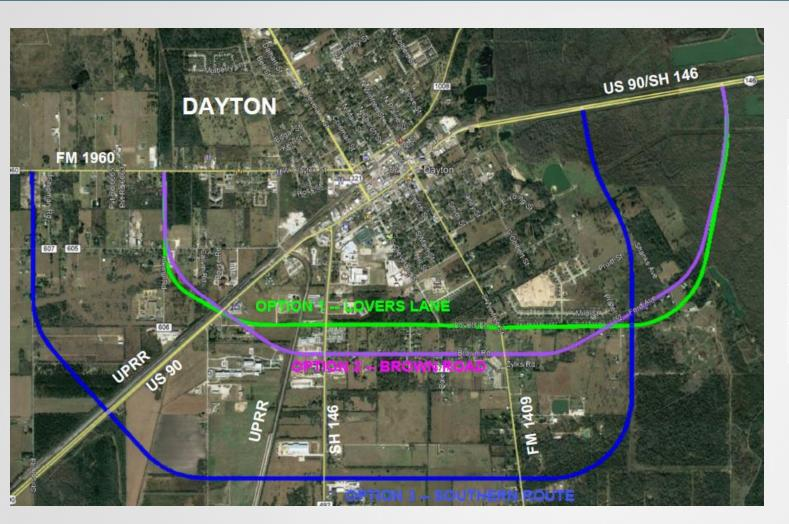
PLANNING







### **Dayton Bypass Alternatives**

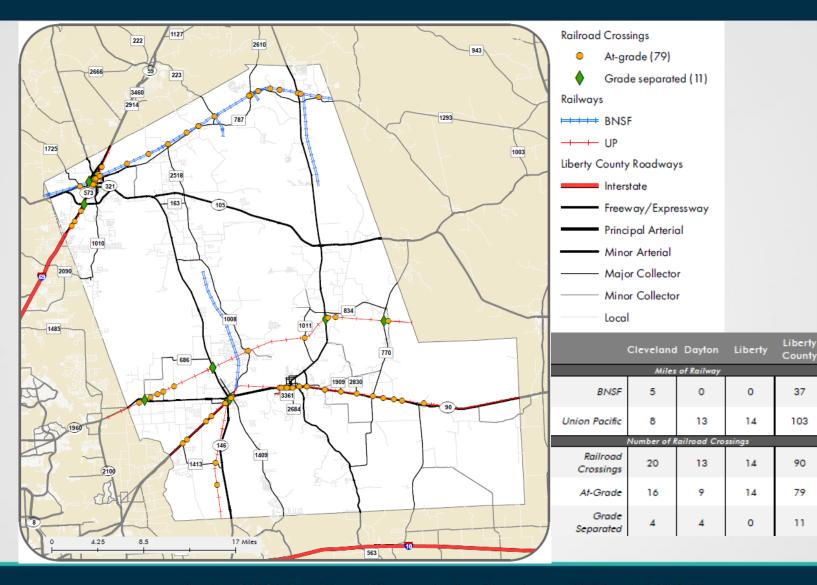


	1	2	3
Length	4.62 mi	4.58 mi	6.18 mi
Bridge	.34 mi	.24 mi	.44 mi
Cost	\$34 M	\$32 M	\$41.6 M
Residences	4	7	4
Commercial	6	10	0



PLANNING

### **Railroad Crossings**





### ACTIVE TRANSPORTATION

D

Brazos Transit District

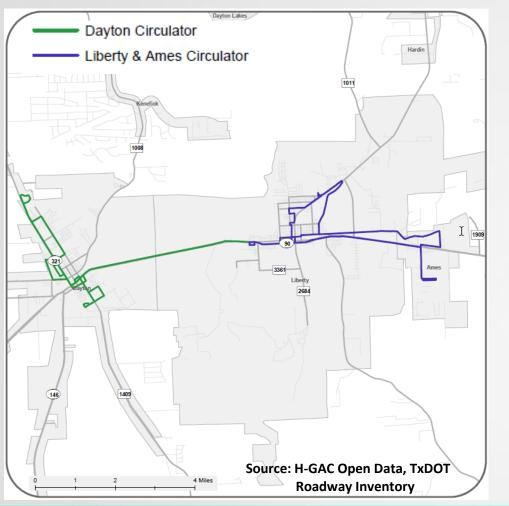
1604

-04

### **Transit Summary**



#### Cities Confy Don V Conevenant Hiberty



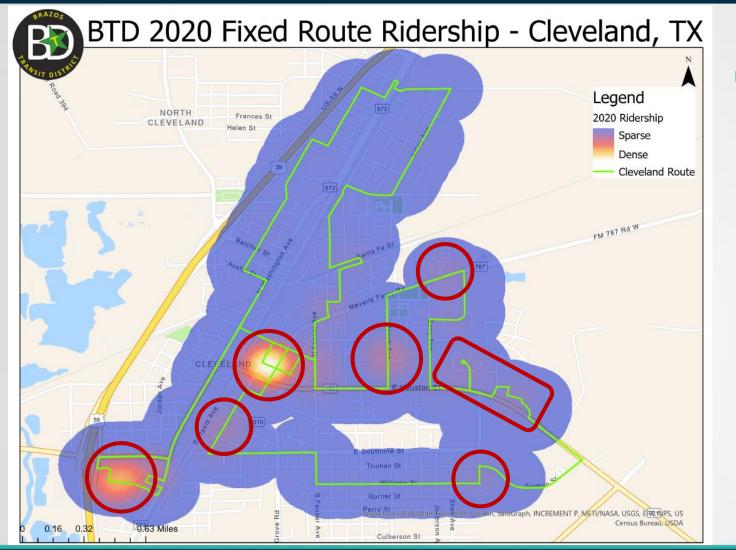
- Cleveland one fixed route; headways are one hour
- Dayton / Liberty one fixed route circulates between cities four times per day
- BOTH no established bus stops (flagged rider system)
- BTD considering more on-demand services



PLANNING

### Transit Summary



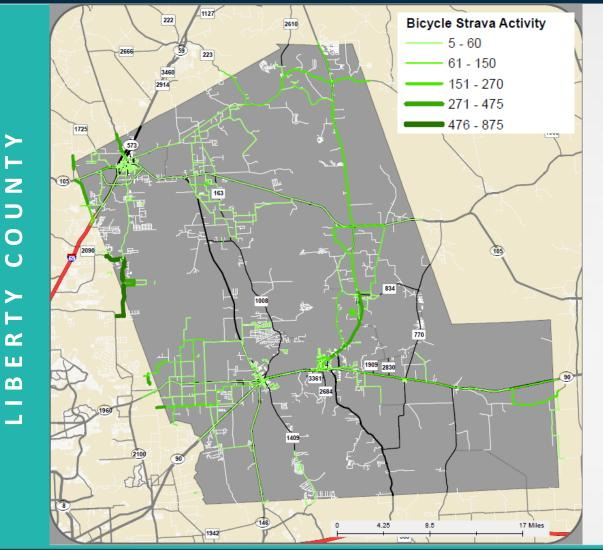


- Transit activity near:
  - Shopping centers
  - Schools
  - Senior housing / apartment complexes



PLANNING

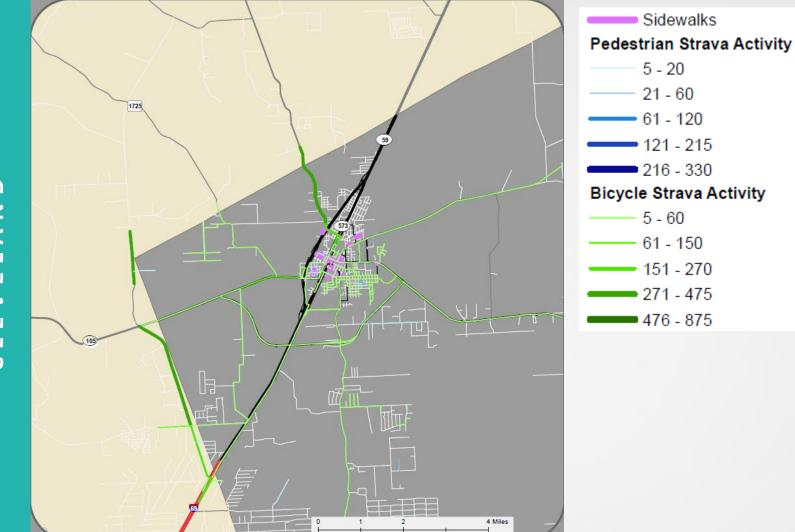
### **Bicycle Summary**



- No designated on-street facilities
- Activity closely aligns with major roadway facilities
  - Plum Grove Road
  - SH 146
  - US 90
- Some shared biking and walking trails within natural areas
- Biggest challenges per bicycle advocates:
  - Lack of route options
  - Lack of funding
  - Roadway maintenance



### **Pedestrian Summary**

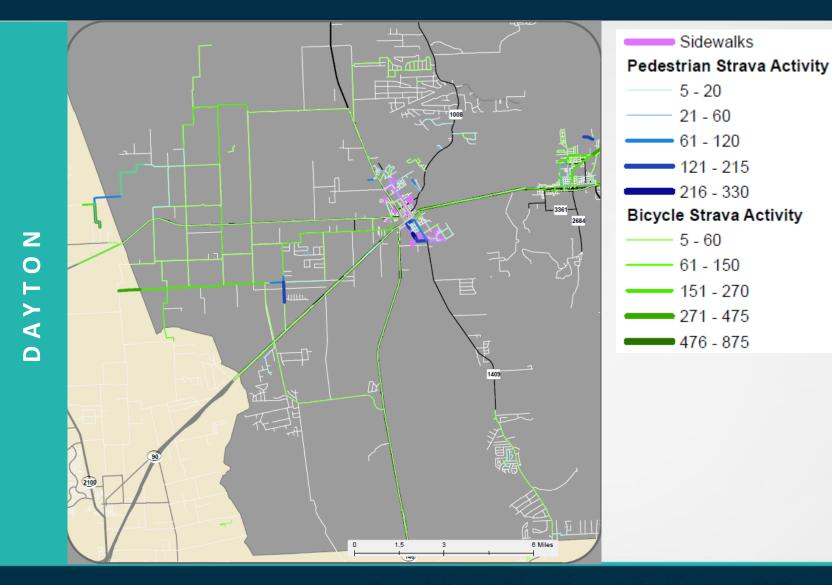


#### Holiday Inn area to and from restaurants

Eastside Elementary



### Pedestrian Summary



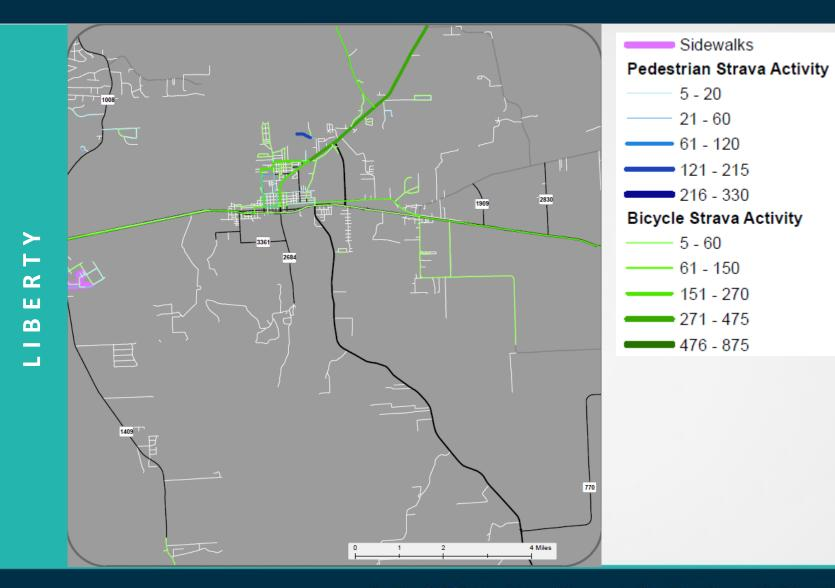
 Closely aligns with availability of sidewalks

 Dayton Community Center

Iglesia Casa de Vida



### Pedestrian Summary



- No available GIS data for sidewalks
- Liberty Dayton Regional Medical Center
- Downtown Liberty east of Main
- Liberty Municipal Confederate Park





# POLICY / PRACTICES

### **Policy / Practice Recommendations**

- Submittal requirements
  - Require a plat for all subdivisions
  - General Plan submittal for all contiguously-owned property
  - Digital submission process
  - Revise the plat submittal checklist
- General subdivision requirements
  - Common platting regulations / general street requirements
    - Points of access, block length, curve requirements, ROW widths, etc.
  - Consistent provisions for requiring ROW dedication for properties along MTP
  - Adopt Dayton's current sidewalk requirements
- Create roadway and utility Design and Construction standards
- Adopt Liberty County regulations and standards; can apply more restrictive requirements if desired



DRGANIZATIO

### **Next Steps**

#### Refine Solutions Additional Focus

- Model Dayton Bypass Option
- Corridor Context Solutions
- Cross section and Number of Lanes
- Access Management
- Railroad Crossing
- Transit and Bike/Ped Improvements
- School and Hospital Sites



PLANNING



LIBERTY	COUNT	Y MOBI	LITY	STUDY	SCHEDUI	LE		
	202	20		2021				
Task	Fall	Winter		Spring	Summer	Fall	Winter	
Identification of Issues and Needs						)		
Data Assembly and Evaluation								
Analysis								
Implementation and Funding Plan								
Final Report								
Public Outreach			•		•		•	
Duration of Task					We are here			
Steering Committee meeting								
Stakeholder meeting								
Public meeting				Recommendations and		Report Draft		
Online engagement activity				imp	olementation		Report Drate	
Regional	Collaboration	Transportatio	on Plann	ning • Multimo	dal Mobility		METRO PLAI ORGAN	ANN

### Thank You! Further Discussion



### For More Information:

www.h-gac.com/subregional-planning/liberty-county-study

- Thomas Gray, AICP
  - Thomas.Gray@h-gac.com
- Allie Isbell, AICP
  - Allie.Isbell@h-gac.com



METROPOLITAN PLANNING ORGANIZATION