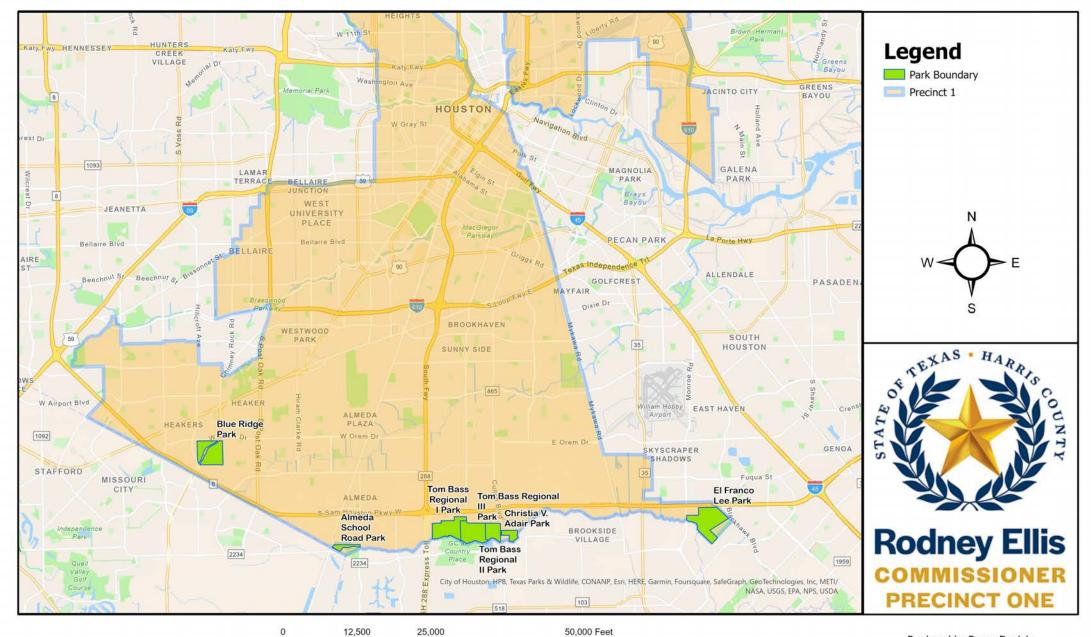
Almeda Road Nature Reserve




Rodney Ellis commissioner precinct one



Precinct One Parks





How did we get here?

- We don't know much about the park's history.
- It has been a county park since 1988.
- We were looking for native prairie restoration sites.
- We decided to stop mowing to assess the site in March 2023.












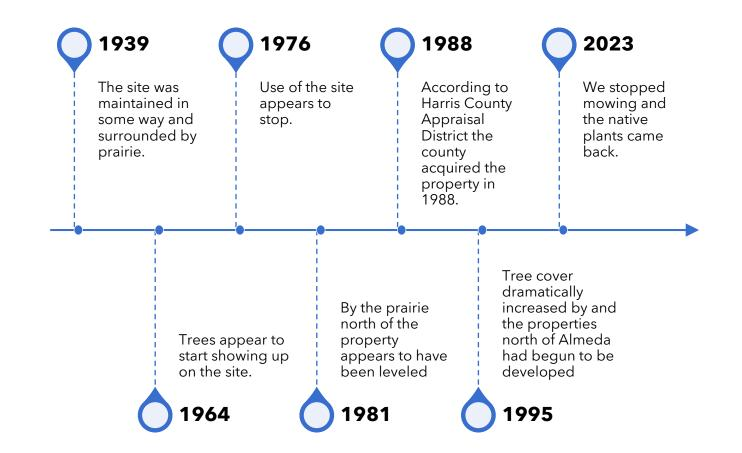




Is this truly "remnant" prairie?

- It depends on the definition
- This area was historically native prairie
- It does appear to have been disturbed
- The assemblage of species returning seems to indicate it is

What do we know about park's history?



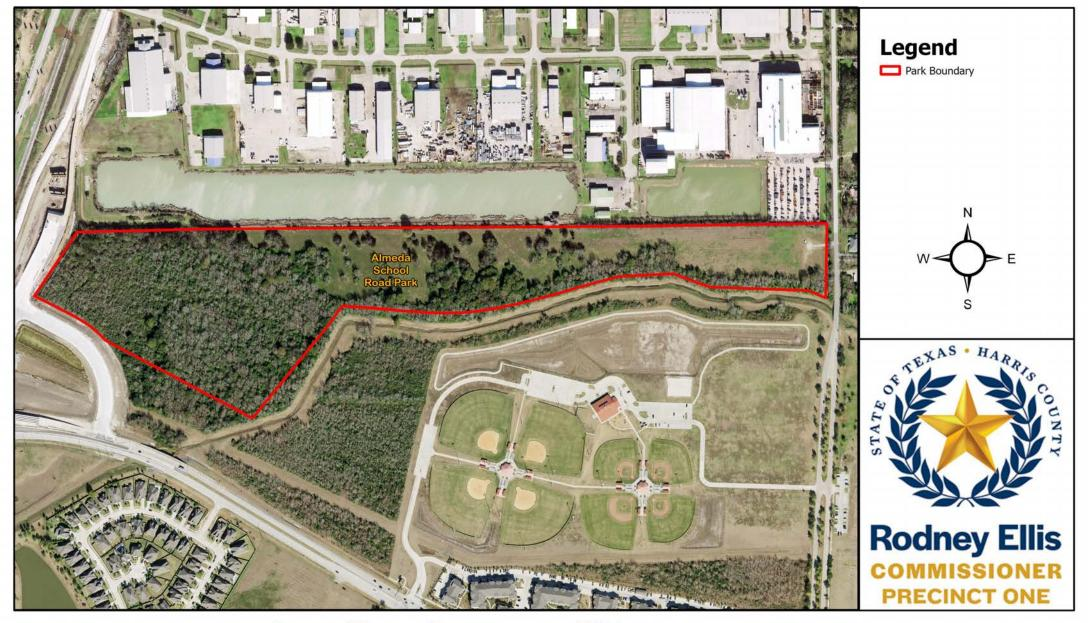
1939 Farm Service Agency Aerial Imagery







0



0 462.5 925 1,850 Feet

What have we found?

٠

- Violet ruellia
- Traub's rain-lily
- Rattlesnake master
- Texas prairie parsley
- Hemp dogbane
- Green antelopehorn
- Oppositeleaf spotflower
- Ovateleaf cacalia
- Golden tickseed
- Southern sneezeweed
- Narrowleaf sunflower
- Sharp blazing star
- Prairie blazing star
- Upright prairie coneflower •
- Blackeyed susan

- Texas coneflower
- Southern seaside goldenrod
- Missouri ironweed
- Clasping venus' lookingglass
- Hypericum sp.
- Spiderwort
- Silky evolvulus
- Cherokee sedge
- Fimbristylis sp.
- Common persimmon
- Yellow wild indigo
- Scarlet pea
- Powderpuff


- Yellow puff
- Louisiana vetch
- Meadow pink
- Prairie nymph
- Large grass-leaved rush
- Browne's savory
- Lyre leaf sage
- Crow poison
- Winged loosestrife
- Winecup mallow
- Maryland meadowbeauty
- Spring lady's tresses
- Velvet panicgrass
- Texas wintergrass
- Longtom paspalum

- Brownseed paspalum
- Longspike tridens
- Virginia buttonweed
- Saw greenbrier
- Carolina horsenettle
- Sugarberry
- Beaked cornsalad
- Frogfruit



What do we need to work on?

- Preventing invasive species and woody plant encroachment
 - Thinning the tree mottes
 - Controlling Macartney Rose, Vasey Grass and Tallow Trees
- Collecting seeds to be replanted at this site and others



Other Candidates for Prairie Restoration

Blue Ridge Park

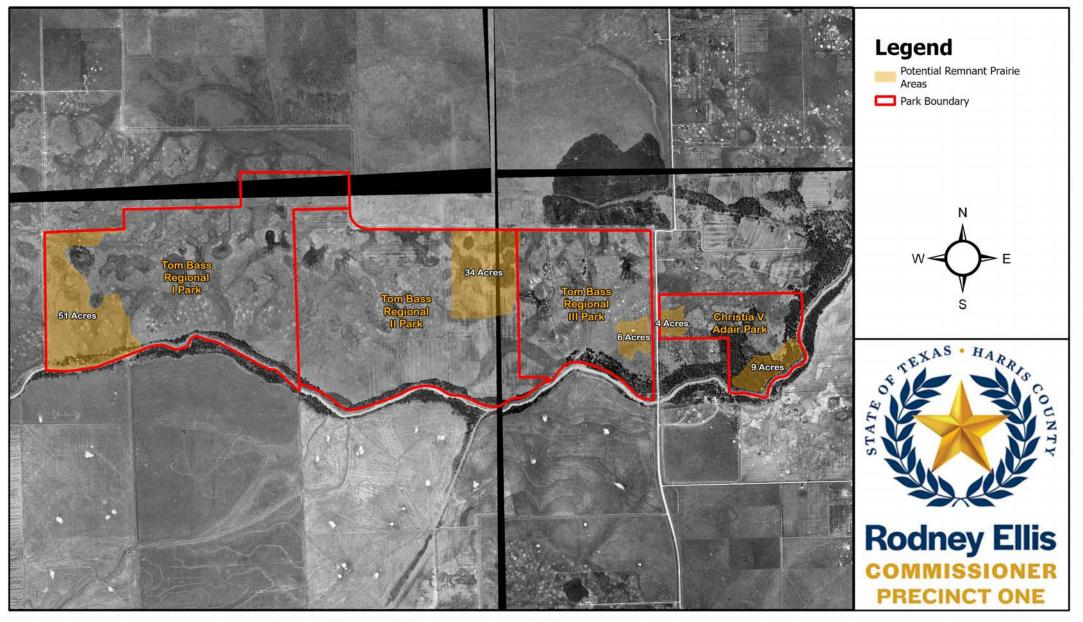
Tom Bass I Park

Tom Bass II Park

Tom Bass III Park

Adair Park

El Franco Lee Park



0 1,250 2,500 5,000 Feet





1,250 2,500 5,000 Feet



1,250 2,500 5,000 Feet

Produced by Royce Daniels

What do we need help with?



- Plant surveys
- Bird surveys
- Seed collection
- Awareness



We realized we may have native prairie left

We stopped mowing

The prairie showed signs of recovery

Work still needs to be done



Rodney Ellis commissioner precinct one

Royce Daniels Environmental Field Operations Coordinator Royce.Daniels@cp1.hctx.net 832-584-1260

Thank you!