

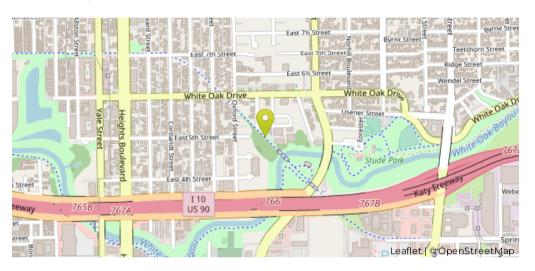
MKT Trail at 5th St (Heights) February 2022 Report




Christopher Whaley, christopher.whaley@hgac.com 03/01/2022

February 1, 2022 → February 28, 2022

Counting Sites Map





Monthly Updates:

The bridge across White Oak Bayou to the east of this counter remains closed. H-GAC staff has also confirmed that the equipment is counting accurately, but all traffic is being counted as pedestrians rather than being separated into pedestrians or cyclists. While we believe it is an accurate count, we deployed a secondary counter in mid-December to verify this. We will publish this data as a companion to the official Eco-Visio report.

February 1, $2022 \rightarrow$ February 28, 2022

Key Figures Summary

Site	Total ▼	Daily Average	Peak Day	Peak Count
MKT at 5th	3,236	116	Mon Feb 28, 2022	481
MKT at 5th Pedestrian	3,236	116	Mon Feb 28, 2022	481
Pedestrians SB	2,025	72	Mon Feb 28, 2022	291
Pedestrians NB	1,211	43	Mon Feb 28, 2022	190
MKT at 5th Cyclist	0	0	Sun Feb 13, 2022	0
Bicycles SB	0	0	Thu Feb 17, 2022	0
Bicycles NB	0	0	Tue Feb 1, 2022	0

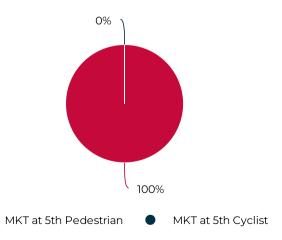


February 1, 2022 → February 28, 2022

Daily traffic



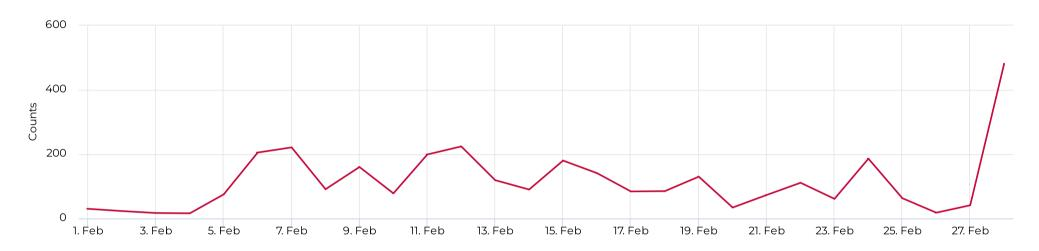
Distribution



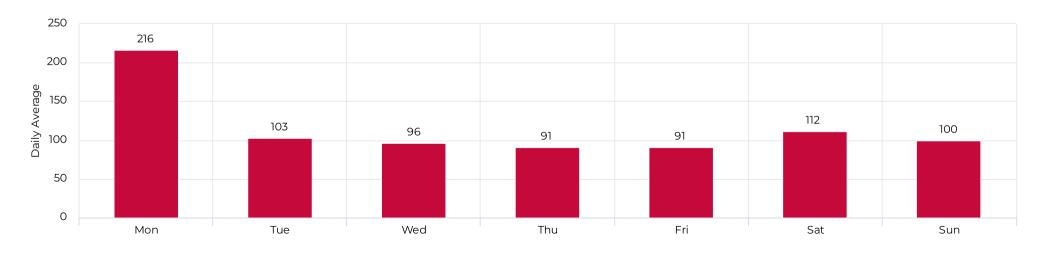


February 1, 2022 → February 28, 2022

Daily Data (Pedestrian)



Pedestrian Profile (Daily)





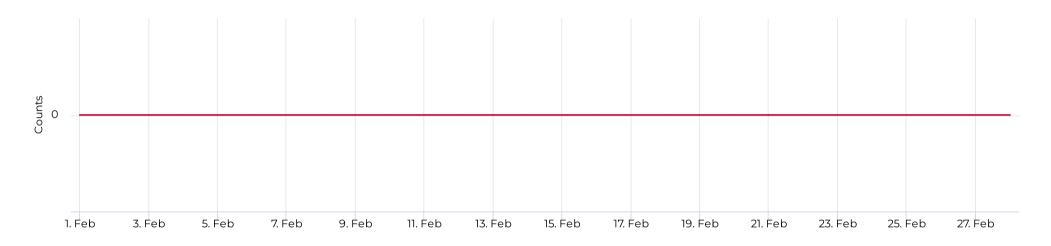
February 1, 2022 → February 28, 2022

No Data

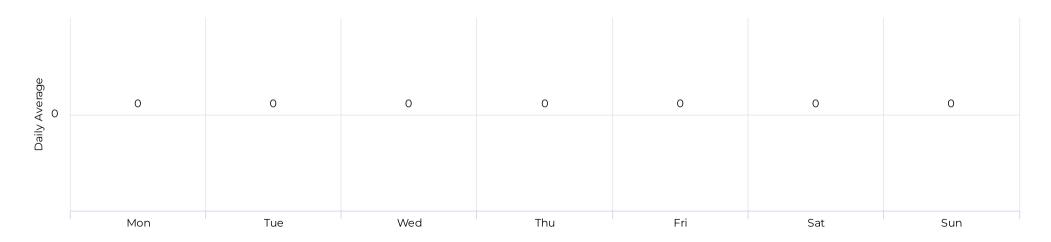
No Data

February 1, 2022 → February 28, 2022

Cyclist Total (Daily)



Cyclist Profile (Daily)





February 1, 2022 → February 28, 2022

No Data

No Data

7