### BayouLandConservancy

Partnership and Urban Conservation in the Houston Region

March 14, 2017



### Community Supported 501c(3) Non-profit

### Vision:

Preserving Greater Houston's natural spaces for wildlife and people

Bayou Land Conservancy permanently protects wetlands and other ecologically valuable habitat through partnerships with willing landowners. We preserve land for wildlife habitat, flood mitigation, and enhanced water quality. Our programs connect the public to nature through recreation, education, and stewardship.





	DONATE NOW			BECOME A MEMBER			JOIN OUR MAILING LIST	
	home	about us	preserves	events	education	spring creek greenway	deer park prairie	contact us
Community Supported 501c(3) Non-profit								

### Mission:

**Bayou Land Conservancy permanently** protects wetlands and other ecologically valuable habitat through partnerships with willing landowners. We preserve land for wildlife habitat, flood mitigation, and enhanced water quality. Our programs connect the public to nature through recreation, education, and stewardship.

# What is a land trust?

Their mission is to preserve land via conservation easements and/or acquisition.

# What is a land trust?

There are 30 land trusts in Texas that hold conservation easements and 1,100 land trusts in the U.S.

# **BLC Preservation: 12,500 acres**



### **Focus Area: Lake Houston Watershed**



## What is a Conservation Easement?

- Voluntary legal agreement between a landowner and conservation organization that places restrictions on specified future uses.
- Land ownership carries with it a bundle of rights—the right to occupy, lease, sell, or develop.
- A landowner can give up one or more of those rights for a purpose such as conservation while retaining ownership of the remainder of the rights.
- Land Trust holds the defined RIGHTS, often termed DEVELOPMENT RIGHTS

# What is a Conservation Easement?

A conservation easement must achieve at least one of the following conservation purposes

- Public recreation or education
- Protects natural habitat
- Scenic enjoyment
- Historically important land

Must be made in perpetuity

# **Variety of Conservation Easements**

eron

ale

iddings

La Grang

Heame

Bryan

College

### **Types of Conservation Easements BLC holds:**

Hontsville

Private land conservation

Rosenberg

Needville

- Public park space
- Wetlands preservation and conservation
- From five to 2,000 acres

EastBemard

Wharton

Eagle Lake

Coastal flats to prairies to wooded riparian habitat

Missouri City

Pearlape

Friendswood

seabrook.

eague City

allettsville

190

Santa Fe Content may not reflect National Geographics current map policy. Sources : National HERE, UNEP-WCMC, USGS, NASA, ESA, METI, NRCAN, GEBCO, NOAA, increm

Livingston

LIVINGSTON

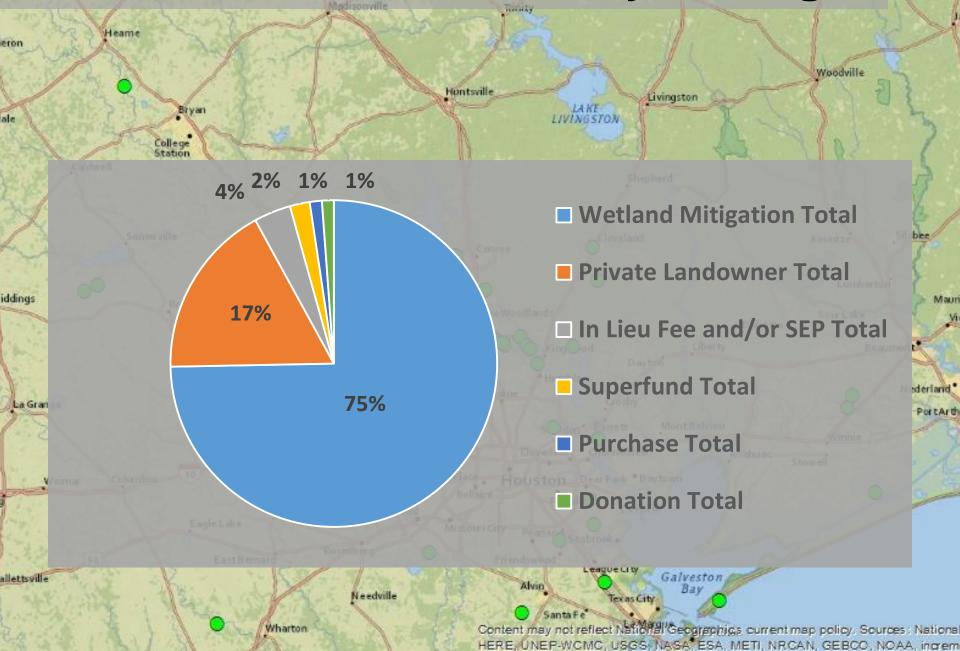
Woodville

Mauri

erland."

PortArth

## **Conservation Easements by Acreage**



# **Benefits of Conservation Easements**



ale

iddings

La Grang

Increase stormwater absorption capacity (flood

Hontsville

Woodville

Mauri

erland."

PortArth

Livingston

LA KE

LIVINGSTON

mitigation)


College

Bryan

Heame

- Enhance water quality
- Permanent land preservation
- Tax benefits









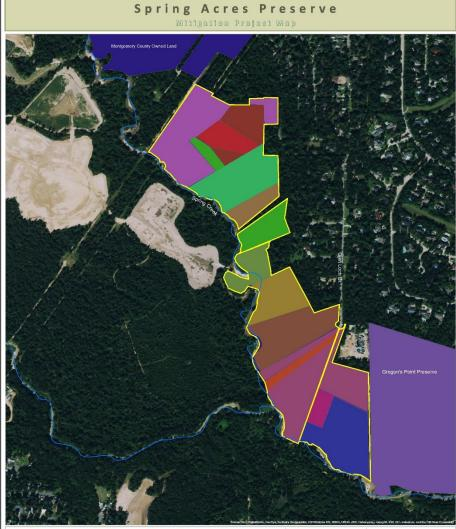












#### Legend

Spring Acres Conservation Easement 84.3 acres



### **SPRING CREEK GREENWAY**

 33 mile connected Greenway
 12,000 acres
 Connects Harris County to Montgomery County
 Provides \$20 million in ecosystem services annually

©Matt Buckingham 2011

### **SPRING CREEK GREENWAY**

Partnership Between
Bayou Land Conservancy
Harris County
Montgomery County
The Woodlands
Development Company
The Woodlands Township
Private Land Owners

©Matt Buckingham 2011

# Spring Creek Greenway & Portions of Cypress Creek Greenway

Bush Intercontinental Airpor

**US 59** 

145

Spring

Cypress Cree

Creek

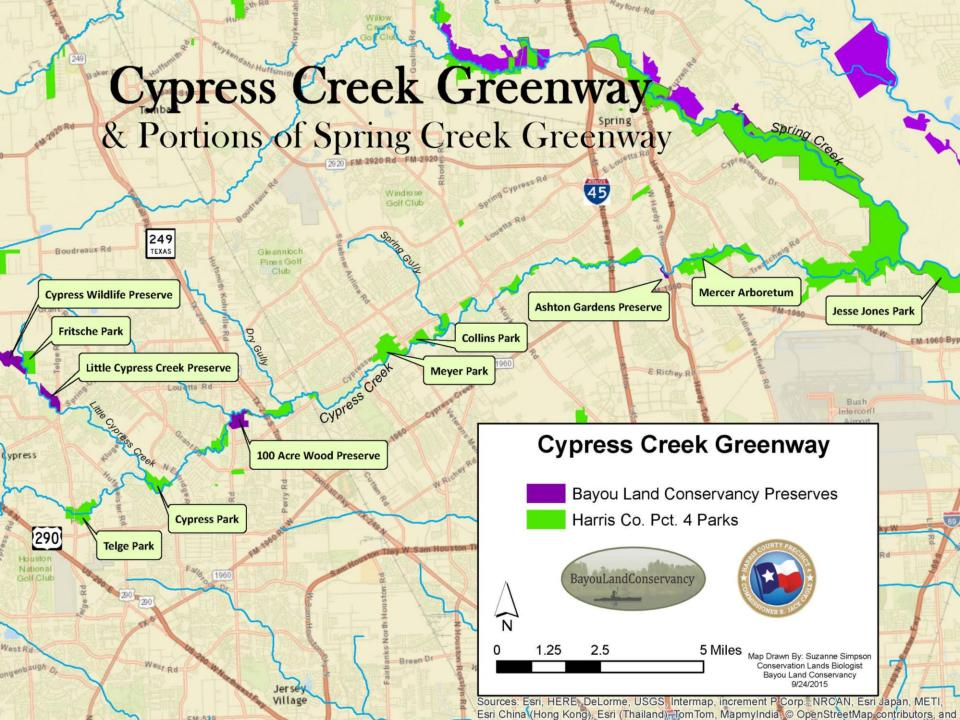
#### Bayou Land Conservancy Preserves

1 - Creekside Preserves 2 - Dawnwood Preserve 3 - Spring Acres Preserve 4 - Grogan's Point Preserve 5 - Montgomery County Preserve 6 - Spring Creek Bend Preserve 7 - Old Riley Fuzzel Rd Preserve 8 - Peckinpaugh Preserve 9 - Spring Trails Preserve 10 - Bald Cypress Preserve 11 - Bender Preserve 12 - Giant Cypress Preserve 13 - Curry Lake Preserve 14 - Bahr Woods Preserve Bayou Land Conservancy Preserves County and Partner Lands 5 Miles

## **CYPRESS CREEK GREENWAY**



- Partnership Between:
- Bayou Land Conservancy
- Harris County Precinct 4
- Harris County Flood Control District
- MUD Districts
- Private Land Owners
- Cypress Creek Flood Coalition

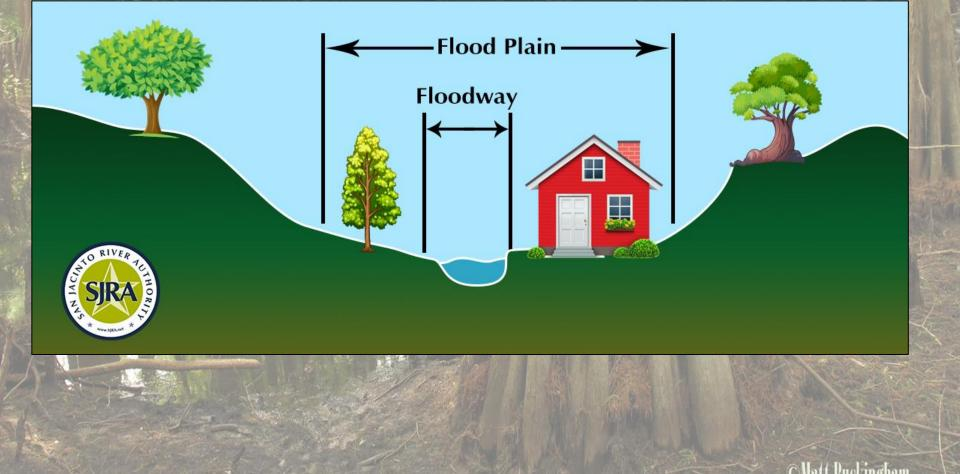


### Arguments against conservation

- 1. Houston will always flood
- 2. Burden on Houston's economy
- 3. Too much damage already done

Watt Duckingham

### "Houston will always flood"



### Arguments against conservation

- 1. Houston will always flood
- 2. Burden on Houston's economy
- 3. Too much damage already done

Quatt Duckingham

### "Wetlands are an economic burden"



Watt Duckingham

### "Wetlands are an economic burden"



Watt Duckingham

### Arguments against conservation

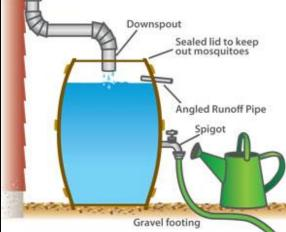
- 1. Houston will always flood
- 2. Burden on Houston's economy
- 3. Too much damage already done

### "We've already paved too much"

- 1. Conserve pristine wetlands
- 2. Restore impacted floodplains
- 3. Implement green infrastructure

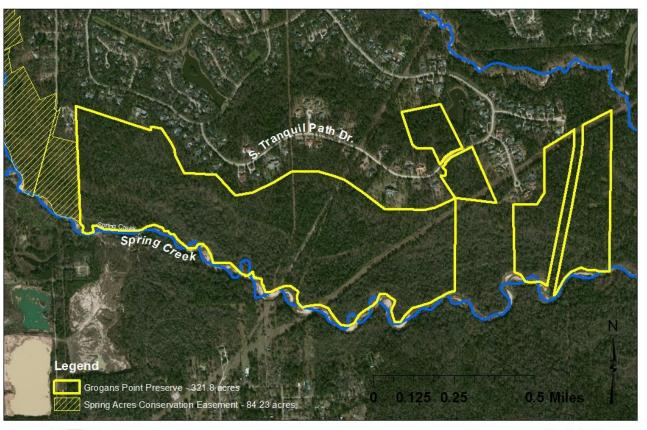






Watt Duckingham

## GROGAN'S POINT PRESERVE: CASE STUDY IN CONSERVATION PLANNING



Grogan's Point Preserve - 321.8 acres Spring Creek Greenway

BayouLandConservancy

Map Created By: Stephanie Prosser Bayou Land Conservancy 5/28/2015 Image Source: www.esri.org Imagery: 2012, True Color Texas State Plane, South Central, NAD83

### http://conservationeasement.us/

### **NCED** NATIONAL CONSERVATION EASEMENT DATABASE

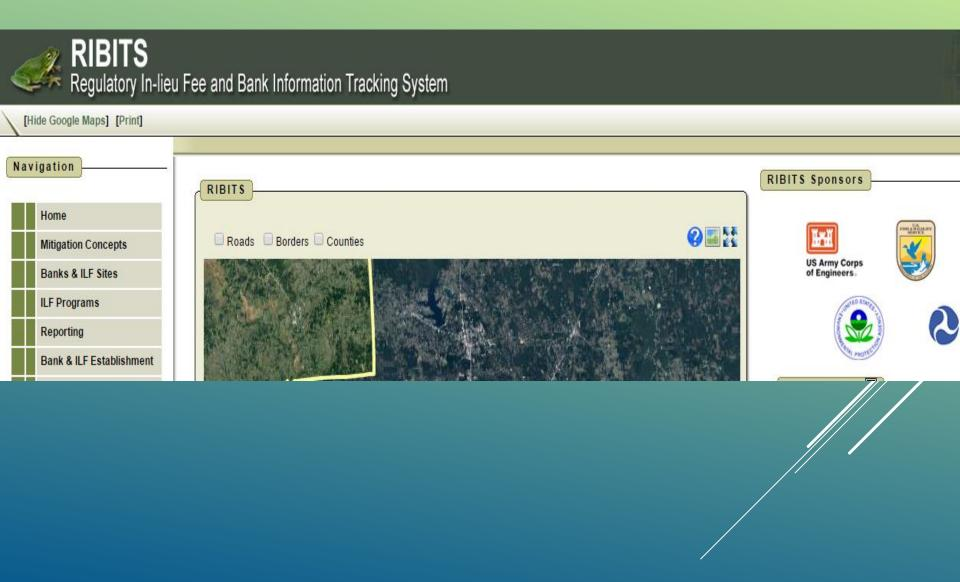
> SEARCH NCED EASEMENTS MY NCED ABOUT CONTACT US View NCED Maps G Quick Searches + Advanced Search New runswick Add an Easement Nova Scotia Vermont Featured Quick Searches Nyomin New Hampshire View easements by Easement Holder Nebraska Massachusetts -> Federal United States Rhode Island Nevada Native American Connecticut -> State New Jersey -> Regional Agency Delaware Arkans -> Local Government Maryland Mississinn District of Mexico -> Non-Governmental Columbia Organization **NCED At A Glance** -> Private -> Jointly Held Number of Conservation Easements: 130,758 View Maps Total Acres: 24,717,062 -> Unknown Landowner Last Update: October 2016 formia Gulf of -> Territorial

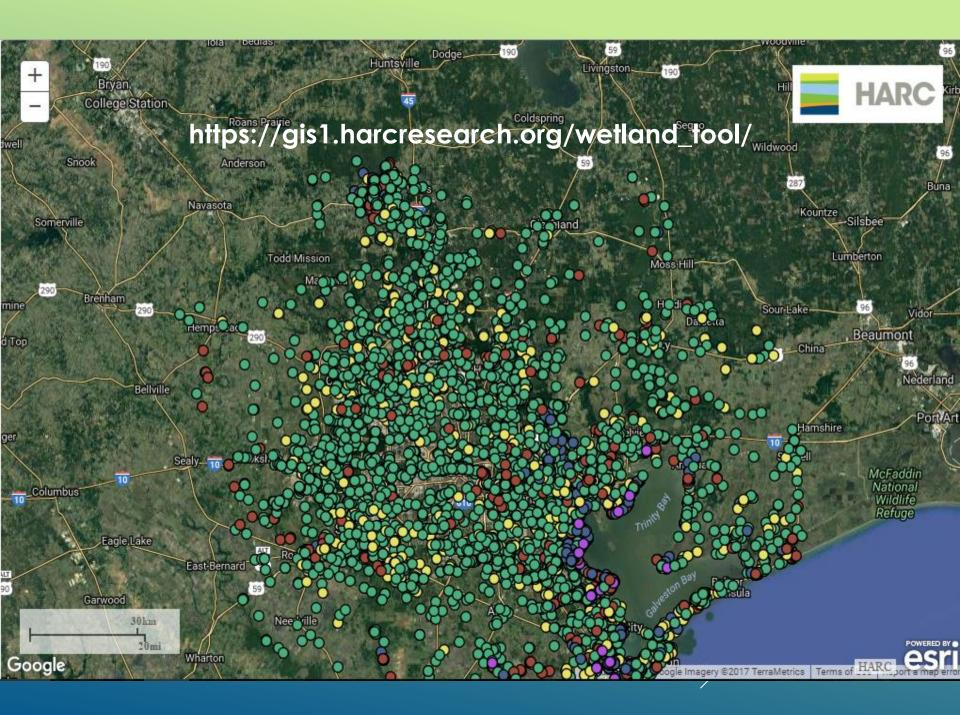
Log in

Create Account

(2) Help

### https://ribits.usace.army.mil/





### ssimpson@bayouland.org

- > 281-576-1634 (o)
- ► 713-628-4200 (c)

## SUZANNE SIMPSON, LAND STEWARDSHIP DIRECTOR