

**Advisory Committee Meeting #2** 

Preferred Conceptual Plan March 2, 2010



#### **AGENDA FOR ADVISORY COMMUNITY WORKSHOP #1**

- Project Overview and Timeline
- Planning Area Overview
- Workshop #I What We Heard
- Preferred Conceptual Plan Overview
- UH Downtown Hardy Yards Focus Area
- Discussion and Comments
- Next Steps





NORTHSIDE | LIVABLE CENTERS STUDY



#### **THE LIVABLE CENTERS PROGRAM**

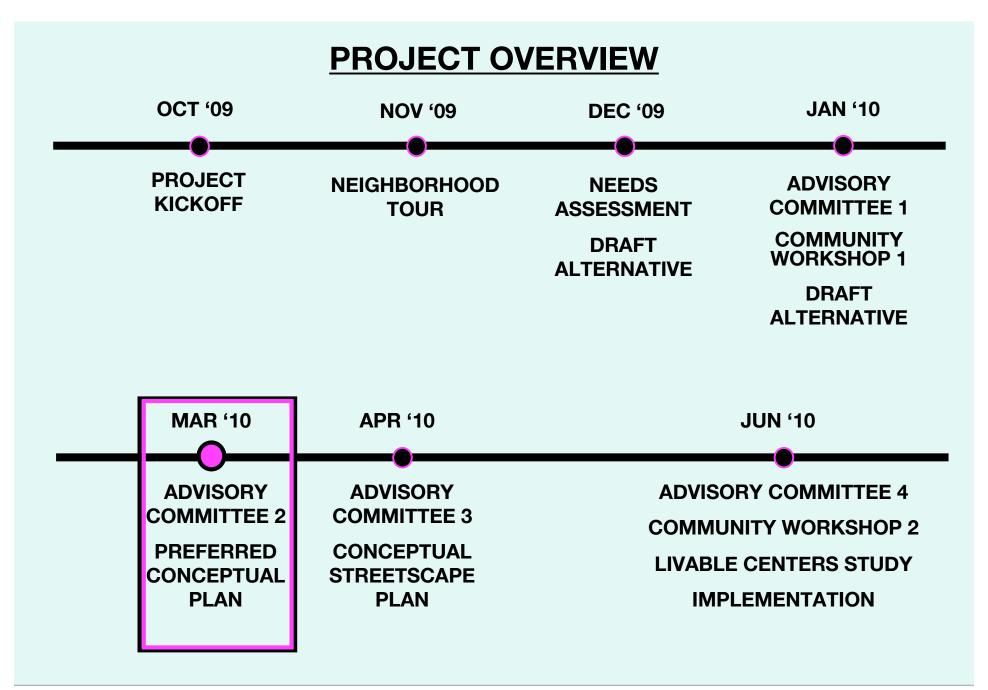
Seeks to create neighborhoods that are:

- Compact and Mixed-Use
- Designed to be Walkable
- Connected and Accessible



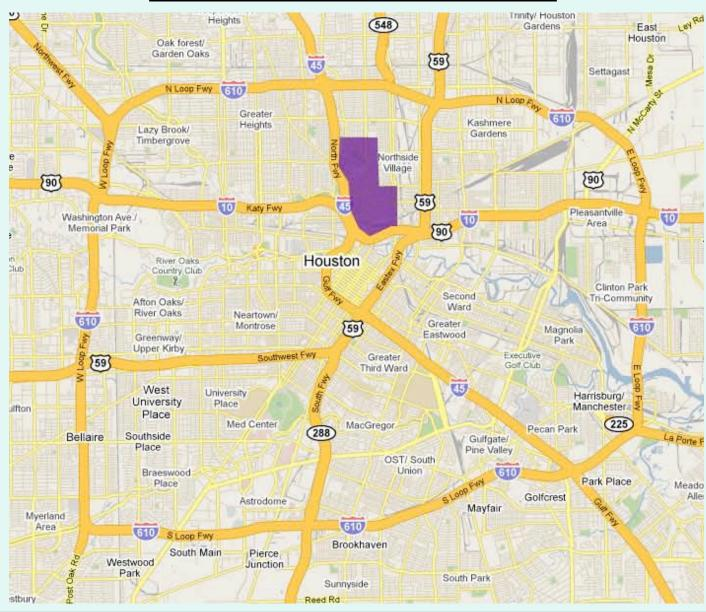








#### **LOCATION AND CONTEXT**









#### **LOCATION AND CONTEXT**






VAN METER WILLIAMS POLLACK

#### **HISTORY OF RAIL IN NORTHSIDE**



N Main and Hogan - Early 1900s



N Main and Hogan - Today

#### **HISTORY OF RAIL IN NORTHSIDE**



N Main and Hogan - Early 1900s



N Main and Hogan - Tomorrow




NORTHSIDE | LIVABLE CENTERS STUDY




## REDEVELOP INDUSTRIAL AND COMMERCIAL PROPERTIES



### DEVELOP MIXED-USE COMPLEXES AND MULTI-FAMILY HOUSING THAT INTEGRATES WITH TRANSIT




## CREATE VIBRANT COMMUNITY GATHERING PLACES AND PARKS






# IMPROVE THE PEDESTRIAN NETWORK AND CREATE BIKEWAYS



#### IMPROVE THE VISUAL APPEARANCE OF COMMERCIAL **CORRIDORS AND HISTORIC RESIDENTIAL AREAS**







# COMMUNITY WORKSHOP # 1 - WHAT WE HEARD





VAN METER WILLIAMS POLLACK

• The Light Rail can not be a barrier. Pedestrian crossings around stations need to be well-designed and safe, especially near schools.





• Northside should have a unique streetscape and signage to foster identity.






• The N Main Street tunnel is unacceptable for pedestrians, new connections to Downtown must be

created.







 Transit plazas should be planned around stations, especially at N Main and Quitman Streets.





• The Little White Oak Bayou should be used as a community resource and should have a strong connection to transit.






• Hardy Yards should be a focused site for development, and needs to provide services (groceries, restaurants etc.) that benefit all of Northside.





• Fulton Street is an important neighborhood thoroughfare, it needs to be improved with the pedestrian in mind.






• Redevelopment along N Main Street will be key to walkability, safety and positive change.





• Both affordable and mixed-income housing is needed within walking distance of transit stations.






• Future expansion of the UH Downtown campus can potentially bring positive benefits to the Northside neighborhood.





• Incentives are needed for the right kind of development. Standards for parking and water retention should be amended.







NORTHSIDE | LIVABLE CENTERS STUDY



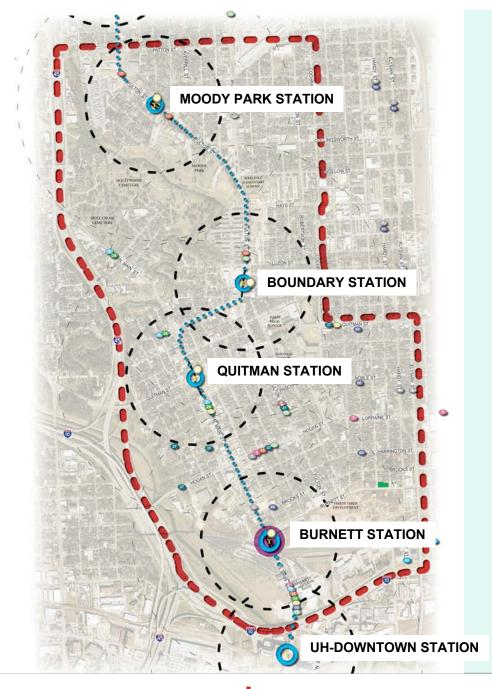


#### **PLANNING AREA**





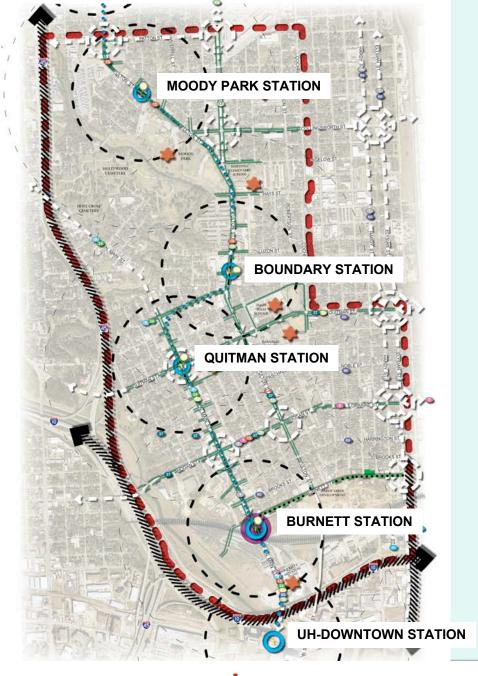




#### **NEW TRANSIT STATIONS**



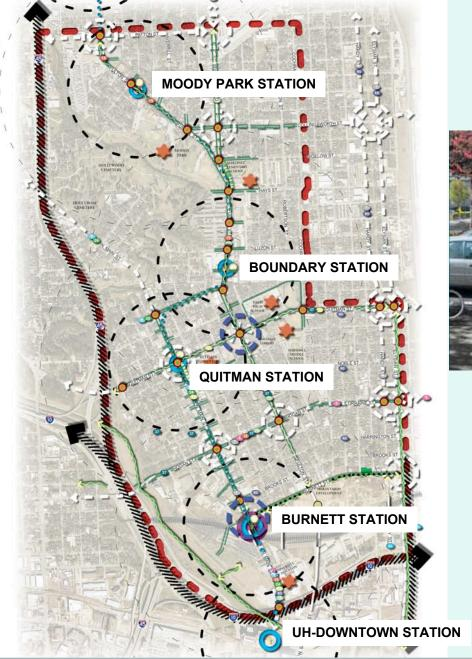




# IMPROVED STREETS AND SIDEWALKS







# NODES OF INITIAL INVESTMENT AND CROSSINGS









#### **PARKS AND OPEN SPACES**







## COMMERCIAL CORRIDORS - AREAS OF OPPORTUNITIES









# LARGER AREAS OF OPPORTUNITIES





VAN METER WILLIAMS POLLACK



### SMALLER AREAS OF OPPORTUNITIES

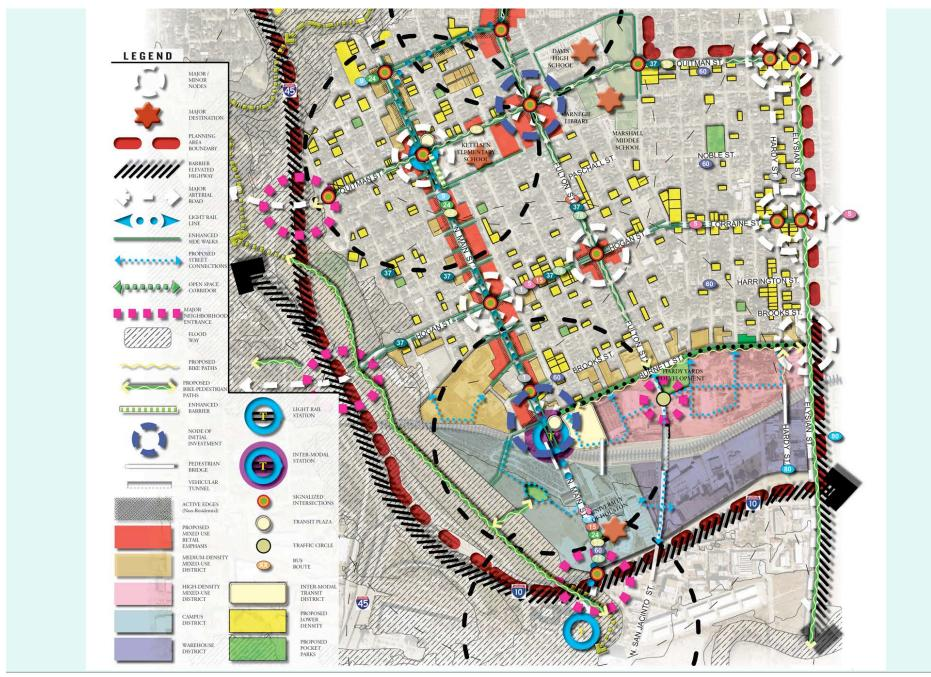

















#### **UH DOWNTOWN - HARDY YARDS FOCUS AREA**





#### **NEXT STEPS**

- Analysis of Feedback
- Final Preferred Conceptual Plan
- Streetscape Concepts
- Advisory Committee Meeting 3 April
- Community Workshop 3 June





Need more info? Visit: http://www.h-gac.com/livablecenters

Contact: Adam Rosa (Van Meter Williams Pollack)

(303) 298-1480 x 17 adam@vmwp.com

Meredith Dang (H-GAC)

(713) 993-2443 meredith.dang@h-gac.com

