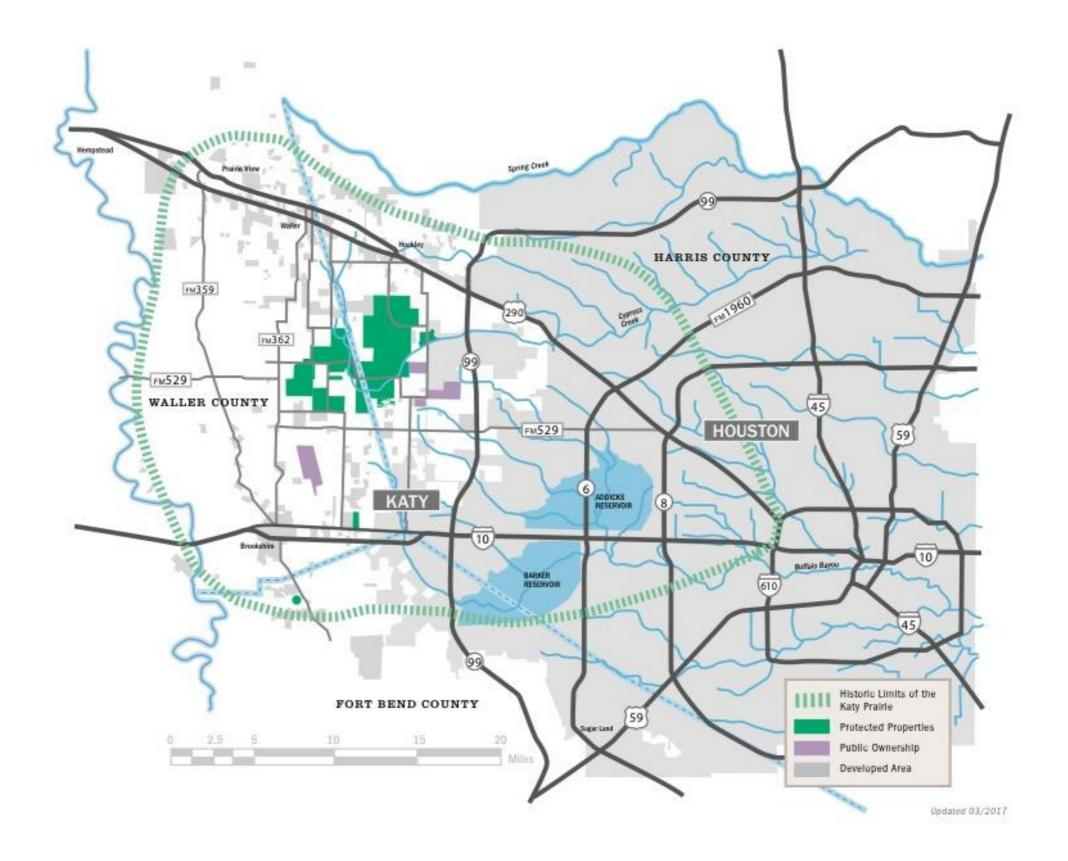
Mitigation Banking and Non-Profits

Mary Anne Piacentini, Executive Director



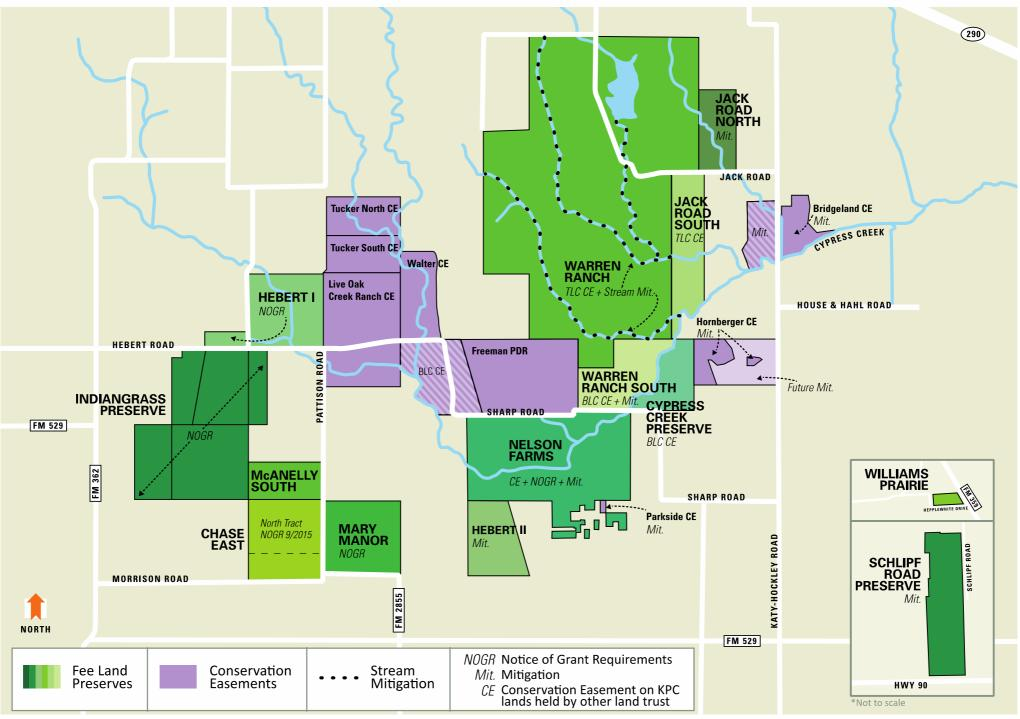








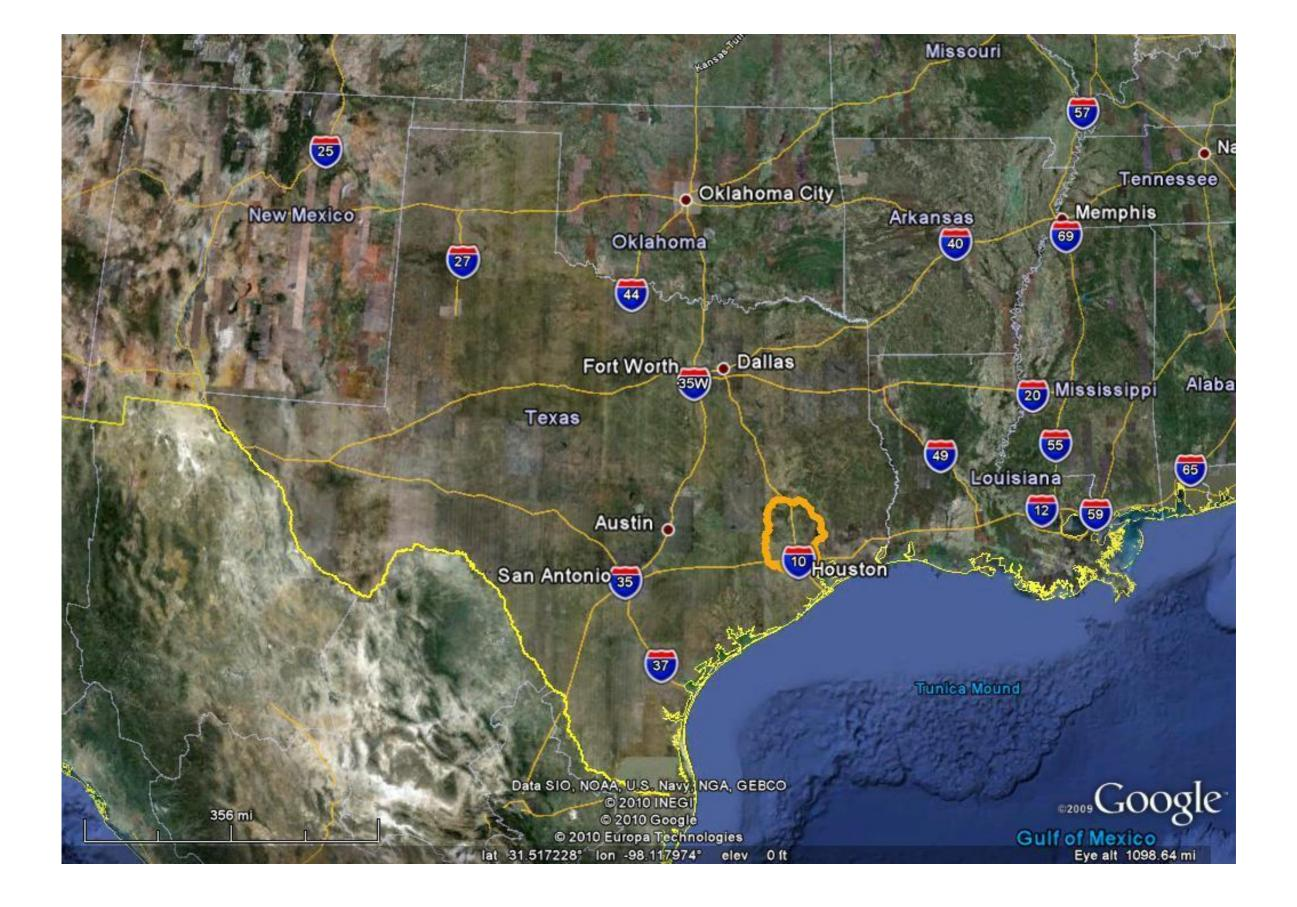
Katy Prairie Conservancy Fee Land Preserves and CEs







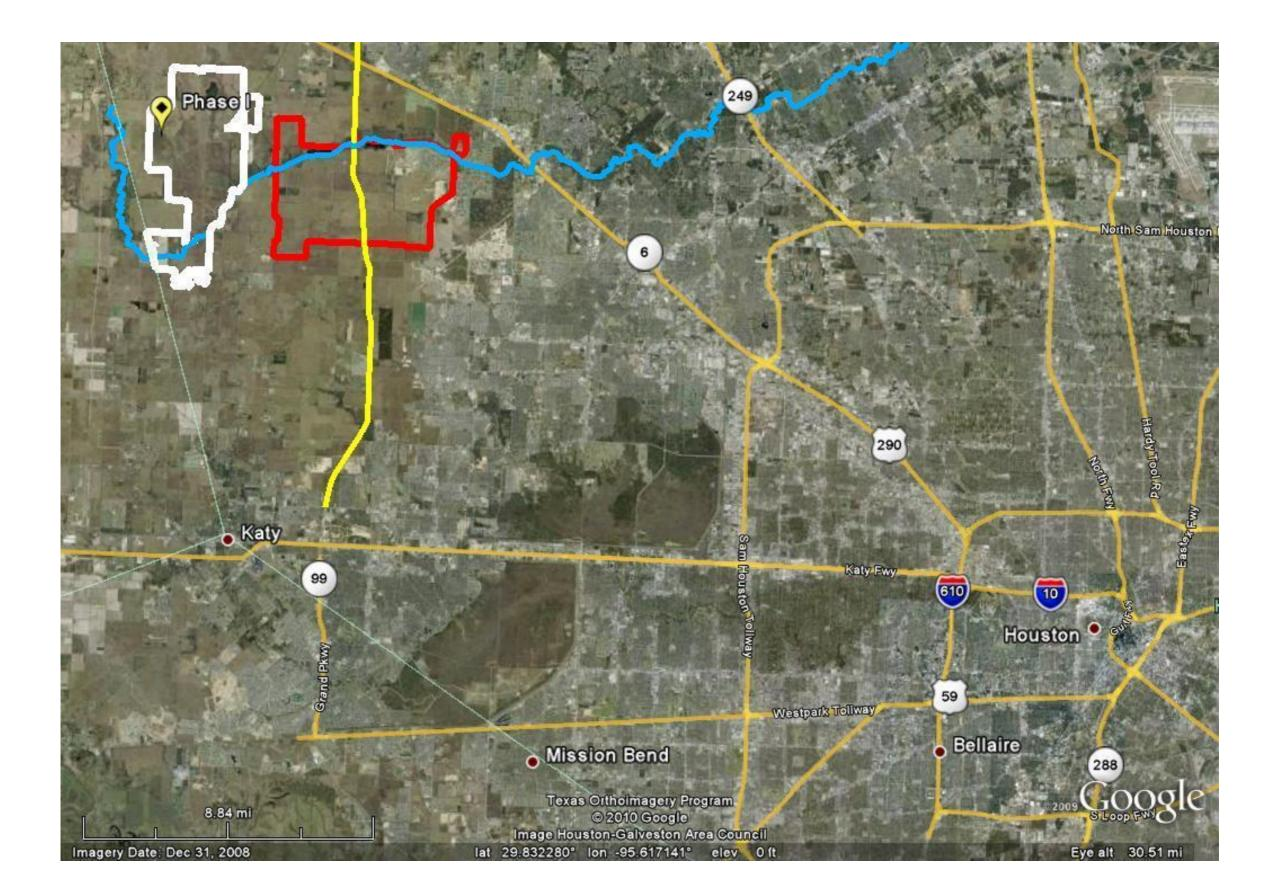
















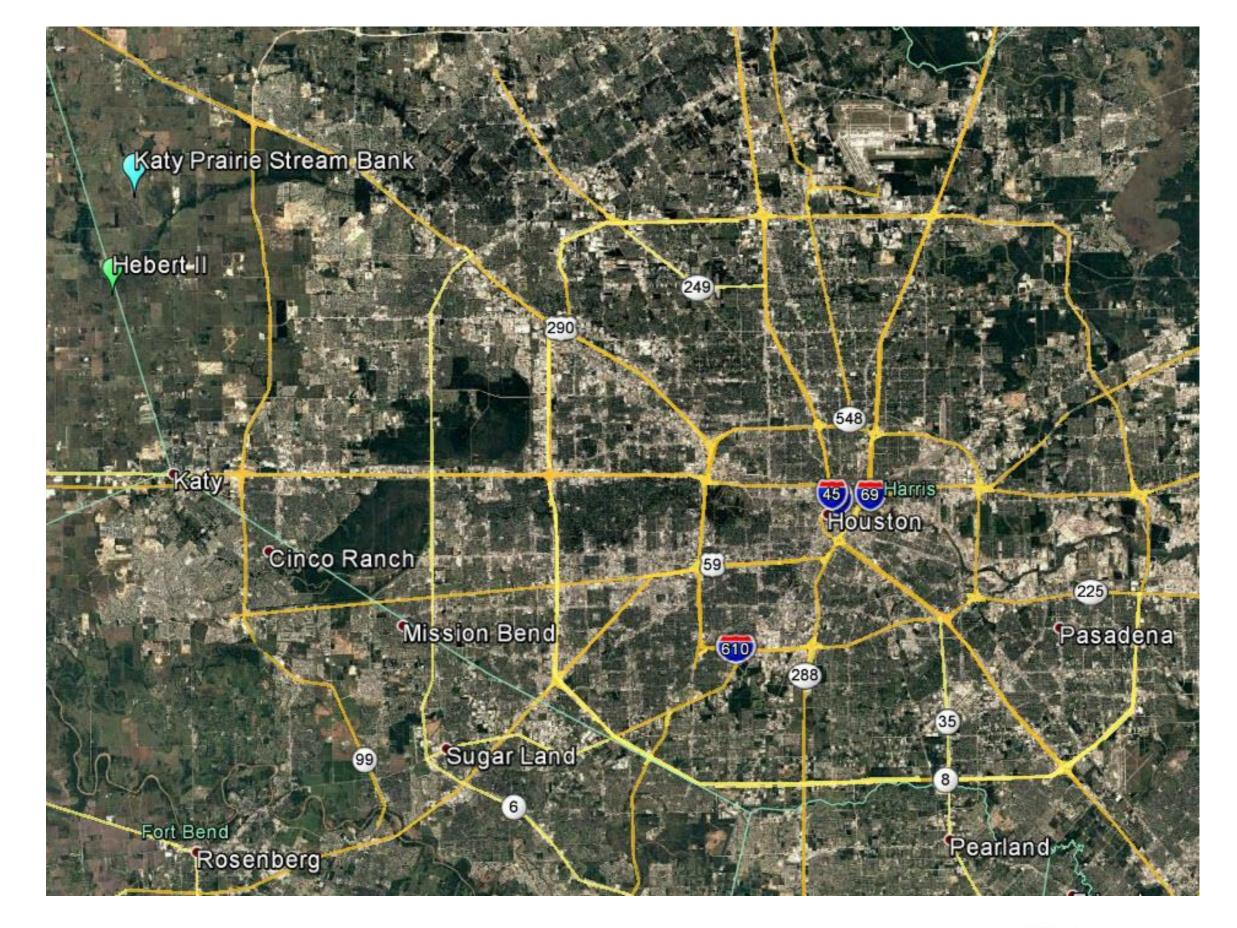














Hebert II Overview

- Located in Addicks/Barker Overflow Area
- Potential in substantial uptick in credit total with development of new tool for measuring functional lift of Palustrine Emergent Wetlands
- Prospectus submitted in August 2013
- Conceptual Mitigation Plan submitted in June of 2014
- DRAFT Mitigation Plan submitted in October 2016
- Resubmittal of DRAFT Mitigation Plan anticipated in April of 2017 (can we talk about long delay)



KPSMUB Overview (Stream)

- The first major stream bank permitted in the Galveston District and one of the largest in the US
- Originally planned to be implemented in 5 phases over a 10-15 year period
- Phase 1 completed in early 2013 (~17,600')
- 3 of remaining 4 phases utilized to mitigate for impacts tied to Segments F1/F2/G of Grand Parkway (~62,000)
- Phase 2 DRAFT Mitigation Plan submittal in April of 2017



Phase I Approved Service Area

- Primary
 - Spring (12040102)
 - Buffalo (12040104)
- Secondary
 - West Fork of San Jacinto (12040101)
 - West Galveston Bay (12040204)
 - Austin-Oyster (12040205)



