# Upper Kirby Livable Centers Study Advisory Committee Meeting #2 Preferred Conceptual Plan

March 3, 2010



#### AGENDA FOR ADVISORY COMMITTEE MEETING #2

- Project Overview and Timeline
- Planning Area Overview
- Workshop #1 What We Heard
- Preferred Conceptual Plan Overview
- Civic Center Focus Area
- Discussion and Comments
- Next Steps



## PROJECT OVERVIEW AND TIMELINE



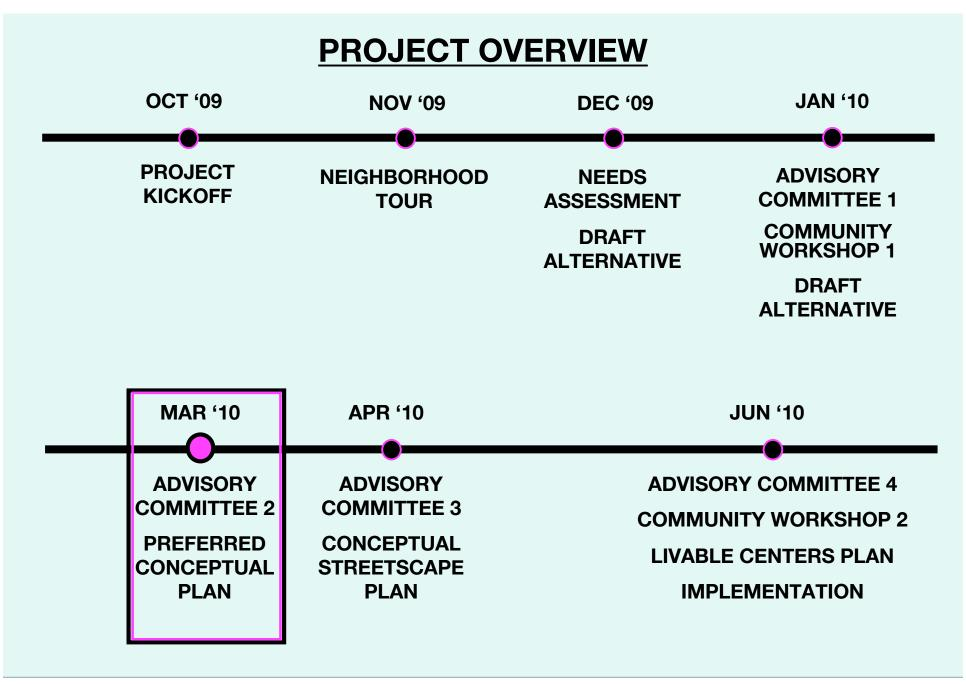
#### **THE LIVABLE CENTERS PROGRAM**

Seeks to create neighborhoods that are:

- Compact and Mixed-Use
- Designed to be Walkable
- Connected and Accessible





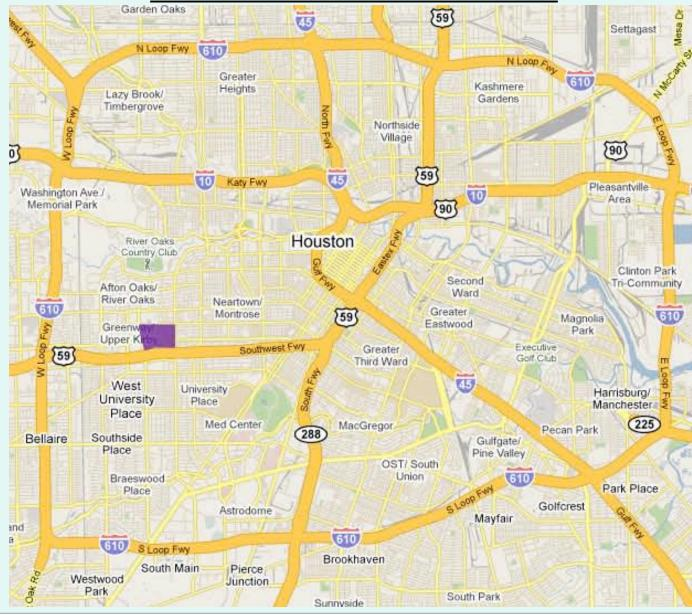




## PLANNING AREA OVERVIEW

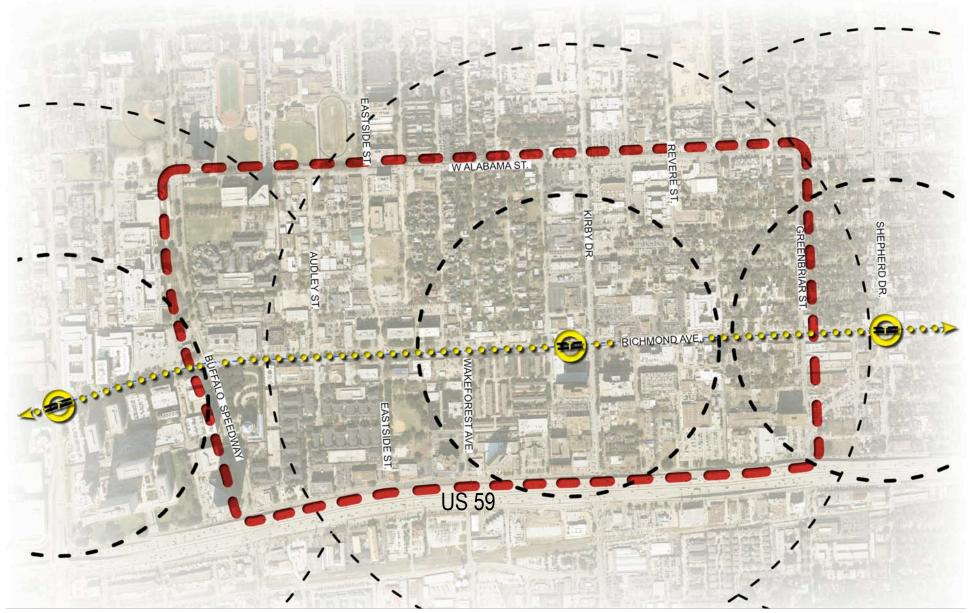


#### **LOCATION AND CONTEXT**





#### **LOCATION AND CONTEXT**









## COMMUNITY WORKSHOP #1 -WHAT WE HEARD





• Upper Kirby has the potential to be the "total package" for urban, mixed-use living. We need to promote Upper Kirby's urban identity.







• Parking should be treated as a utility / amenity. We need to create parking districts to ensure shared parking.





• We must ensure that rail doesn't cause massive congestion in the planning area.





• The Civic Center area is the heart of Upper Kirby and should be higher intensity, vibrant and mixed use.







• The Northwest District (Audley / Eastside) is ripe for redevelopment.





It all starts with good sidewalks and crosswalks.
Prioritize enhanced sidewalks on Richmond, Kirby,
Eastside and Alabama.





• Partner with Metro to provide a landscaped transit corridor.



Paris, France



Barcelona, Spain



Grenoble, France



• New neighborhood connections are needed, bringing together residential, office and retail areas.





• Gateways at I-59, Buffalo Speedway, Kirby and Greenbriar are critical.



Interstate 59 at Kirby Drive - Existing View



Gateway Concept at Interstate 59 - Upper Kirby Urban Design Master Plan



• Create more greenspaces and small pocket parks where possible.





• Pedestrian crosswalks on Richmond Avenue are absolutely essential to bring the neighborhood together.





• The Gallery Sub-District is a unique neighborhood amenity that should be celebrated.





## PREFERRED CONCEPTUAL PLAN OVERVIEW

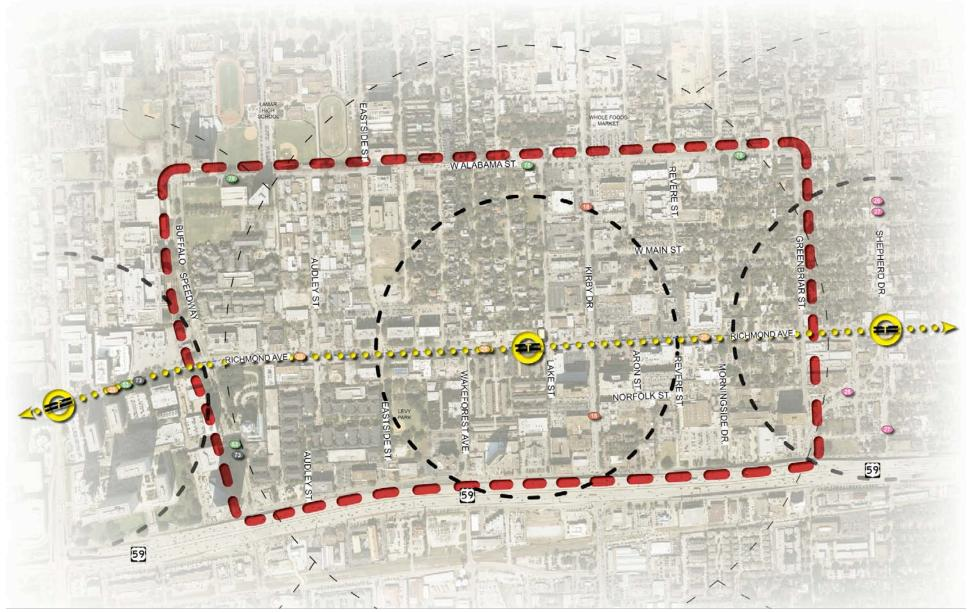


#### **PLANNING AREA**



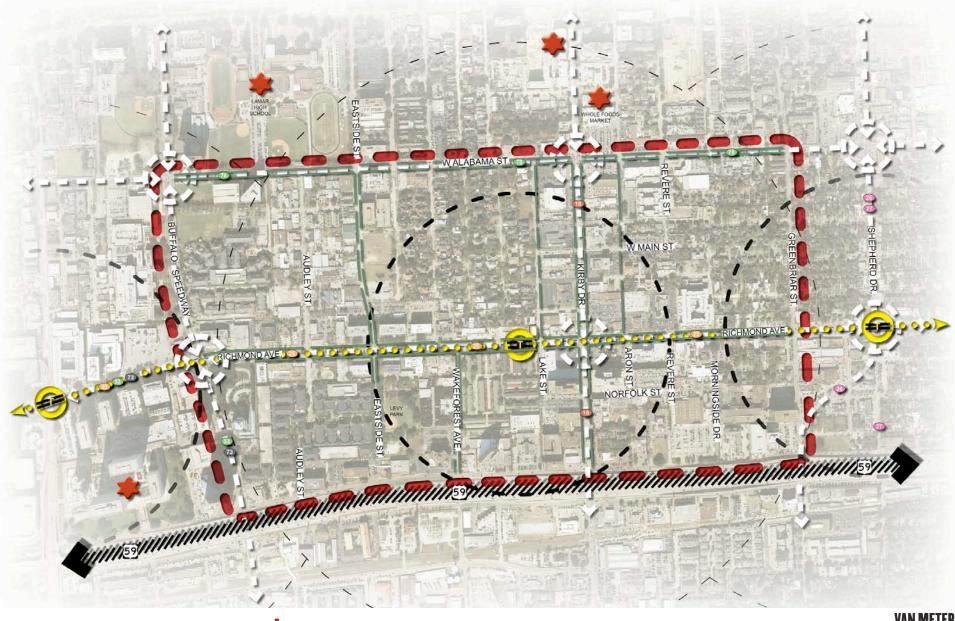


#### **NEW TRANSIT STATIONS**



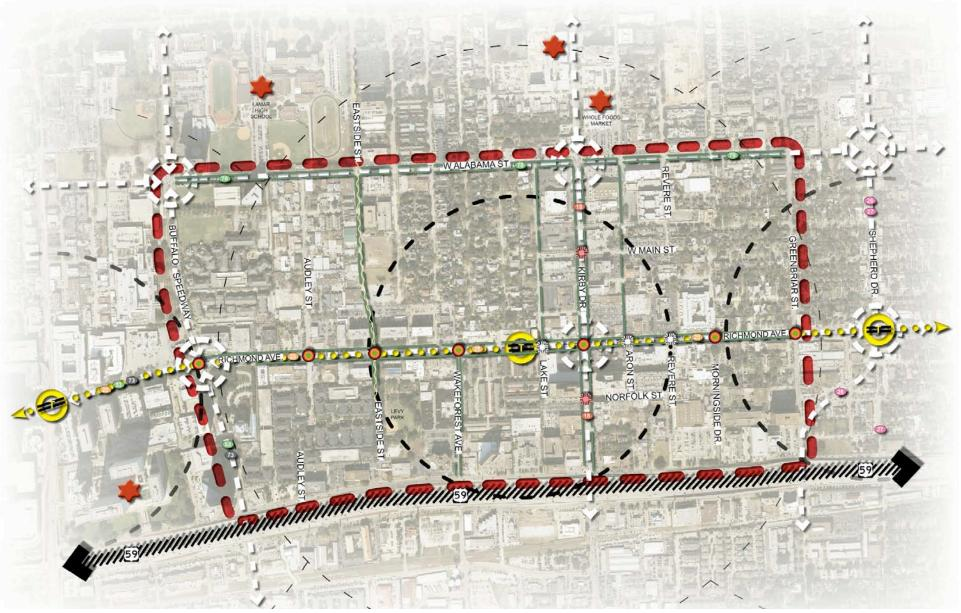


#### **SIDEWALK AND STREETSCAPE**



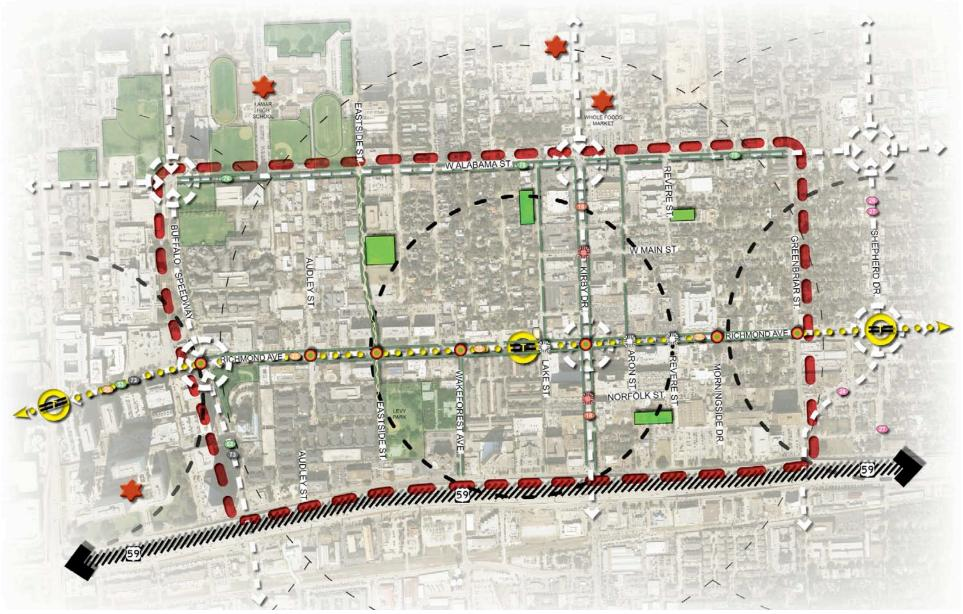


#### **PEDESTRIAN AND AUTO CROSSINGS**





#### PARKS AND OPEN SPACES



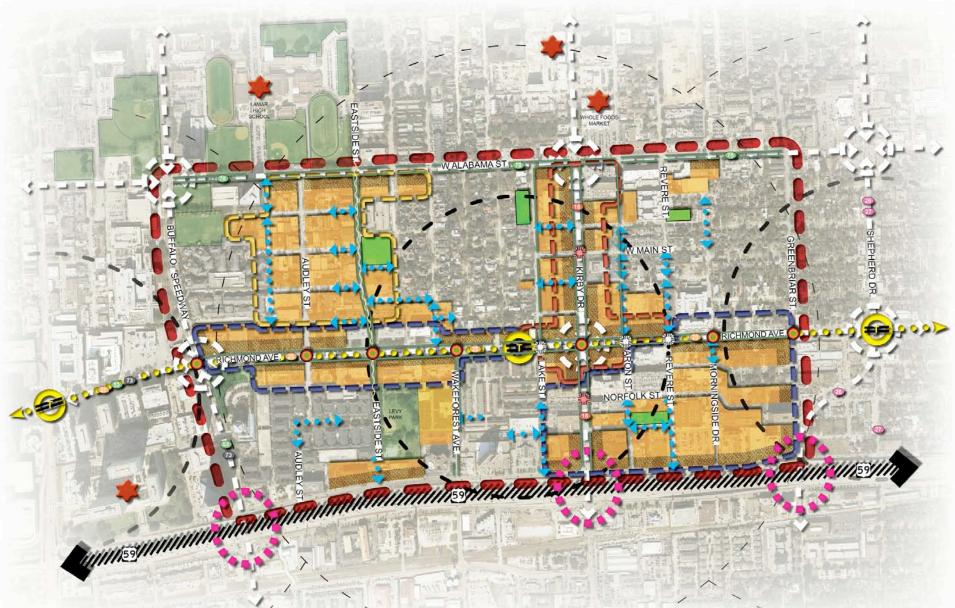


#### **AREAS OF OPPORTUNITY AND CONNECTIONS**



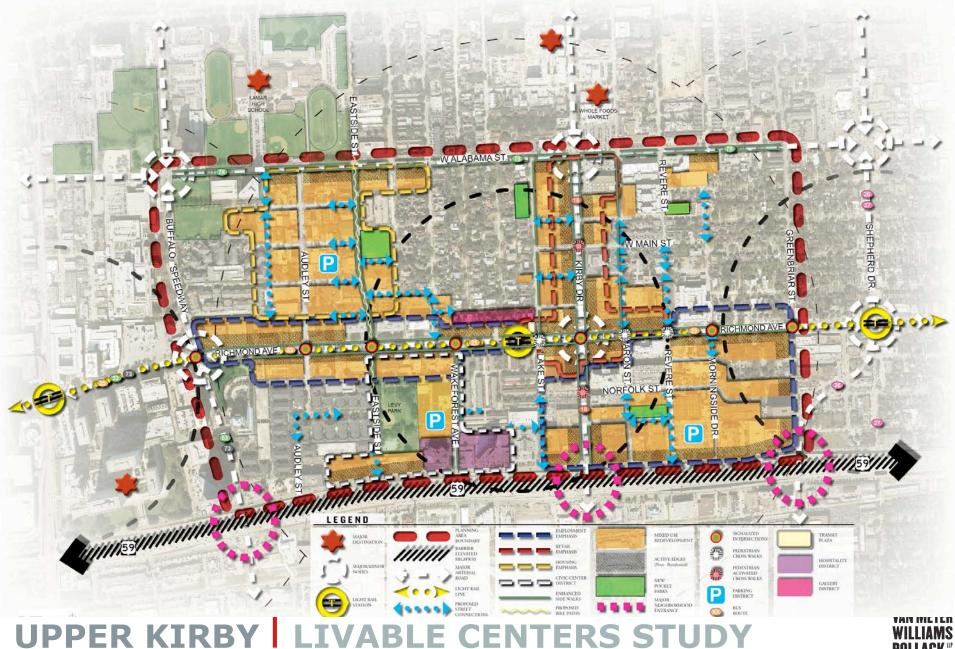









#### **CIVIC CENTER / GALLERY SUB-DISTRICTS**



**POLLACK** 

#### **FOCUS AREA: CIVIC CENTER**





#### **FOCUS AREA: CIVIC CENTER**





#### **NEXT STEPS**

- Analysis of Feedback
- Final Preferred Conceptual Plan
- Streetscape Concepts
- Advisory Committee Meeting 3 April
- Community Workshop 3 June





Adam Rosa (Van Meter Williams Pollack) (303) 298-1480 x 17 adam@vmwp.com Meredith Dang (H-GAC) (713) 993-2443 meredith.dang@h-gac.com

Need more info? Visit: http://www.h-gac.com/livablecenters

