2045 Active Transportation Plan

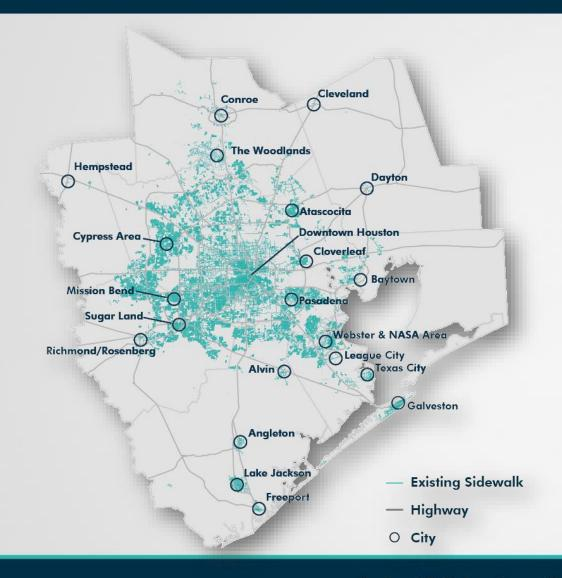


Plan Contents

- Existing Conditions
- Pedestrian & Bicycle Focus Areas
- A Vision for 2045
- Strategies & Measures




Sidewalk Network



19,300 miles existing

43,900 miles needed





Bikeway Network

Cleveland Conroe The Woodlands Hempstead Kingwood Dayton Downtown Houston **Cypress** Area Cloverleaf OBaytown OPasadena Sugar Land **OWebster & NASA Area** Richmond/Rosenberg OLeague City Alvin () Texas City Galveston Angleton Lake Jackson Freeport

 Bike Lane Dedicated lane marked off with painted lines for use by bicyclists

Shared-Use Path/Trail Dedicated trail completely separated from auto traffic and used by both pedestrians and bicyclists

Signed Shared Roadway Route with signs indicating cars and bicyclists share the travel lanes

Signed Shoulder Route Route with signs indicating that bicyclists are permitted to use the shoulder as a travel lane

Source: H-GAC & local partners

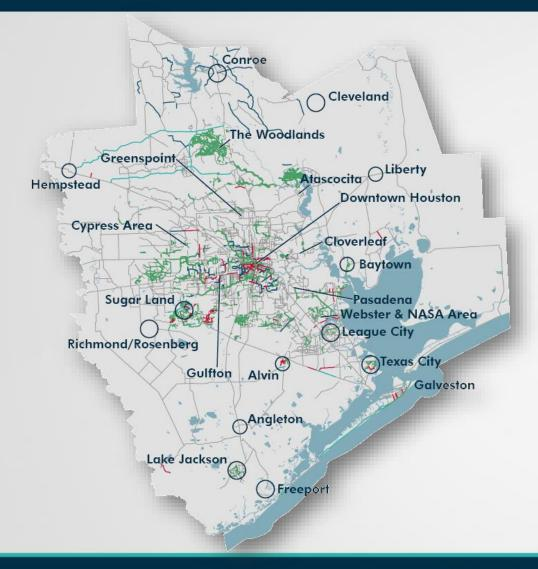
1,478 miles existing

 3,803 miles proposed



PLANNING

Bikeway Network



 Bike Lane Dedicated lane marked off with painted lines for use by bicyclists

Shared-Use Path/Trail Dedicated trail completely separated from auto traffic and used by both pedestrians and bicyclists

Signed Shared Roadway Route with signs indicating cars and bicyclists share the travel lanes

Signed Shoulder Route Route with signs indicating that bicyclists are permitted to use the shoulder as a travel lane

Source: H-GAC & local partners

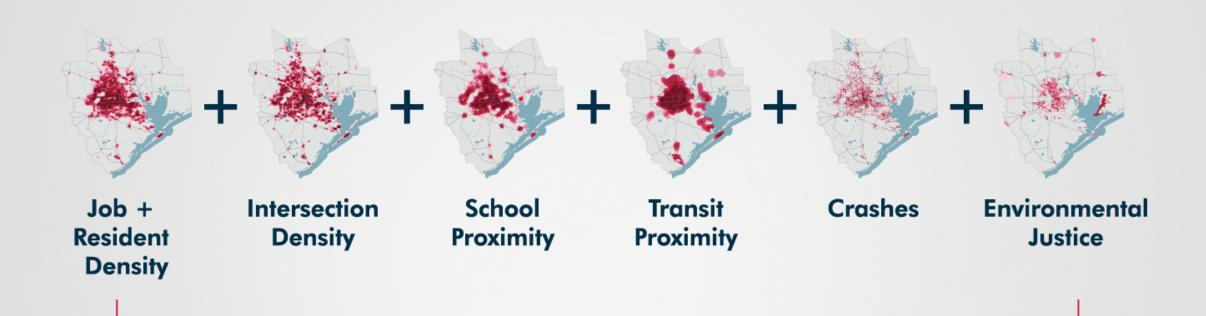
1,478 miles existing

 3,803 miles proposed



METROPOLITAN PLANNING

Focus Areas



Regional Pedestrian and Bicycle Focus Areas

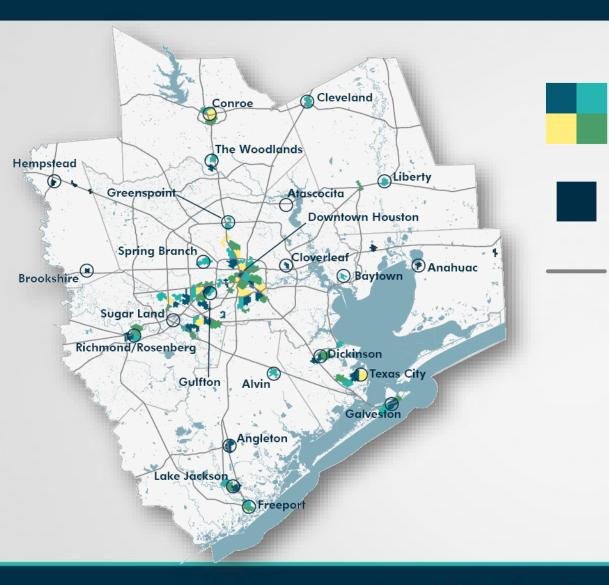


PLANNING

ORGANIZATION

Regional Collaboration • Transportation Planning • Multimodal Mobility

Pedestrian Focus Areas



Pedestrian Focus Area

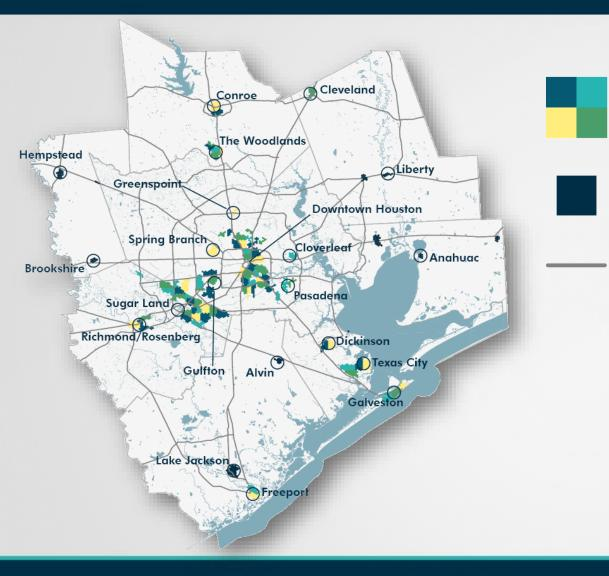
Additional Pedestrian Area

Highway



METROPOLITAN

Bicycle Focus Areas



Bicycle Focus Area

Additional Bicycle Area

Highway



METROPOLITAN PLANNING

A Vision for 2045

PEDESTRIANS AND BICYCLISTS OF ALL AGES AND ABILITIES CAN TRAVEL CONVENIENTLY AND COMFORTABLY IN ALL COMMUNITIES USING INTERCONNECTED, WELL-MAINTAINED NETWORKS OF WALKWAYS AND BIKEWAYS.



PLANNING

Recommendations

PRIORITIZE SAFETY

Improve safety for people walking, biking, and rolling.

ENSURE EQUITY

Ensure that all people – regardless of age, ability, or location within the region – have access to walkways and bikeways that are safe, convenient and comfortable.

CONNECT

Build interconnected networks of walkways and bikeways in Focus Areas.



Recommendations, cont'd.

MAINTAIN & MONITOR

Maintain and improve the existing network of walkways and bikeways in the region and coordinate regional data collection for active transportation infrastructure.

ENCOURAGE

Encourage and incentivize the use of walkways and bikeways to mitigate congestion, improve air quality, and increase physical activity.



PLANNING