




#### Rick Masters, CPESC, CPSWQ, MTA Senior Environmental Scientist

LJA Engineering, Inc. AN EMPLOYEE-OWNED 3120 Fannin Street Beaumont, TX 77701 Office: (409) 554-8985 Cell: (409) 893-1493 Fax: (409) 833-0317 Email: <u>rmasters@ljaengineering.com</u>









TPDES PERMIT NO. <u>WQ0004524000</u> [For TCEQ office use only – EPA I.D. No. <u>TXS001701</u>]

TEXAS COMMISSION ON ENVIRONMENTAL QUALITY P. O. Box 13087 Austin, Texas 78711-3087

This is a renewal of TPDES Permit No. WQ0004524000 issued on February 23, 2006.

PERMIT TO DISCHARGE UNDER THE TEXAS POLLUTANT DISCHARGE ELIMINATION SYSTEM under provisions of Section 402 of the Clean Water Act and Chapter 26 of the Texas Water Code

#### PART I: AUTHORIZATION

City of Pasadena P.O. Box 672 Pasadena, Texas 77501

is authorized to discharge from to discharge from the City of Pasadena Municipal Separate Storm Sewer System (MS4) (SIC 911)

including all areas, except for any agricultural lands, located within the corporate boundary of the City of Pasadena served by, or otherwise contributing to discharges to the MS4 owned or operated by the permittee, located in Harris County, Texas, 77501, 77502, 77503, 77504, 77505, and 77506

via the MS4 to various ditches and tributaries that eventually reach the Houston Ship Channel Tidal, Houston Ship Channel/Buffalo Bayou Tidal, Armand Bayou, and Upper Galveston Bay, in Segment Nos. 1006 and 1007 of the San Jacinto River Basin, Segment No. 1113 of the San Jacinto-Brazos Coastal River Basin, and Segment No. 2421 of the Bays and Estuaries

only according to conditions set forth in this permit, as well as the rules of the Texas Commission on Environmental Quality (TCEQ), the laws of the State of Texas, and other orders of the TCEQ. The issuance of this permit does not grant to the permittee the right to use private or public property for conveyance of storm water and certain non storm water discharges along the discharge route described in this permit. This includes, but is not limited to, property belonging to any individual, partnership, corporation or other entity. Neither does this permit authorize any invasion of personal rights nor any violation of federal, state, or local laws or regulations. It is the responsibility of the permittee to acquire property rights as may be necessary to use the discharge route.

This permit shall expire at midnight, five (5) years from the date of issuance.

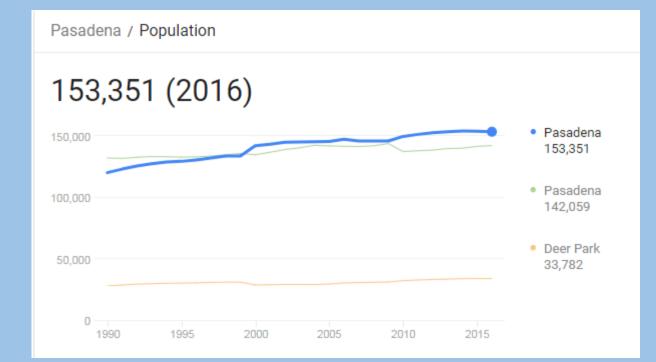
ISSUED DATE: October 18, 2011

#### **City of Pasadena**, Texas:

• Phase I MS4 Permittee



• Discharges Stormwater To Armand Bayou and the Houston Ship Channel – both waterways end up in Galveston Bay.





City of Pasadena

TPDES Permit No. WQ0004524000

#### B. SWMP Components

The SWMP must contain the following minimum control measures (MCMs) for:

- 1. MS4 Maintenance Activities:
  - a. *Structural Controls:* To the maximum extent practicable (MEP), the permittee shall operate and maintain the MS4, including any storm water structural controls in such a manner as to reduce erosion and the discharge of pollutants.
  - b. *Floatables:* The permittee shall implement a program to reduce the discharge of floatables (for example, litter and other human generated solid refuse) into the MS4. This program element must include source controls at a minimum, and structural controls and other appropriate controls where necessary.
  - c. Roadways: The permittee shall operate and maintain public streets, roads, and highways in a manner that minimizes the discharge of pollutants, including those pollutants related to deicing or sanding activities.



#### **B.** Floatables Monitoring

The permittee shall maintain two monitoring locations for removal of floatable material in discharges to or from the MS4. Floatable material shall be collected at the frequency necessary for maintenance of the removal devices, but not less than twice per year. The amount of material collected shall be estimated by weight, volume, or by other practical means. Results must be included in the Annual Report required in this permit.



#### **5.0 Floatables Monitoring**

The City maintain 5 dedicated floatables monitoring locations as per the requirements set out in Part IV of the MS4 permit in order to estimate the discharge of floatable materials from the MS4. Floatable Capture Gates are utilized to collect floatables at the monitoring locations. The floatable monitoring locations are cleaned at least 2 times per year and as needed according to the schedule outlined in the MS4 permit.

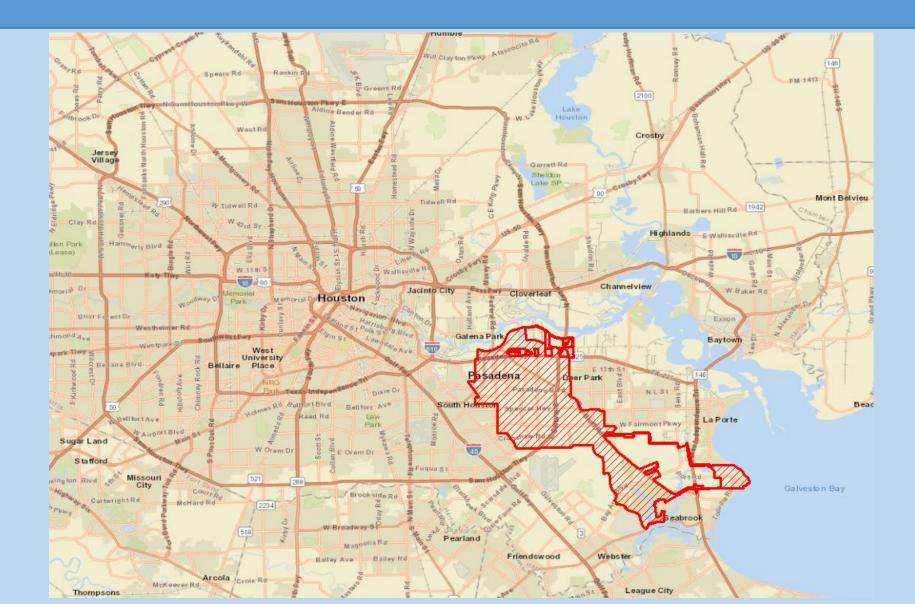
#### Measureable Goals:

Goal	Status	Permit Year
Collect floatable materials as required by the permit at 2	Goal Met	
monitoring locations 2 times per year.		1-2

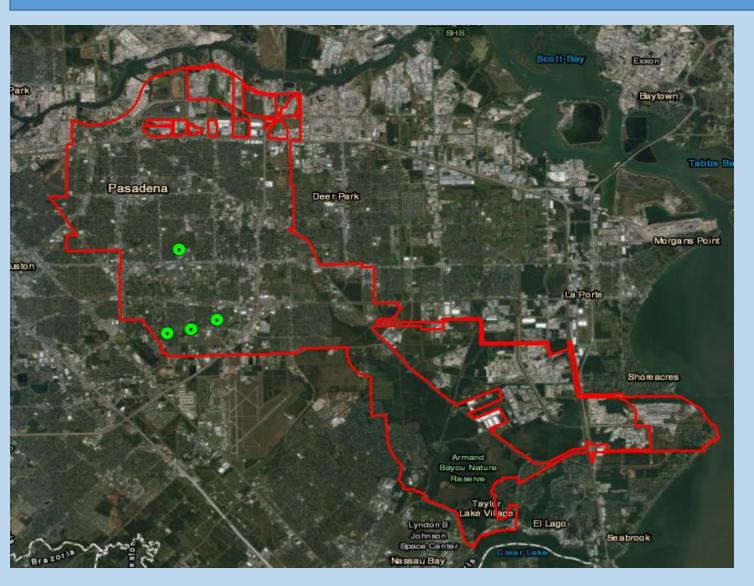
#### Annual Report Data Tracking Metrics:

Metric	Report Data	City Department
Number of Maintenance Events at	9	Storm Water Team
Floatable Monitoring Locations		
Estimated Volume of Floatable	19.5 Cubic Yards	Storm Water Team
Materials Collected		



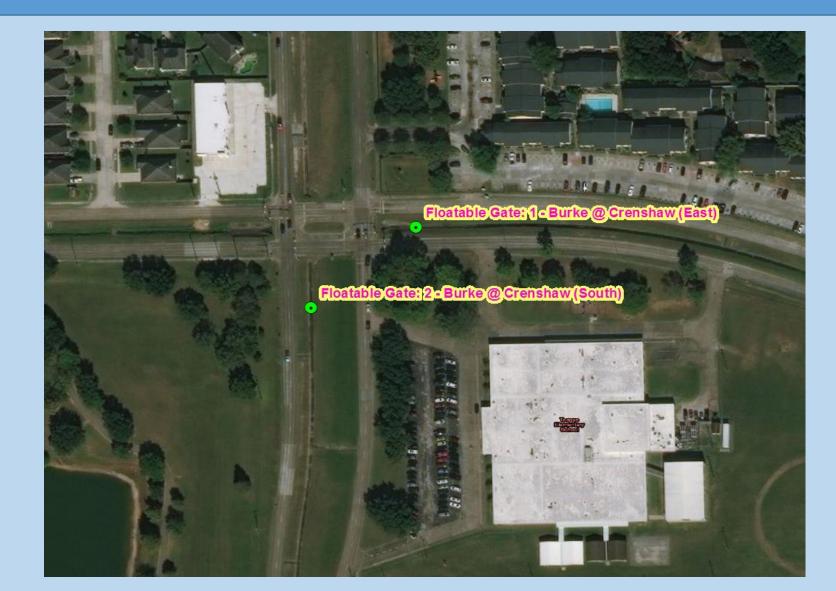







- 5 Floatable Monitoring Locations
  - #1 & #2 Capture Gates at Burke @ Crenshaw
- #3 Stadium
- #4 Preston @ Yellowstone
- #5 Strawberry @ Crenshaw

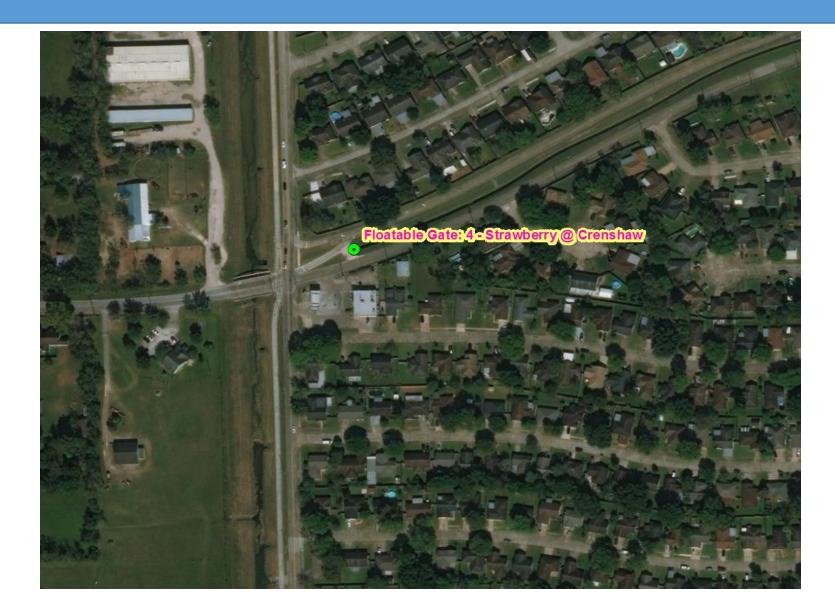




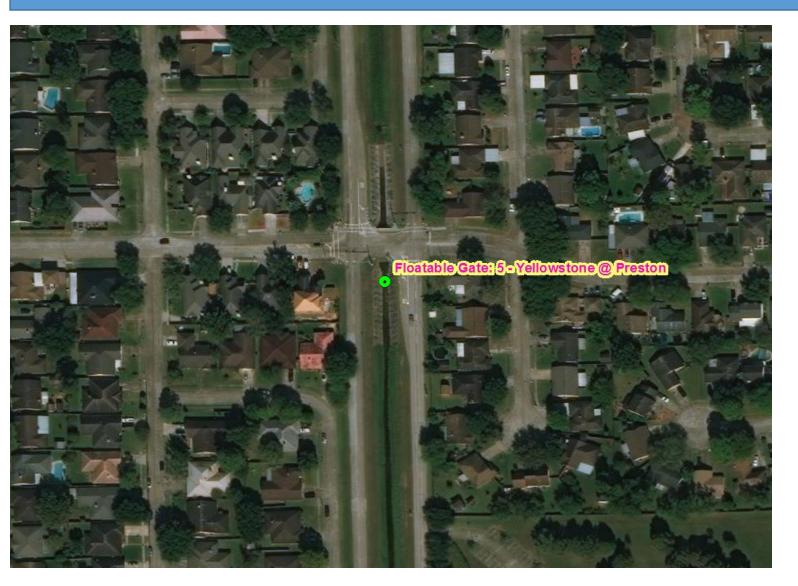
















The systems...

Gate-or© Floatable Capture Gates

Built, Designed and Provided by


WaterWay CleanUp Services Perry Panousis waterwaycleanup@gmail.com

PH# 832.588.8097









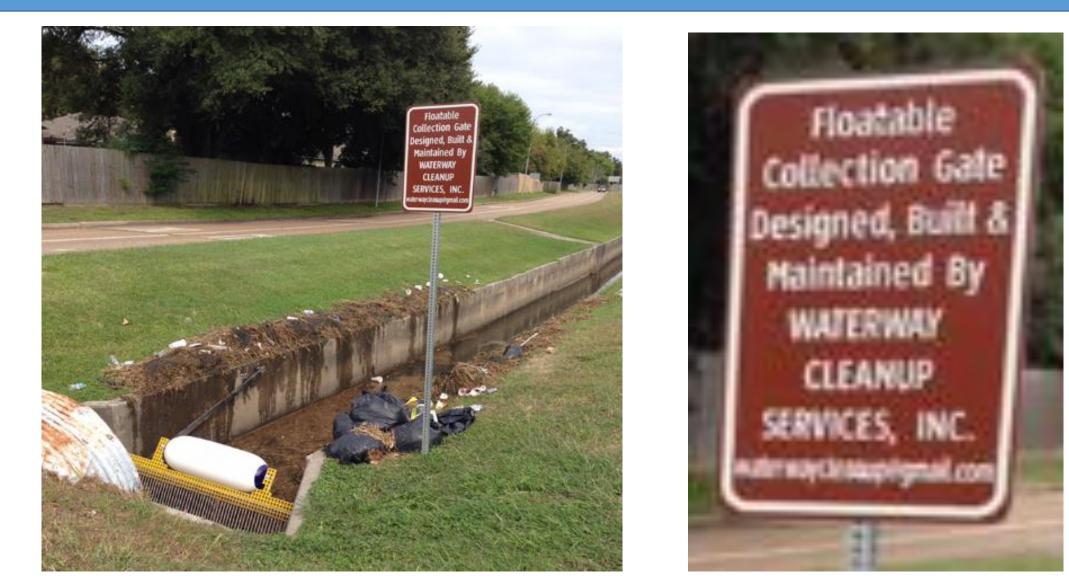














# Got Floatables?

#### Rick Masters, CPESC, CPSWQ, MTA

Senior Environmental Scientist

