Clean Rivers Program

BASIN STEERING COMMITTEE MEETING



Water Quality Updates April 1, 2015

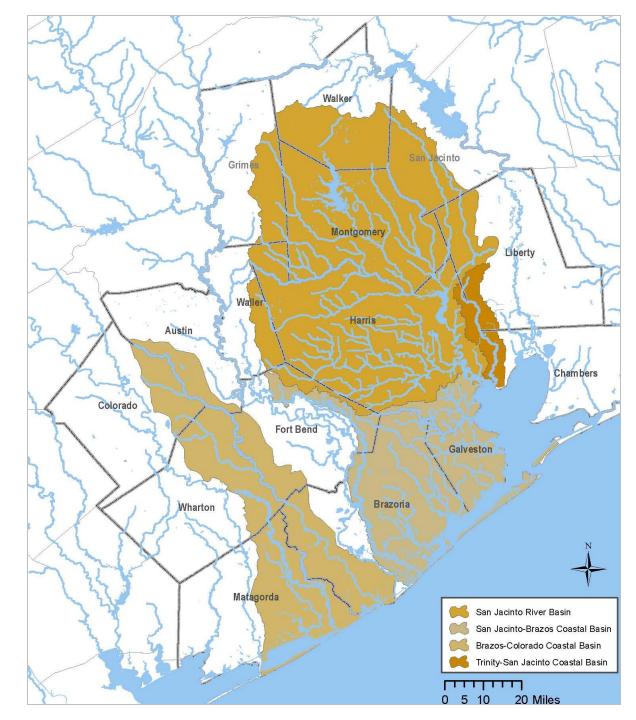
H-GAC's Clean Rivers Program

CRP ASSESSMENT AREA

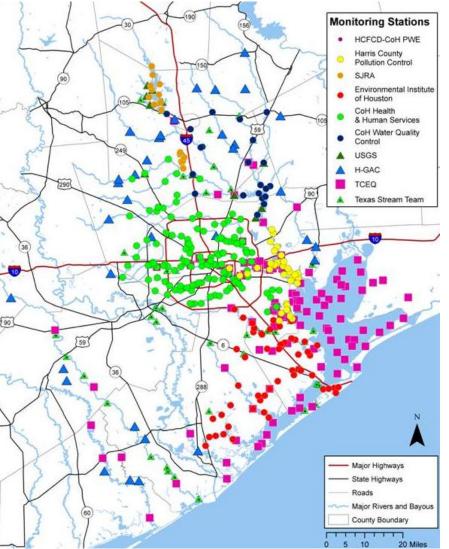
15 counties

16,000 miles of streams & shoreline

Population 5+ million



Regional Coordinated Monitoring

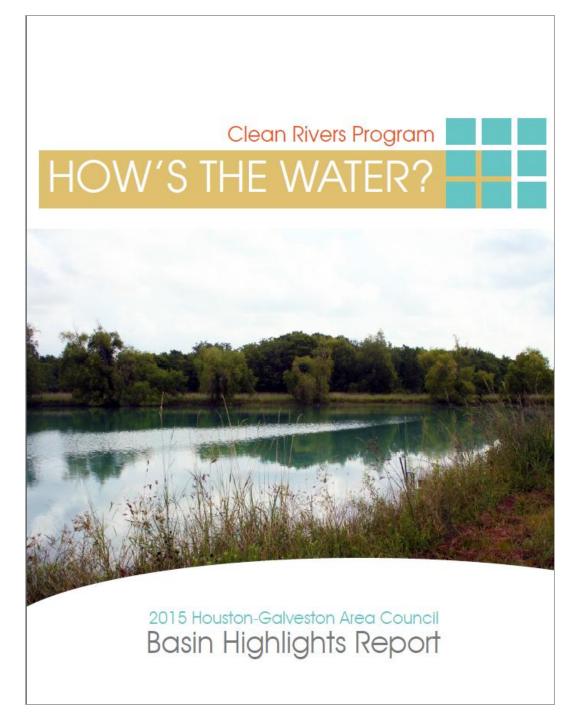


PROFESSIONAL MONITORING

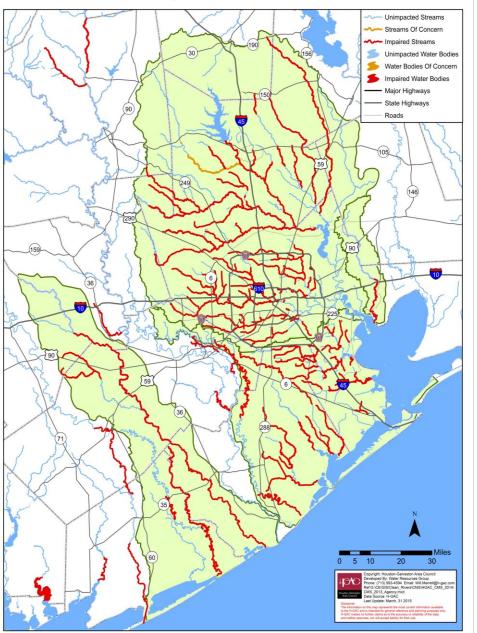
- Six local partners
 - + TCEQ
 - + USGS
- Over 370 sites
- Monitored at least quarterly
- Data quality-assured

Stream Team Monitoring

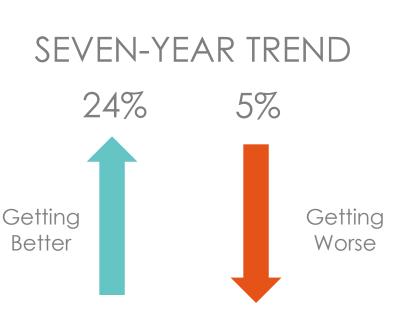
- 97 Volunteers
- 96 Sites



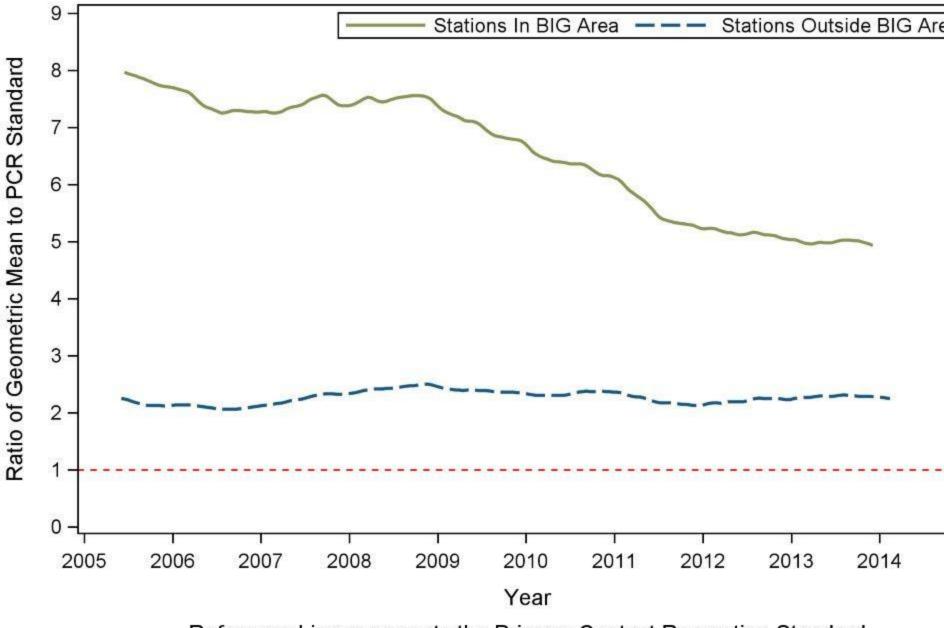
Bacteria Impairments and Concerns



STANDARDS CRITERIA BACTERIA 47% *stream miles impaired

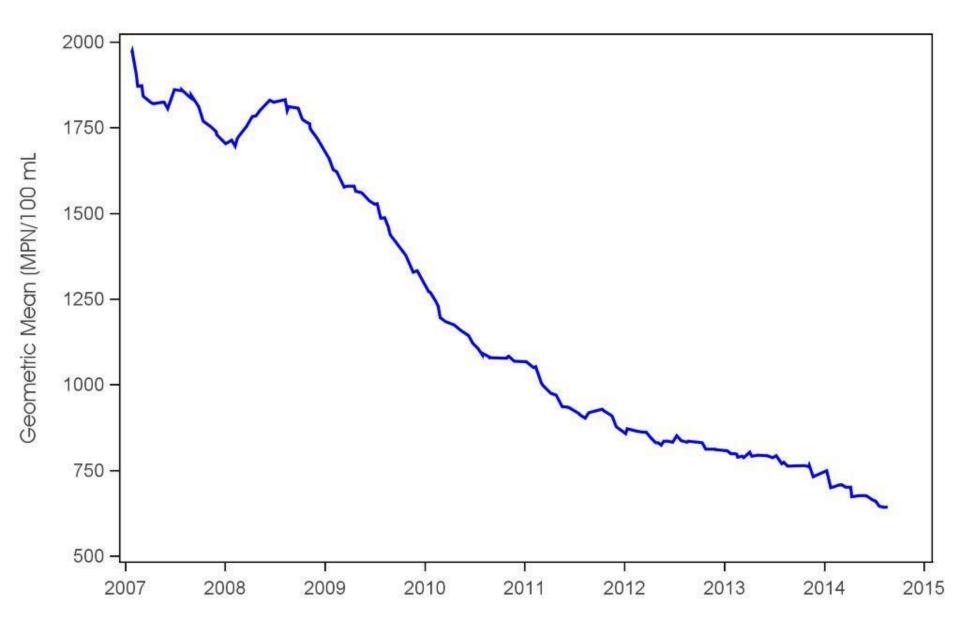


Moving Seven-Year Geometric Mean- Within and Outside BIG Area Expressed as Multiple of Primary Contact Recreation Standard

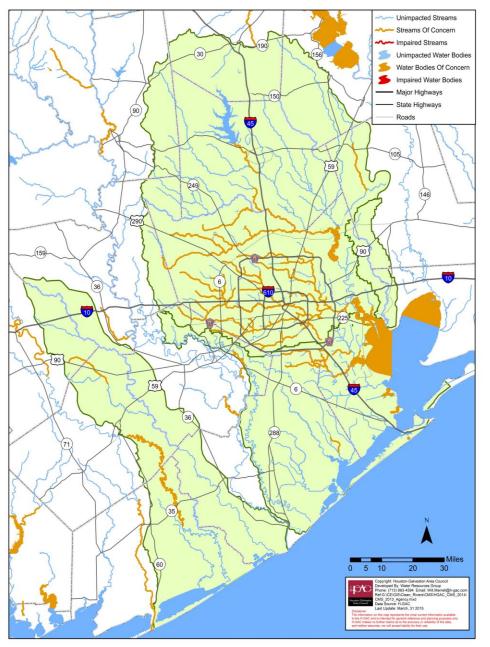


Reference Line represents the Primary Contact Recreation Standard

Moving Seven-Year E.Coli Geometric Means All Ambient Monitoring Data from White Oak Bayou Watershed



Nutrient Concerns

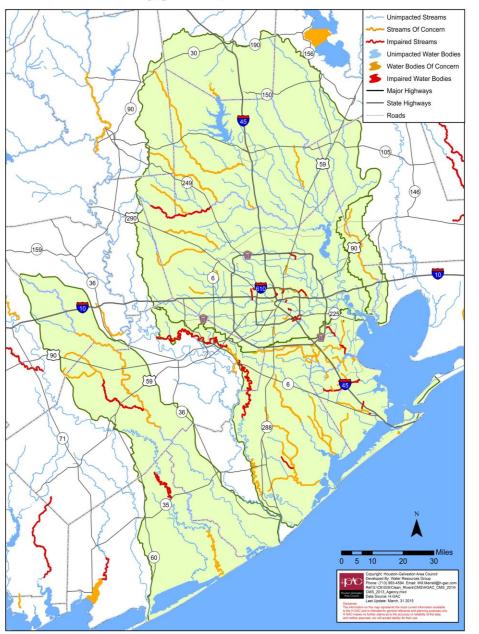


SCREENING CRITERIA

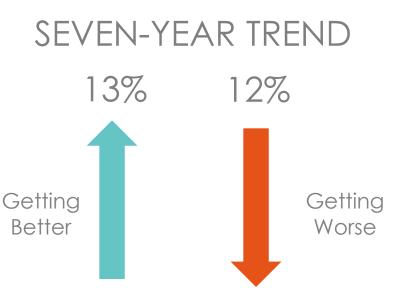


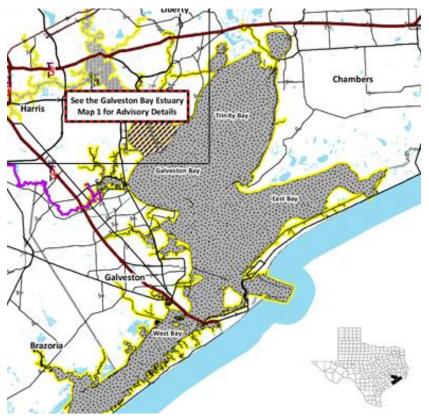


Dissolved Oxygen Impairments and Concerns



standards criteria DISSOLVED OXYGEN 27% stream miles impaired





Species Affected



All Species of Fish and Blue Crab



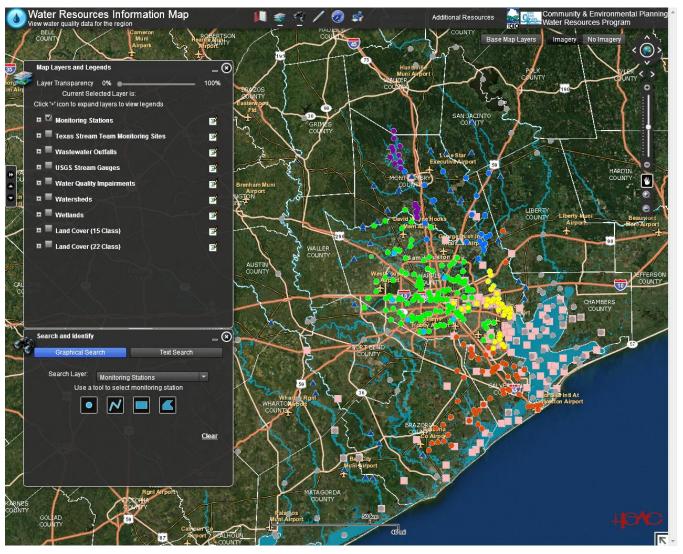
All Catfish Species, Spotted Seatrout, and Blue Crab

All Catfish Species

SCREENING CRITERIA PCBs & DIOXIN



Water Resources Information Map



WRIM

View monitoring stations and stream assessments

View watersheds

View land cover

Search for specific watersheds, monitoring stations, and water bodies

www.h-gac.com/go/wrim

Public Outreach & Education

Boy Scout Fair

Houston Dog Show

Presence at Environmental Events

Presentations at Numerous Meetings

Texas Stream Team

Trash Bash

WRIM & I-Phone App



Questions?

