### Onsite Sewage Facility (OSSF) Mapping Project Update

#### Will Merrell







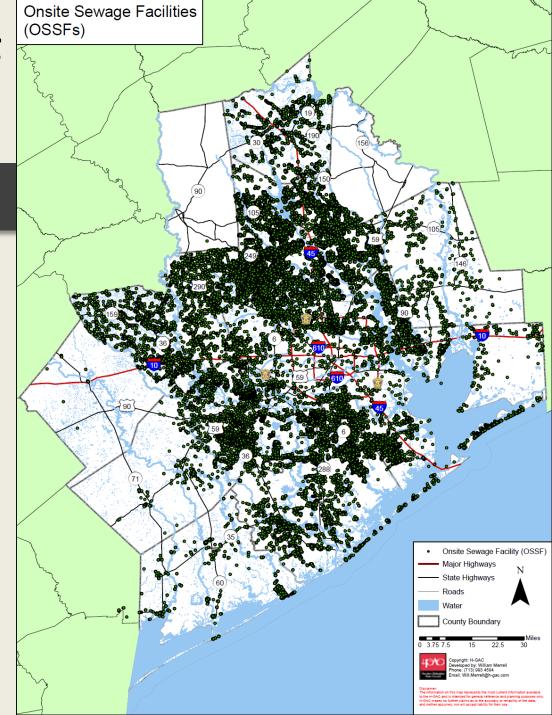
# Critical Need

- Identified as Sources of Bacteria/Pathogens and Nutrients
- Estimated 2 Million OSSFs in Texas
- H-GAC Region Estimation: 300,000+ or 15% of all OSSFs
- Permitting Process 1989



# Permitted OSSF Locations

- 107,986
  Records
  Collected
- 73,870
  Records
  Identified
- 34,116
  Records
  Remaining



#### Limitations of Address Matching: Street Address Points and Parcel ID Centroids



### Limitations of Address Matching



### Limitations of Address Matching



# Implementing GPS



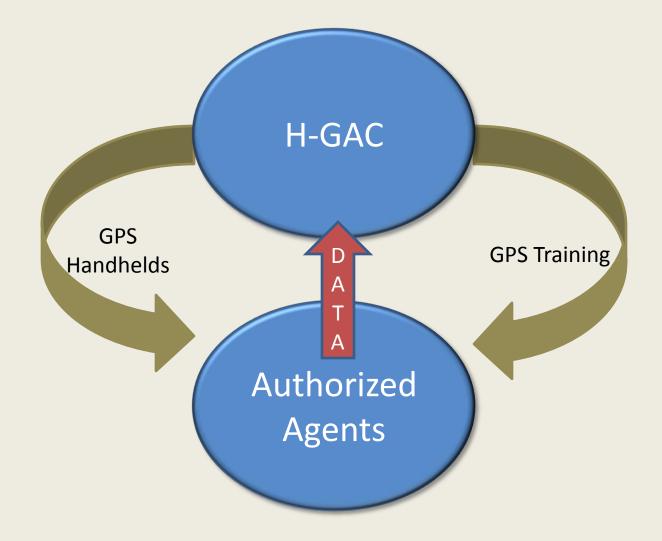
- Precision and Accuracy
- Eliminating "Lost" Records
- Using TCEQ OPP 8.12
  Standards
  - Receiver Procurement
  - Training





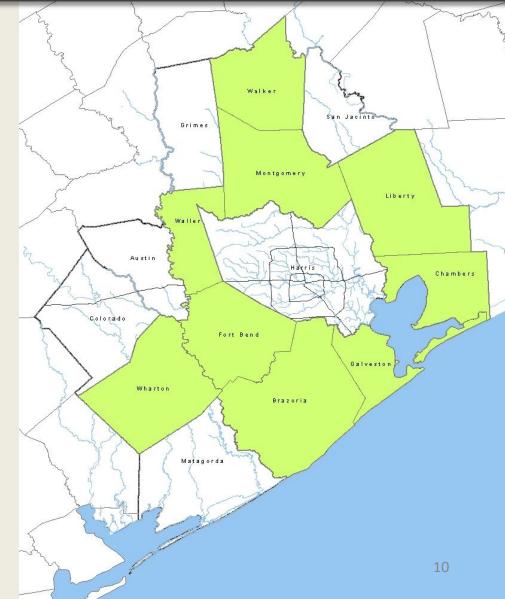
- Garmin eTrex Vista H
- High-Sensitivity GPS
  Unit
- 24 MB Internal Storage
- USB for Electronic
  Storage








Brazoria, Chambers, Fort Bend, Galveston, Liberty, Montgomery, Walker, Waller, and Wharton currently participating

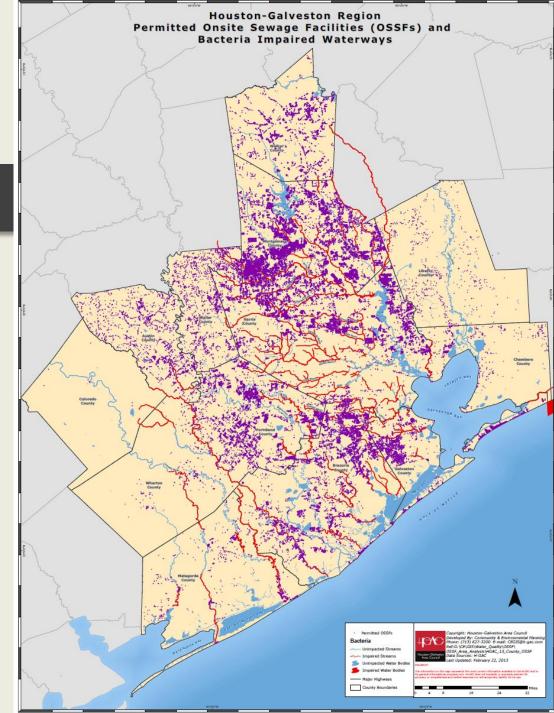




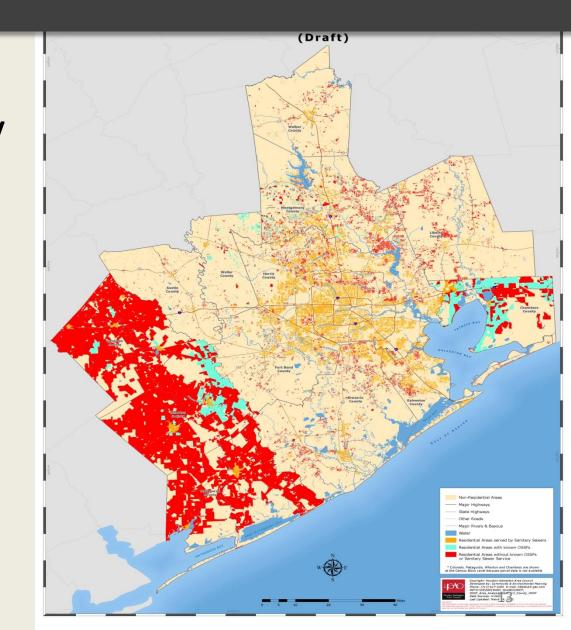


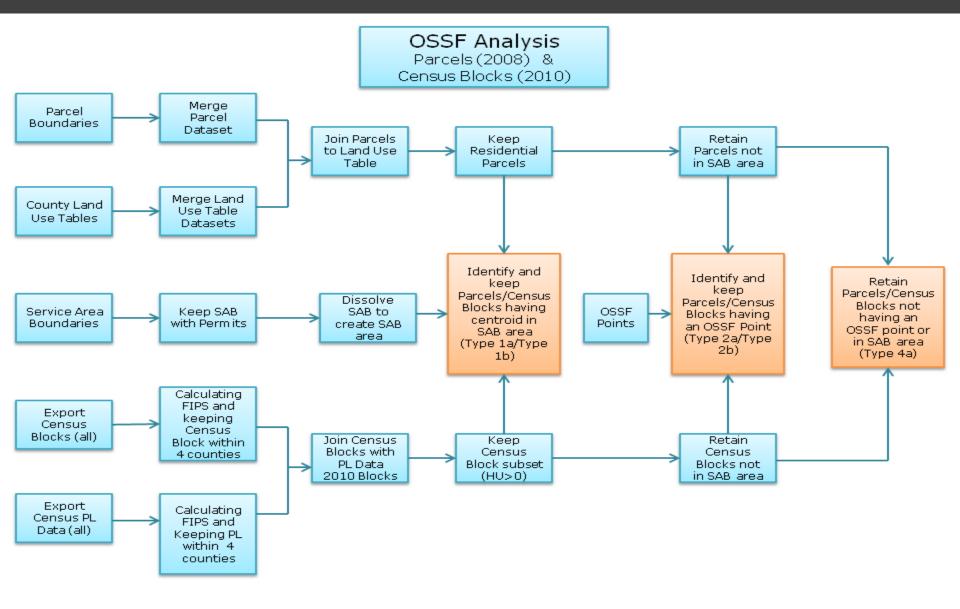
# H-GAC OSSF Database Update

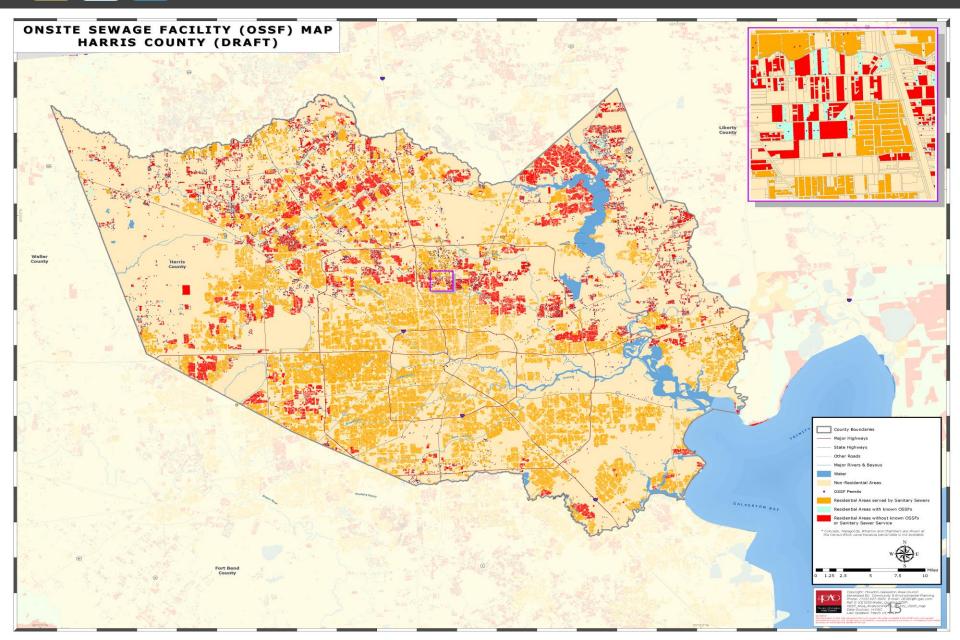
- 73,870
  Permit
  Locations
  Originally
  Identified
- 7,994 Added in October
- 81,864 Total in Permits Database



Analysis to Identify Potential Unpermitted, Grandfathered, and/or Undocumented Residential Septic Systems











#### **OSSF Web Application**

## Ongoing and Future Endeavors



- Expanding Permit Geodatabase
- Collecting Complaint and Failure OSSF Data
- Expanding Unpermitted, Grandfathered, or Undocumented OSSF
   Analysis for Commercial and Industrial Parcels
- OSSF CEU Course for Real Estate Inspection Professionals

#### **Questions?**

#### Will Merrell

Environmental Planner Houston-Galveston Area Council Phone: (713) 993-4594 will.merrell@h-gac.com





